

Appendix U - Part 1

Contamination Overview Study Report

Accessible formats and communication supports are available upon request:

York Region Transportation, Public Works

Phone: 1-877-464-9675 ext. 75000

TTY: 1-866-512-6228

Email: Transportation@york.ca



Contamination Overview Study Warden Avenue and Kennedy Road between Major Mackenzie Drive East and Elgin Mills Road East

The Regional Municipality of York Markham, Ontario



Contamination Overview Study Warden Avenue and Kennedy Road between Major Mackenzie Drive East and Elgin Mills Road East

The Regional Municipality of York Markham, Ontario

R.J. Burnside & Associates Limited 292 Speedvale Avenue West Unit 20 Guelph ON N1H 1C4 CANADA

January 2023 300052314.0000

Distribution List

No. of Hard Copies	PDF	Email	Organization Name
-	Yes	Yes	The Regional Municipality of York

Record of Revisions

Revision	Date	Description
0	May 26, 2022	Draft Submission to The Regional Municipality of York
1	January 4, 2023	Final Submission to The Regional Municipality of York

R.J. Burnside & Associates Limited

Report Prepared By:

Kathleen Langstaff, B.Sc., P.Geo., QP_{ESA}

Geoscientist

Khangsteff

KL:ao

Report Reviewed By:

Jennifer Vandermeer, P.Eng.

Jernifer Vandermeer

Project Manager

JV:ao

Executive Summary

The Regional Municipality of York (herein referred to as 'York Region' or 'Region') is undertaking a Schedule C Municipal Class Environmental Assessment (MCEA) Study for improvements to Warden Avenue and Kennedy Road, between Major Mackenzie Drive East and Elgin Mills Road East in the City of Markham. R.J. Burnside & Associates Limited (herein referred to as 'Burnside') is facilitating the MCEA Study on behalf of the Region.

The MCEA Study will provide a preliminary assessment of key transportation related issues, including a review of relevant background reports/studies and existing traffic data, in order to identify infrastructure and active transportation improvements, and to mitigate any environmental impacts.

As part of the MCEA Study, Burnside has conducted a Contamination Overview Study (COS) of properties within the Warden Avenue corridor (Warden Avenue Study Area) and properties within the Kennedy Road corridor (Kennedy Road Study Area).

The Warden Avenue Study Area corridor extends from Major Mackenzie Drive East to Elgin Mills Road East. The Study Area includes a segment that extends approximately 65 m south of Major Mackenzie Drive East to include a large culvert that carries Berczy Creek under Warden Avenue. For the COS, 30 properties (Sites) within the Warden Avenue Study Area were evaluated.

The Kennedy Road Study Area corridor extends from Major Mackenzie Drive East to Elgin Mills Road East. The Study Area includes a segment that extends approximately 120 m north of Elgin Mills Road East to include the bridge over Bruce Creek. For the COS, 38 properties (Sites) within the Kennedy Road Study Area were evaluated.

The COS provides a preliminary screening to identify property characteristics that relate to potential contamination. The objective is to provide an understanding of the potential environmental liabilities and risks associated with each property (Site) within each separate study area.

The scope of work for the COS is unique in that it combines the approach of a Ministry of Transportation (MTO) contaminant overview study with components of the reporting structure for a Phase One Environmental Site Assessment in Ontario Regulation 153/04, Schedule D.

In addition, unlike most standard environmental assessment approaches, the scope includes a qualitative and quantitative risk scoring and ranking process adaptation outlined in the Canadian Council of Ministers of the Environment (CCME) publication, National Classification System for Contaminated Sites (NCSCS), Guidance Document.

The COS process for this study used an iterative approach to screen and evaluate the Sites. For the purposes of this report, a 'Site' is considered to be an individual property. Each Site was evaluated using a risk matrix based on Site characteristics and potential risk factors. The Sites were categorized into four levels of potential risk of environmental concern based on the Contamination Risk Score (CRS) results.

The four categories of environmental concern and related CRS range were as follows:

- High Environmental Concern CRS greater than 70;
- Medium Environmental Concern CRS from 46 to 70;
- Low Environmental Concern CRS from 35 to 45; and
- No Environmental Concerns Identified CRS less than 35.

Based on the CRS results, the Sites were sorted into the applicable categories. The table below lists the number of Sites in each study area that were identified in each category.

Potential Risk of Environmental Concern	Warden Study Area	Kennedy Study Area
High Environmental Concern (CRS greater than 70)	1	2
Medium Environmental Concern (CRS 46 to 70)	3	8
Low Environmental Concern (CRS 35 to 45)	10	11
No Environmental Concerns Identified (CRS less than 35)	16	17
	30	38

Although the COS process has evaluated each Site based on site-specific factors, the potential risk of environmental concern estimated for each Site does not represent the findings and conclusions of conducting a full Phase One ESA in full compliance with the requirements of O. Reg. 153/04.

For Sites identified in the category representing a low level of environmental concern, Phase One ESAs are recommended, for environmental due diligence.

For Sites identified in the category representing a medium level of environmental concern, these are generally Sites associated with a commercial business or commercial activity. For these Sites, Phase One ESAs and Phase Two ESAs are recommended.

For Sites identified in the category representing a high level of environmental concern, these are generally Sites where a contaminant source has been identified at the Site. For these Sites, it is recommended that Phase One ESAs are conducted to identify details and specific locations of contaminant sources. In addition, Phase Two ESAs are recommended that include delineation sampling around and beneath locations where potential sources of contamination were identified by the Phase One ESA.

Table of Contents

1.0	Intro			
	1.1	•		
			Avenue Study Area	
		-	Road Study Area	
2.0			tion Overview Study	
	2.1			
	2.2	•	ns, Protocols and Standards	
	2.3			
		•	Evaluation	
			nation Risk Scoring	
3.0				
	3.1			
		-	gistry	
			bers	
	0.0		l Maps	
	3.2		Source Information	
		•	Searchtabase Search	
			eduction Mapping otographs	
			phy, Hydrology, Geology	
			odies and Areas of Natural Significance	
			ry Agency Records	
4.0	Cito	_	, y , tgoney i tooordo	
4.0	4.1		ructures	
	4.2	~	ge and Tanks	
	4.3	•	ance	
	4.4		lse	
5.0		•	on of Information	
5.0	5.1		t Uses	
	5.2		aminating Activities	
	5.3	•	al Environmental Concern	
	5.4		Model	
	5.5	•	Evaluation	
6.0	Con	clusions		25
7.0				
8.0			Assessors	
9.0	•		of Report	
10.0			or report	

Chart

Chart 1: Contamination Overview Study Flow Chart

Tables

Table 1:	Property Information for Warden Avenue Study Area	2
Table 2:	Property Information for Kennedy Road Study Area	3
Table 3:	Potential Impact Characterization	12
Table 4:	ERIS Records Identified in Warden Study Area	15
Table 5:	ERIS Records Identified in Kennedy Study Area	16
Table 6:	Contamination Risk Score Categories for Warden Avenue Study Area	21
Table 7:	Contamination Risk Score Table for Sites in the Warden Study Area	22
Table 8:	Contamination Risk Score Categories for Kennedy Road Study Area	23
Table 9:	Contamination Risk Score Table for Sites in the Kennedy Study Area	24
Table 10	: Potential Risk of Environmental Concern Categories	25

Figures

- 1 Warden Avenue Study Area
- 2 Kennedy Road Study Area
- 3 Surficial Geology
- 4 Topography and Subwatersheds
- 5 MECP Water Well Records (Warden Avenue)
- 6 MECP Water Well Records (Kennedy Road)
- 7 Warden Avenue Contamination Risk Scoring
- 8 Kennedy Road Contamination Risk Scoring

Appendices

Figures

Appendix A Property Information Tables

Appendix B Land Registry Documents

Appendix C Historical Maps and Documents

Appendix D City Directory and Business Information

Appendix E ERIS Reports, Waste Generators, and Well Records

Appendix F Toxics Reduction Facilities Search

Appendix G Borehole Logs

Appendix H Watershed, Surface Water and Wetland Maps

Appendix I Correspondence

Appendix J Photographs

Appendix K Potentially Contaminating Activities

Disclaimer

Other than by the addressee, copying or distribution of this document, in whole or in part, is not permitted without the express written consent of R.J. Burnside & Associates Limited.

Glossary of Terms and Acronyms

AFP: Alternative Financing and Procurement

ANSI: Area of Natural and Scientific Interest

APEC: Area of Potential Environmental Concern

BMP: Best Management Practice

Burnside: R.J. Burnside & Associates Limited

CAR: Cash Allowance Release

CCME: Canadian Council of Ministers of the Environment

COS: Contaminant Overview Study

CRS: Contamination Risk Score

CSM: Conceptual Site Model

Ecolog ERIS: Ecolog Environmental Risk Information Services

ESA: Environmental Site Assessment

EPR: Environmental Project Report

FTA: Federal Transit Administration

IO: Infrastructure Ontario

MNRF: Ministry of Natural Resources and Forestry

MOECC: Ministry of the Environment and Climate Change

MOWTs: Maintenance-of-Way Tracks

MTO: Ministry of Transportation

NCSCS: National Classification System for Contaminated Sites

NATES: National Analysis of Trends in Emergencies System

NEES: National Environmental Emergencies System

OGS: Ontario Geological Survey

O. Reg.: Ontario Regulation

PCA: Potentially Contaminating Activity

PCB: Polychlorinated Biphenyl

PIN: Property Identification Number

ROW: Right-of-Way

RSC: Record of Site Condition

SA: Sensitive Area

SR: Sensitive Receptor

TPAP: Transit Project Assessment Process

TSSA: Technical Safety and Standards Authority

1.0 Introduction

The Regional Municipality of York (herein referred to as 'York Region' or 'Region') is undertaking a Schedule C Municipal Class Environmental Assessment (MCEA) Study for improvements to Warden Avenue and Kennedy Road, between Major Mackenzie Drive East and Elgin Mills Road East in the City of Markham. R.J. Burnside & Associates Limited (herein referred to as 'Burnside') is facilitating the MCEA Study on behalf of the Region.

The MCEA Study will provide a preliminary assessment of key transportation related issues, including a review of relevant background reports/studies and existing traffic data, in order to identify infrastructure and active transportation improvements, and to mitigate any environmental impacts.

As part of the MCEA Study, Burnside has conducted a Contamination Overview Study (COS) of properties within the Warden Avenue corridor (Warden Avenue Study Area) and properties within the Kennedy Road corridor (Kennedy Road Study Area).

1.1 Study Areas

1.1.1 Warden Avenue Study Area

The Warden Avenue Study Area corridor extends from Major Mackenzie Drive East to Elgin Mills Road East. The Study Area includes a segment that extends approximately 65 m south of Major Mackenzie Drive East to include a large culvert that carries Berczy Creek under Warden Avenue.

Properties within the Warden Avenue corridor are mainly undeveloped agricultural lands with farm buildings, as well as rural residential dwellings. The Angus Glen Golf Course (commercial use) lands extend from Kennedy Road over to Warden Avenue; however, these lands are planned for development. Lands adjacent to the west are undeveloped agricultural lands planned for residential development. The Study Area falls within the North Markham Future Urban Area (FUA) and is expected to experience significant growth and development in the coming years. The south section of the Study Area around Warden Avenue is within the Urban River Valley and Protected Countryside designations of the Greenbelt Plan.

The Warden Avenue Study Area is outlined on Figure 1.

Table 1 lists property information for Sites within the Warden Avenue Study Area.

Table 1: Property Information for Warden Avenue Study Area

PIN	Roll Number	Site Address
030570004	193602014480500	3803 MAJOR MACKENZIE DRIVE EAST
030570108	193602014454600	1 CACHET PARKWAY
030570043	193602014456600	4 CACHET PARKWAY
030530117	193602016014410	3 HERITAGE HILL DRIVE
030530118	193602016014420	7 HERITAGE HILL DRIVE
030530119	193602016014430	11 HERITAGE HILL DRIVE
030530120	193602016014440	15 HERITAGE HILL DRIVE
030530123	193602016014440	27 HERITAGE HILL DRIVE
030500073	193602013865800	9964 WARDEN AVENUE
030570057	193602014453000	9977 WARDEN AVENUE
030500074	193602013865600	9988 WARDEN AVENUE
030530112	193602016014200	10050 WARDEN AVENUE
030530113	193602016014300	10084 WARDEN AVENUE
030530173	193602016014500	10148 WARDEN AVENUE
	193602016016007	10162 WARDEN AVENUE
030530171	193602016015200	10206 WARDEN AVENUE
	193602016024001	10231 WARDEN AVENUE
	193602016024001	10233 WARDEN AVENUE
030531515	193602016016007	10348 WARDEN AVENUE
030530167	193602016017000	10506 WARDEN AVENUE
	193602016017000	10508 WARDEN AVENUE
	193602016020000	10565 WARDEN AVENUE
030530183	193602016018000	10620 WARDEN AVENUE
030531521	193602016041500	10620 WARDEN AVENUE
030530161	193602016043500	10726 WARDEN AVENUE
030550008	193602016049000	3450 ELGIN MILLS ROAD EAST
030530160	193602016043000	3693 ELGIN MILLS ROAD EAST
030530160	193602016043000	3695 ELGIN MILLS ROAD EAST
	193602016044030	3975 ELGIN MILLS ROAD EAST
030560052	193602016050500	4044 ELGIN MILLS ROAD EAST

Tables with additional property information are provided in Appendix A.

1.1.2 Kennedy Road Study Area

The Kennedy Road Study Area corridor extends from Major Mackenzie Drive East to Elgin Mills Road East. The Study Area includes a segment that extends approximately 120 m north of Elgin Mills Road East to include the bridge over Bruce Creek.

Properties within the Kennedy Road corridor are mainly undeveloped agricultural lands with farm buildings, as well as rural residential dwellings. The Angus Glen Golf Course (commercial use) is on the west side of Kennedy Road. The golf club appears to also use land on the east side of Kennedy Road. These lands are planned for development. The Study Area falls within the North Markham Future Urban Area (FUA) and is expected to experience significant growth and development in the coming years. The north section of the Study Area around Kennedy Road is within the Protected Countryside of the Greenbelt Plan.

The Kennedy Road Study Area is outlined on Figure 2.

Table 2 lists property information for Sites within the Kennedy Road Study Area.

Table 2: Property Information for Kennedy Road Study Area

PIN	Roll Number	Address
	193602014472700	4465 MAJOR MACKENZIE DRIVE EAST
	193602014472700	4467 MAJOR MACKENZIE DRIVE EAST
	193602016026000	4500 MAJOR MACKENZIE DRIVE EAST
030560145	193603023457500	4522 MAJOR MACKENZIE DRIVE EAST
030560146	193603023458500	4584 MAJOR MACKENZIE DRIVE EAST
030560147	193603023458600	4590 MAJOR MACKENZIE DRIVE EAST
	193603023459000	4638 MAJOR MACKENZIE DRIVE EAST
	193602014472700	9970 KENNEDY ROAD
030580865	193602014472700	9980 KENNEDY ROAD
	193602014472700	9990 KENNEDY ROAD
	193603023400300	9995 KENNEDY ROAD
	193602014472700	10000 KENNEDY ROAD
030560385	193602016025000	10060 KENNEDY ROAD
030560070	193602016026000	10080 KENNEDY ROAD
030560437	193602016024001	10080 KENNEDY ROAD
	193603023520000	10225 KENNEDY ROAD
	193603023520000	10227 KENNEDY ROAD
	193602016026000	10228 KENNEDY ROAD
	193603023535000	10379 KENNEDY ROAD
	193603023535000	10411 KENNEDY ROAD
030560416	193602016027500	10450 KENNEDY ROAD
030560415	193602016027000	10476 KENNEDY ROAD
030560418	193602016028500	10504 KENNEDY ROAD
030560452	193603023550000	10537 KENNEDY ROAD
	193603023550000	10539 KENNEDY ROAD
030560132	193603023559500	10715 KENNEDY ROAD

PIN	Roll Number	Address
030560131	193603023560000	10725 KENNEDY ROAD
	193603024060500	10809 KENNEDY ROAD
	193603024060700	10835 KENNEDY ROAD
	193602016050500	4044 ELGIN MILLS ROAD EAST
	193602016054000	4402 ELGIN MILLS ROAD EAST
030560183	193602016029000	4415 ELGIN MILLS ROAD EAST
030560059	193602016055000	4428 ELGIN MILLS ROAD EAST
030560060	193602016055500	4438 ELGIN MILLS ROAD EAST
030560061	193602016056000	4478 ELGIN MILLS ROAD EAST
030560109	193603024000200	4510 ELGIN MILLS ROAD EAST
030560442	193603023560500	4551 ELGIN MILLS ROAD EAST
030560111	193603024000600	4560 ELGIN MILLS ROAD EAST
030580864	193602014472702	south side Colty Drive (Block 62, Plan 65M3468)

Tables with additional property information are provided in Appendix A.

2.0 Scope of Contamination Overview Study

A Contamination Overview Study (COS) is a broad level assessment of actual and potential sources of site contamination within the road right-of-way and adjacent properties. The scope of work is based solely on the known current and former land uses and activities within the study area.

A COS does not constitute the scope of a Phase One Environmental Site Assessment (ESA) as defined by Ontario Regulation 153/04, as amended (O. Reg. 153/04), or as defined by Canadian Standards Association (CSA Standard Z768-01). However, a COS does provide recommendations for future Phase One ESAs or Phase Two ESAs for properties where the COS has identified potential contaminant sources and/or potential risks of contamination.

2.1 Evaluation

The COS provides a preliminary screening to identify property characteristics that relate to potential contamination. The objective is to provide an understanding of the potential environmental liabilities and risks associated with each property (Site) within each separate study area.

The scope of work for the COS is unique in that it combines the approach of a Ministry of Transportation (MTO) contaminant overview study with components of the reporting structure of a Phase One Environmental Site Assessment, O. Reg. 153/04, Schedule D.

In addition, unlike most standard environmental assessment approaches, the scope includes a qualitative and quantitative risk scoring and ranking process adaptation outlined in the Canadian Council of Ministers of the Environment (CCME) publication, National Classification System for Contaminated Sites (NCSCS), Guidance Document.

2.2 List of Regulations, Protocols and Standards

The list of Regulations, Protocols, or Standards that this specific study follows includes:

- Alternative Financing and Procurement (AFP) Geotechnical, Hydrogeology, Environmental Due Diligence Technical Requirements, Civil Infrastructure Projects, Final Draft, Infrastructure Ontario (IO), 2016;
- Environmental Guide for Contaminated Property Identification and Management, Version: October 2006, Ministry of Transportation (MTO), 2006;
- National Classification System for Contaminated Sites, Guidance Document,
 Canadian Council of Ministers of the Environment (CCME), 2008; and
- Ontario Regulation 153/04: Records of Site Condition Part XV.1 of the Environmental Protection Act, R.S.O 1990, c. E. 19; Part VII (and Schedule D) Phase One Environmental Site Assessments.

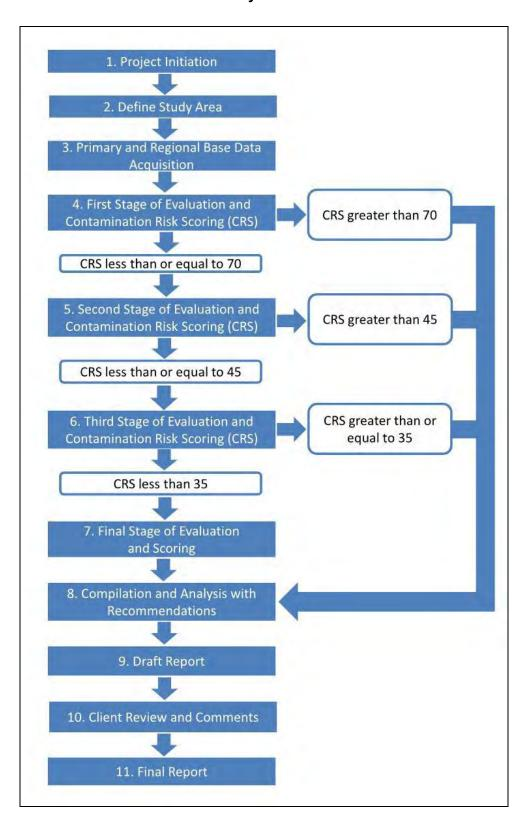
2.3 Methodology

The COS is a unique methodology to achieve the Scope of Work for a cost-effective alternative to conducting full Phase One ESA reports for each Site. An alternative approach was taken to screen the study area and develop a Contamination Risk Score (CRS) for each parcel.

The COS process for this study used an iterative approach to screen and evaluate the Sites. For the purposes of this report, a 'Site' is considered to be an individual property. A risk matrix, based on Site characteristics and potential risk factors, was used to develop a Contamination Risk Score (CRS) for each property.

Chart 1 is a flow chart which displays the general steps of the COS process to evaluate and score an individual Site.

Chart 1: Contamination Overview Study Flow Chart



The CRS output was used to determine the environmental risk level as follows:

- High Environmental Concern CRS greater than 70;
- Medium Environmental Concern CRS from 46 to 70;
- Low Environmental Concern CRS from 35 to 45; or
- No Environmental Concerns Identified CRS less than 35.

Conclusions and recommendations in determining the potential risk and level of environmental concern within each study area are based on the CRS scoring results.

2.3.1 Steps of Evaluation

As shown in Chart 1, the evaluation is based on a step-by-step iterative process where each Site is screened and scored until each is defined within one of the environmental risk categories noted above. As shown, once a Site has been determined to be High Environmental Concern, it is no longer scrutinized in detail as the risk level determined by the CRS cannot be lowered, and as such, any additional scrutiny is of limited value to the final outcome and recommendations. This same approach is taken with each successive screening step. Further details are provided below to support Chart 1.

- 1. Project initiation:
 - i) Client approval of scope; and
 - ii) Provision of list of Site addresses and/or PINs.
- 2. COS Study Area The study area for each road (Warden Avenue and Kennedy Road) is based on the Phase One ESA study area search distance of 250 m.
 - i) Description of study areas:
 - a) The COS study area for Warden Avenue is the area within 250 m of the section of Warden Avenue extending from Major Mackenzie Drive East to Elgin Mills Road East (i.e., Area within 250 m west of the road, 250 m east of the road, 250 m south of Major Mackenzie Drive East, and 250 m north of Elgin Mills Road East).
 - b) The COS study area for Kennedy Road is the area within 250 m of the section of Kennedy Road extending from Major Mackenzie Drive East to Elgin Mills Road East (i.e., Area within 250 m west of the road, 250 m east of the road, 250 m south of Major Mackenzie Drive East, and 250 m north of Elgin Mills Road East).
 - ii) Identify the addresses and/or PINs for each parcel (Site) within the COS study area.
 - iii) Create a figure showing the parcel fabric of each Site within the COS study area.
- 3. Primary regional and base data acquisition:
 - i) Acquire data and review available mapping for:
 - a) Bedrock geology;
 - b) Surficial geology;
 - c) Topography;

- d) Surface water;
- e) Land use;
- f) Aerial imagery (aerial photographs and satellite images);
- g) Primary infrastructure;
- h) Preliminary environmental database searches.
- ii) Prepare figures outlining the boundary of each study area.
- 4. First stage of evaluation and contaminate risk scoring:
 - i) Creation of basic Conceptual Site Model for each study area; and
 - ii) Generate initial contaminate risk scores.
- 5. Second stage of evaluation and contaminate risk scoring:
 - i) Continued data acquisition and assessment; and
 - ii) Integration of data into Conceptual Site Models.
- 6. Third stage of evaluation and contaminate risk scoring:
 - i) Continued data acquisition and assessment;
 - ii) Integration of data into Conceptual Site Models; and
 - iii) Generate a Contamination Risk Score.
- 7. Final stage of evaluation and scoring:
 - i) Create final Conceptual Site Models; and
 - ii) Finalize Contamination Risk Scores.
- 8. Compilation and analysis with recommendations:
 - i) Compile results;
 - ii) Conclusions;
 - iii) Recommendations; and
 - iv) Estimate costs associated with recommendations.
- 9. Draft Report:
 - i) Internal review and QA/QC; and
 - ii) Issue draft report to Client for review.
- 10. Client review and comments.
- 11. Final Report
 - i) Address comments and issue Final Report.

The COS approach allows for a cost-effective risk evaluation as it is a step-by-step process that screens out higher risk properties early on in the process, so that all background data and assessment scrutiny is not required for all Sites, only what is required to effectively score the risk. For low-risk Sites, more background data and assessment is required to ensure that sufficient scrutiny has been undertaken to determine their risk score.

The Conceptual Site Model (CSM) for each Site is developed during the integration and interpretation of all the background information acquired at each step in the screening process.

A Potentially Contaminating Activity (PCA) is a property use or activity listed in the PCA table in O. Reg. 153/04. The PCA table lists 59 PCA items which are generally related to manufacturing, processing, bulk chemical storage, bulk fuel storage, waste storage, vehicle/equipment maintenance, and large-scale applications of pesticides.

The records review identified PCAs and registered Waste Generators in the study areas. Interpretation of Site-specific factors, such as soil conditions and groundwater flow, are used to determine the potential impact of potential sources of contamination associated with PCAs and Waste Generator records. From this interpretation, the presence of Areas of Potential Environmental Concern (APECs) can be determined for each Site.

2.3.2 Contamination Risk Scoring

A CRS was derived for each parcel (Site) based on the CCME NCSCS approach. The approach evaluates two primary factors when evaluating environmental risk:

- Vulnerability The physiographic, hydrogeological, and natural environmental
 conditions that determine the potential for contamination sources, should they exist
 in the study area, to impact the Site. An area with extensive thicknesses of clay till
 overburden would have a low vulnerability when compared to an area of sandy soil
 and shallow groundwater. Vulnerability comprises 20% of the CRS calculation.
- 2. Potential for Contamination The current and historical land use, presence of PCA, contaminant source, and an interpreted pathway factor from the interpretation of the CSM. Potential for Contamination comprises 80% of the CRS calculation.

2.3.2.1 Vulnerability Factors Scoring

Each Site is scored based on the following vulnerability factors:

- A. Physiographic Conditions (out of 5)
 - Clay overburden >10 metres = 1
 - Till and low permeability overburden = 2
 - Sand and high permeability overburden = 4
 - Bedrock at surface = 5
- B. Areas of Natural Significance (out of 5)
 - None within 30 m = 0
 - Within 30 m = 2
 - On-Site = 5

- C. Surface Water Proximity (out of 5)
 - None within 30 m = 1
 - Ditches and Seasonal = 2
 - Creek or Stream = 4
 - Pond or Lake = 5
- D. Potable Water (out of 5)
 - Non-Potable = 1
 - Potable = 5

2.3.2.2 Potential for Contamination Scoring

Each Site is scored based on the following potential contamination factors:

A. Land Use Impact (out of 15)

Land use of each Site and its associated impact is factored into the overall Potential for Contamination. The land use for each Site was determined based on mapping, zoning designations, observations in aerial photographs, and record searches.

The impact of land use is scored according to the following land use descriptions, with higher scores reflecting an elevated risk of contamination and higher environmental risk:

- Never developed = 1;
- Agricultural = 5;
- Residential = 10; and
- Historically or currently any type of commercial or industrial use = 15.

The Potential for Contamination score also takes into account vulnerability through the interpretation of the pathway factor. This allows the assessor completing the interpretation of the CSM to determine the key element of migration path in the assessment of risk.

B. Potentially Contaminating Activity (out of 30)

Potential impacts from PCAs were evaluated based on the total number of PCAs on or adjacent to a Site, the location of each PCA relative to the Site (e.g., on-Site, or Off-Site), and the type of PCA, whether Low Risk or High Risk.

A score of zero (0) was assigned when there were no PCAs on the Site or adjacent to the Site.

Farmland and agricultural activities are associated with pesticide use, which relates to PCA #40 Pesticides Manufacturing, Processing, Bulk Storage and Large-Scale Applications. For the purpose of the CRS calculation, farmland, and agricultural

activities (commonly on or adjacent to the Sites) were scored as Low Risk (score 1). All other PCAs were considered High Risk for scoring. Table 3 summarizes the approach for characterizing the potential impact of PCAs.

C. Waste Generators (out of 10)

Waste Generator records are considered equivalent to high risk PCAs for the determination of APEC severity. A score of zero (0) was assigned when there were no Waste Generators identified on the Site or adjacent to the Site.

Table 3 summarizes the approach for characterizing the potential impact of Waste Generators.

D. Areas of Potential Environmental Concern (out of 15)

Table 3 summarizes the approach for characterizing the potential severity of the resulting APECs on each Site.

E. Contaminant Migration Factors (out of 5)

Potential migration pathways, topography, and soil characteristics are factors considered to interpret the potential level of risk for contaminant migration.

- Low Risk = 1
- Moderate/High Risk = 5

F. Proximity to Proposed Right-of-Way (out of 5)

- No part of the Site is within Proposed Right-of-Way = 0
- All or part of the Site is within Proposed Right-of-Way = 5

Table 3 outlines the scoring system used to determine potential impacts associated with proximity to PCAs, Waste Generators, and APECs.

Table 3: Potential Impact Characterization

PCA Impact						
·						
Score	# of PCAs	PCA Location	PCA Type			
Very Low = 1	adjacent to Spill or Low PCA	Adjacent	Low Risk			
Low = 5	1 or more Low PCAs on-Site	On-Site	Low Risk			
Medium = 10	1 High PCA on adjacent	Adjacent	High Risk			
1 limb = 20	2 or more High PCAs	Adjacent	High Risk			
High = 30	1 or more High PCAs	On-Site	High Risk			
	Waste Generators					
Score	# of Waste Generators	GEN Location				
Low = 5	adjacent to GEN record	Upgradient	n/a			
High = 10	1 or more GEN	On-Site				
	APEC Severity					
Score	Potential Concern	Location	PCA Type			
Low = 5	Low Risk PCA	Adjacent / On-Site	Low Risk			
Medium = 10	adjacent to GEN or High Risk PCA	Adjacent	High Risk			
Medium = 10	commercial or industrial use	n/a	n/a			
High = 15	High = 15 commercial or industrial <u>and</u> adjacent to PCA, GEN, or spill		Low or High			
High = 15	PCA, GEN, or spill	On-Site	High Risk			

3.0 Records Review

3.1 General

An evaluation of each Site was conducted by considering several factors, including the existing development, land use and physical setting of the study area. The characteristics of each Site were evaluated using information acquired from mapping, databases, inventories, and aerial photographs. This information was used to determine the potential sensitivity of each Site in relation to potential sources of contamination.

3.1.1 Land Registry

Property Identification Numbers (PIN) for the Sites listed in the tables in Appendix A were determined using Ontario Land Registry information and maps. Land registry documents related to the study areas are provided in Appendix B.

3.1.2 Roll Numbers

Roll Numbers for the Sites were determined using City of Markham Property Details online mapping. City of Markham property detail results for each Site are provided in Appendix A.

3.1.3 Historical Maps

Maps of the area dated in the 1800s and early 1900s were reviewed to identify historical land development and historical property uses. Historical maps and documents are provided in Appendix C.

3.2 Environmental Source Information

Available databases and references were reviewed to identify environmental source information.

3.2.1 Directory Search

Directory information provides an indication of property uses such as residential, commercial, or institutional use. A search was conducted to identify directory listings for municipal addresses of Sites within the Study Areas. Pages with details for businesses identified in the Study Areas are provided in Appendix D.

3.2.2 ERIS Database Search

Record searches of environmental databases were conducted through Environmental Risk Information Services (ERIS) to identify environmental records in each Study Area.

The following databases were included in the record search.

Federal Government Source Databases

- Contaminated Sites on Federal Land:
- Environmental Effects Monitoring;
- Environmental Issues Inventory System;
- Federal Convictions;
- Indian & Northern Affairs Fuel Tanks;
- National Defense & Canadian Forces Fuel Tanks;
- National Defense & Canadian Forces Waste Disposal Sites;
- National Environmental Emergencies System (NEES);
- National PCB Inventory;
- National Pollutant Release Inventory;
- Parks Canada Fuel Storage Tanks; and
- Transport Canada Fuel Storage Tanks.

Provincial Government Source Databases

- Abandoned Aggregate Inventory;
- Aggregate Inventory;
- Borehole:
- Certificates of Approval;
- Certificates of Property Use;
- Commercial Fuel Oil Tanks;
- Compliance and Convictions;
- Drill Hole Database:
- Environmental Activity and Sector Registry;
- Environmental Compliance Approval;
- Environmental Registry;
- Fuel Storage Tank;
- Fuel Storage Tank Historic;
- Inventory of Coal Gasification Plants and Coal Tar Sites;
- Inventory of PCB Storage Sites;
- Landfill Inventory Management Ontario;
- List of TSSA Expired Facilities
- Ontario Oil and Gas Wells;
- Ontario Regulation 347 Waste Generators Summary;
- Ontario Regulation 347 Waste Receivers Summary;
- · Ontario Spills;
- Orders;
- Permit to Take Water;
- Pesticide Register;
- Private and Retail Fuel Storage Tanks;
- Record of Site Condition;
- TSSA Incidents;
- TSSA Variances for Abandonment of Underground Storage Tanks;
- Waste Disposal Sites MOECC 1991 Historical Approval Inventory;

- Waste Disposal Sites MOECC CA Inventory;
- Wastewater Discharger Registration Database; and
- Water Well Information System.

Private Source Databases

- Anderson's Storage Tanks;
- Anderson's Waste Disposal Sites;
- Automobile Wrecking & Supplies;
- Chemical Register;
- ERIS Historical Searches;
- Oil and Gas Wells;
- Retail Fuel Storage Tanks; and
- Scott's Manufacturing Directory.

The Warden ERIS search identified 47 records in the Warden Study Area. The Kennedy ERIS search identified 71 records in the Kennedy Study Area. The ERIS reports for each Study Area are provided in Appendix E.

Table 4 summarizes ERIS database records identified in the Warden Study Area.

Table 4: ERIS Records Identified in Warden Study Area

Type of Record	Records	Comments
Delisted Fuel Tanks (DTNK)	2	A propane cylinder refill centre and propane tank were identified at 10148 Warden Avenue, Markham registered to Commercial Burner Service.
Environmental Compliance Approval (ECA)	3	ECAs Berczy Warden Holdings PTTWs and sewage.
ERIS Historical Searches (EHS)	3	ERIS record searches for 10231 Warden Avenue, 10726 Warden Avenue, and Warden Avenue culvert.
Ontario Regulation Waste Generators Summary (GEN)	11	10620 Warden Avenue, Markham – generated waste oils and waste lubricants (years 2010-2022), registered to Brock & Sons Construction.
Private and Retail Fuel Storage Tanks (PRT)	1	Retail fuel storage tank (1,885 L capacity) at 10148 Warden Avenue registered to Commercial Burner Maintenance Ltd.
Ontario Spills (SPL)	2	1990 Spill – Warden Avenue and Major Mackenzie, hydraulic fluid (1 L) spilled to road. Spill record indicates environmental impact from spill is not anticipated. 1995 Spill – Warden Avenue and Major Mackenzie gasoline (25 L) spilled into sewer. Spill record indicates possible impact to water course.
Water Well Info System (WWIS)	25	Well records at various locations indicate overburden consists of topsoil, silt, sand, and clay.
	47	Total ERIS records identified in Warden Study Area.

Table 5 summarizes ERIS database records identified in the Kennedy Study Area.

Table 5: ERIS Records Identified in Kennedy Study Area

Type of Record	Records	Comments
Certificates of Approval (CA)	4	CAs registered to Mattamy and Angus Glen Development Ltd. for approvals for municipal water and municipal sewage.
Commercial Fuel Oil Tanks (CFOT)	1	Fuel oil tank at 10228 Kennedy Road (single wall, fiberglass, 2,273 L) registered to Angus Glen Farm (1996) Ltd.
Delisted Fuel Tanks (DTNK)	2	Two records for fuel oil tank at 10228 Kennedy Road (single wall, fiberglass, 2,273 L) registered to Angus Glen Farm (1996) Ltd., venue Angus Glen Golf Club.
Environmental Compliance Approval (ECA)	1	ECA for sewage registered to Angus Glen Development (2003) Ltd.
ERIS Historical Searches (EHS)	5	ERIS searches for 10080 Kennedy Road, 10539 Kennedy Road, 4522 Major Mackenzie Drive East, and Elgin Mills Road East, Markham.
Ontario Regulation 347 Waste Generators (GEN)	17	3 locations with GEN waste records: - 10377 Kennedy Road (garage/repair), generated waste oils and waste lubricants (years 1986-1990) 10228 Kennedy Road (horse farm/golf course) – generated waste oils and waste fuels (years 1994-2022) 4522 Major Mackenzie Drive East – generated inorganic wastes, waste light fuels (year 2006).
Pipeline Incidents (PINC)	1	In 2013, pipeline 1" hit at 9990 Kennedy Road, Unit 1.
Ontario Spills (SPL)	4	1989 Spill – Kennedy Road & Major Mackenzie, diesel fuel (100 L) to land/water from overturned tractor/trailer. Spill record indicates diesel fuel spilled into sewer. 1991 Spill – 4495 Major Mackenzie Road & Kennedy Road, diesel fuel (200 L) spilled to ground and ditch from transport truck. Spill record indicates soil contamination was confirmed. 2004 Spill – 10476 Kennedy Road, fertilizer/fungicide. Record indicates environmental impact not anticipated. 2013 Spill – 9990 Kennedy Road, Unit 1, natural gas leak from strike/hit to plastic pipeline 1". Spill record
Water Well Info		indicates airborne methane gas, air pollution. Well records at various locations indicate overburden
System (WWIS)	36	consists of topsoil, silt, sand, clay, and gravel.
	71	Total ERIS records identified in Kennedy Study Area.

Registered waste generator locations were also identified by searching the Hazardous Waste Information Network (HWIN) Registered Generator List (results included in Appendix E). Additional details for water well records are included in Appendix E.

3.2.3 Toxics Reduction Mapping

A search was conducted using Ontario's Toxics Reduction program mapping to identify facilities that use, create, release, dispose, or recycle toxic substances. There were no facilities identified in the Study Areas or within a 5 km search radius. A 10 km search radius identified several facilities between 5 km and 10 km from the Study Areas. The search results and a map showing the facility locations are provided in Appendix F.

3.2.4 Aerial Photographs

Aerial photographs with coverage of each study area were reviewed for four different decades to examine historical land use, progress of development, and to identify any potentially contaminating activities (historical and current) in the study areas.

3.2.5 Topography, Hydrology, Geology

Topographic mapping was examined to determine the general topography of each Site, surface drainage, the inferred direction of groundwater flow and elevations relative to sources of potential contamination. A topographic map dated 1917 was reviewed of the area. Symbols on the parcels indicate rural residential and agricultural land use in 1917. A portion of the 1917 map with a legend for the symbols is provided in Appendix C.

A review of available mapping by the Ontario Geological Survey (OGS) was undertaken to characterize the general surficial and bedrock geology of each Site.

Surficial geology in the study area varies from fine to coarse textured deposits comprised of silt, clay, sand, and gravel, described as silty to clayey till, silty to sandy till, glaciolacustrine deposits and alluvial deposits. Borehole logs provided in Appendix G include descriptions of stratigraphy.

Bedrock in the study area is generally described as Upper Ordovician and Middle Ordovician deposits of limestone, dolostone and shale. Figure 3 shows surficial geology in the study areas.

3.2.6 Water Bodies and Areas of Natural Significance

Various databases, documents and mapping were reviewed to determine whether any of the Sites are located within an Area of Natural Significance, defined in O. Reg. 153/04, as amended, as any of the following:

- 1. An area reserved or set apart as a provincial park or conservation reserve under the *Provincial Parks and Conservation Reserves Act. 2006.*
- An Area of Natural and Scientific Interest (ANSI) (life science or earth science) identified by the Ministry of Natural Resources and Forestry (MNRF) as having provincial significance.

- 3. A wetland identified by the MNRF as having provincial significance.
- 4. An area designated by a municipality in its official plan as environmentally significant, however expressed, including designations of areas as environmentally sensitive, as being of environmental concern and as being ecologically significant.
- An area designated as an escarpment natural area or an escarpment protection area by the Niagara Escarpment Plan under the *Niagara Escarpment Planning and Development Act*.
- 6. An area identified by the MNRF as significant habitat of a Threatened or Endangered species.
- 7. An area which is habitat of a species that is classified under Section 7 of the *Endangered Species Act, 2007* as a Threatened or Endangered species.
- 8. Property within an area designated as a natural core area or natural linkage area within the area to which the Oak Ridges Moraine Conservation Plan (ORMCP) under the Oak Ridges Moraine Conservation Act, 2001 applies.
- 9. An area set apart as a wilderness area under the Wilderness Areas Act.

The Site is within the Rouge River Watershed which drains southeastward into Lake Ontario. Surface water in this area generally flows toward the southeast, as shown on a surface water flow map provided in Appendix H.

The Bruce & Berczy Creek Wetland Complex is a Provincially Significant Wetland (PSW) which was identified on and adjacent to Sites in both of the study areas. Mapping in Appendix H shows the extent of the PSW in the study areas.

3.2.7 Regulatory Agency Records

A review of available background information was completed to determine the historical property use in the study area and to determine if any of the directly accessible MECP databases included any environmentally significant information relating to Sites in the study area. The following sources of information were reviewed:

- Registered Waste Generators;
- Ontario Inventory of PCB Storage Sites; and
- Waste Disposal Site Inventory

Registered waste generators were identified in the ERIS report and by searching the Hazardous Waste Information Network (HWIN) Registered Generator List (HWIN search results are included in Appendix E). Ontario Waste Generator records were identified at 10620 Warden Avenue in the Warden Study Area and at 10228 Kennedy Road in the Kennedy Road Study Area. Details for these records are provided in Appendix E.

The Technical standards and Safety Authority (TSSA) was contacted to conduct a search for TSSA fuel storage records for selected address locations in the study areas.

The TSSA search identified a fuel oil tank record at 10228 Kennedy Road in the Kennedy Road Study Area. Correspondence from TSSA is provided in Appendix I.

4.0 Site Characteristics

4.1 Buildings and Structures

Buildings and structures occupying the Site were identified using a combination of aerial photographs, satellite images, fire insurance plans and mapping. Buildings and/or structures indicating residential use, commercial use, or indicating a potential source of contamination were noted in the evaluation tables.

4.2 Chemical Storage and Tanks

Various resources were used to identify potential chemical and fuel storage. Aerial photographs, satellite images and mapping were reviewed to identify bulk chemical storage and bulk fuel storage tanks. Sites with registered Waste Generators were assumed to have On-Site chemical storage.

4.3 Site Reconnaissance

The Site reconnaissance did not include visiting each Site for detailed inspections. The Sites were assessed using historical aerial photographs and photographs taken along Warden Avenue and Kennedy Road. Google Streetview images of the Sites and the adjacent properties were examined to determine if there were any obvious indications of potential contamination such as the presence of storage drums, tanks, waste dumpsters, chemical storage, or land use such as gas stations, factories, and farms. Photographs taken along Warden Avenue and Kennedy Road are provided in Appendix J.

4.4 Adjacent Land Use

Land use of adjacent properties was considered in the Site evaluations and scoring criteria. Adjacent land use was identified by reviewing land use mapping, online information and websites related to Site addresses, aerial photographs, Google Streetview images, fuel tank records, and Waste Generator records.

5.0 Review and Evaluation of Information

An analysis of the key findings collected during the study was undertaken to determine the relative potential (high, medium, and low potential) for soil and groundwater contamination in the study area (identified by PIN). The analysis is generally based on current and historical land-use (sources of contamination); and on surficial geology, hydrology, and topography (contaminant migration and sensitive receptors). The documentation of key findings will include a brief description and plan of the study area

identifying areas of high, medium, and low potential for soil and groundwater contamination. Appendix A provides a compilation of property information and environmental characteristics for each Site.

5.1 Current and Past Uses

Current and past uses of each Site were determined using fire insurance maps, aerial photographs, mapping, and environmental database records. Property uses for each Site were noted as residential, commercial, institutional, parkland, agricultural and/or open space (vacant unused land). Property use of each Site is listed in the tables in Appendix A.

5.2 Potentially Contaminating Activities

A PCA is a property use or activity listed in the PCA table in O. Reg. 153/04 (PCA table is provided in Appendix K). The PCA table lists 59 PCA items which are generally related to manufacturing, processing, bulk chemical storage, bulk fuel storage, waste storage, vehicle/equipment maintenance, and large-scale applications of pesticides. The records reviews identified PCAs on several Sites and in the study area. The type of PCA and the interpretation of Site-specific factors such as soil conditions and groundwater flow were used to determine the potential impact of On-Site and Off-Site PCAs.

Farmland and agricultural activities are associated with potential pesticide use, which relates to PCA #40 Pesticides Manufacturing, Processing, Bulk Storage and Large-Scale Applications. For the COS scoring system, PCA #40 related to potential pesticide use on farmland was considered to be a Low Risk PCA. All other PCAs were considered High Risk for scoring. Waste Generator Sites are considered equivalent to High Risk PCAs for the determination of APEC severity.

5.3 Areas of Potential Environmental Concern

An APEC is an area where one or more contaminants are potentially present. Potential APECs were determined by evaluating the compilation of Site characteristics with the existence of PCAs and other potential sources of contamination in the study area.

5.4 Conceptual Site Model

In general, a Conceptual Site Model (CSM) is a summary of characteristics, which is used to assess the environmental condition of a Site.

Various property use categories that were identified in the Study Areas are listed in tables provided in Appendix A. Locations where potential sources of contamination were identified (i.e., on-site PCAs and/or on-site Waste Generator records) are associated

with a higher risk of contamination. Contamination risk categories determined for each Site are shown on Figure 7 and Figure 8.

5.5 Risk Matrix and Evaluation

A risk matrix was used to integrate and interpret all of the information acquired at each step in the screening process, in order to evaluate the potential risk of contamination at each Site.

A CRS was developed based on a weighting of a variety of potential risk factors. The need for additional environmental site assessment would be based on a defined threshold score. The CRS is an approach similar to the one used by the federal government as contained in the CCME NCSCS. The level of environmental risk for each Site was scored as one of the following:

- High Environmental Concern is CRS greater than 70;
- Medium Environmental Concern is CRS from 46 to 70;
- Low Environmental Concern is CRS from 35 to 45; or
- No Environmental Concerns identified is CRS less than 35.

Table 6 summarizes the results of the CRS for each evaluated Site in the Warden Avenue Study Area.

Table 6: Contamination Risk Score Categories for Warden Avenue Study Area

Contamination Risk Score Categories	Number of Sites
High Environmental Concern = CRS greater than 70	1
Medium Environmental Concern = CRS 46 to 70	3
Low Environmental Concern = CRS 35 to 45	10
No Environmental Concerns Identified = CRS less than 35	16
Number of Sites Evaluated	30

Detailed scoring for each Site in the Warden Study Area is listed in Table 7.

Table 7: Contamination Risk Scoring Results for Sites in Warden Avenue Study Area

Contamination Risk Score (CRS)

1	High Environmental Concern (CRS is greater than 70)
3	Medium Environmental Concern (CRS is 46 to 70)
10	Low Environmental Concern (CRS is 35 to 45)
16	No Environmental Concerns Identified (CRS is less than 35
30	number of Sites (Properties) evaluated

				Vulnerability	Factors Scorin	ıg		Potential for Contamination Scoring						
PIN	Roll Number	Site Address	Physiographic Conditions (5)	Areas of Natural Significance (5)	Surface Water Proximity (5)	Potable Water (5)	VF Total /20	Land Use Impact (15)	Potential Contaminating Activity (PCA) (30)	Waste Generators (10)	Area of Potential Environmental Concern (APEC) (15)	Contaminant Migration Factors (5)	Proximity to ROW (5)	PC Total / 80
030570004	193602014480500	3803 MAJOR MACKENZIE DR EAST	2	0	4	5	11	10	0	0	0	1	0	11
030570108	193602014454600	1 CACHET PARKWAY	2	0	4	5	11	10	0	0	0	1	0	11
030570043	193602014456600	4 CACHET PARKWAY	2	0	4	5	11	10	0	0	0	1	0	11
030530117	193602016014410	3 HERITAGE HILL DRIVE	2	0	4	5	11	10	0	0	0	1	5	16
030530118	193602016014420	7 HERITAGE HILL DRIVE	2	2	4	5	13	10	0	0	0	1	0	11
030530119	193602016014430	11 HERITAGE HILL DRIVE	2	2	4	5	13	10	0	0	0	1	0	11
030530120	193602016014440	15 HERITAGE HILL DRIVE	2	2	4	5	13	10	0	0	0	1	0	11
030530123	193602016014470	27 HERITAGE HILL DRIVE	2	0	4	5	11	10	10	0	10	1	0	31
030500073	193602013865800	9964 WARDEN AVENUE	2	0	2	5	9	10	0	0	0	1	0	11
030570057	193602014453000	9977 WARDEN AVENUE	2	0	4	5	11	10	0	0	0	1	0	11
030500074	193602013865600	9988 WARDEN AVENUE	2	0	4	5	11	10	0	0	0	1	0	11
030530112	193602016014200	10050 WARDEN AVENUE	2	5	4	5	16	10	0	0	0	1	5	16
030530113	193602016014300	10084 WARDEN AVENUE	2	5	4	5	16	10	0	0	0	1	5	16
030530173	193602016014500	10148 WARDEN AVENUE	2	0	2	5	9	15	30	0	15	1	5	66
	193602016016007	10162 WARDEN AVENUE	2	0	2	5	9	10	10	0	5	1	5	31
030530171	193602016015200	10206 WARDEN AVENUE	2	0	2	5	9	10	5	0	5	1	5	26
	193602016024001	10231 WARDEN AVENUE	2	5	5	5	17	10	5	0	5	1	5	26
	193602016024001	10233 WARDEN AVENUE	2	5	2	5	14	10	5	0	5	1	5	26
030531515	193602016016006	10348 WARDEN AVENUE	2	0	2	5	9	10	5	0	5	1	5	26
030530167	193602016017000	10506 WARDEN AVENUE	2	0	2	5	9	10	5	0	5	1	5	26
	193602016017000	10508 WARDEN AVENUE	2	0	2	5	9	10	5	5	5	1	5	31
	193602016020000	10565 WARDEN AVENUE	2	0	2	5	9	15	5	0	15	1	5	41
030530183	193602016018000	10620 WARDEN AVENUE	2	0	2	5	9	15	5	10	15	1	5	51
030531521	193602016041500	10620 WARDEN AVENUE	2	0	2	5	9	15	5	10	15	1	5	51
030530161	193602016043500	10726 WARDEN AVENUE	2	0	2	5	9	10	1	0	5	1	5	22
030550008	193602016049000	3450 ELGIN MILLS RD E	2	0	2	5	9	10	5	0	5	1	5	26
030530160	193602016043000	3693 ELGIN MILLS RD E	2	0	2	5	9	10	1	0	5	1	0	17
030530160	193602016043000	3695 ELGIN MILLS RD E	2	0	2	5	9	10	1	0	5	1	0	17
	193602016044030	3975 ELGIN MILLS RD E	2	0	2	5	9	10	5	0	5	1	5	26
030560052	193602016050500	4044 ELGIN MILLS RD E	2	0	2	5	9	10	5	0	5	1	0	21

052314 Contamination Overview Study

Table 8 summarizes the results of the CRS for each Site evaluated in the Kennedy Road Study Area.

Table 8: Contamination Risk Score Categories for Kennedy Road Study Area

Contamination Risk Score Categories	Number of Sites
High Environmental Concern = CRS greater than 70	2
Medium Environmental Concern = CRS 46 to 70	8
Low Environmental Concern = CRS 35 to 45	11
No Environmental Concerns Identified = CRS less than 35	17
Number of Sites Evaluated	38

Detailed scoring for each Site in the Kennedy Study Area is listed in Table 9.

Table 9: Contamination Risk Scoring Results for Sites in Kennedy Road Study Area

Contamination Risk Score (CRS)

2	High Environmental Concern (CRS is greater than 70)
8	Medium Environmental Concern (CRS is 46 to 70)
11	Low Environmental Concern (CRS is 35 to 45)
17	No Environmental Concerns Identified (CRS is less than 35)
38	number of Sites (Properties) evaluated

Trumber of Oiles (Froperties) evaluated			Vulnerability Factors Scoring						Potential for Contamination Scoring						
PIN	Roll Number	Address	Physiographic Conditions (5)	Areas of Natural Significance (5)	Surface Water Proximity (5)	Potable Water (5)	VF Total /20	Land Use Impact (15)	Potential Contaminating Activity (PCA) (30)	Waste Generators (10)	Area of Potential Environmental Concern (APEC) (15)	Contaminant Migration Factors (5)	Proximity to ROW (5)	PC Total / 80	Final Score / 100
	193602014472700	4465 MAJOR MACKENZIE DRIVE EAST	2	0	1	5	8	15	1	0	10	1	0	27	35
	193602014472700	4467 MAJOR MACKENZIE DRIVE EAST	2	0	1	5	8	15	1	0	10	1	0	27	35
	193602016026000	4500 MAJOR MACKENZIE DRIVE EAST	2	0	5	5	12	15	10	0	10	1	5	41	53
030560145	193603023457500	4522 MAJOR MACKENZIE DRIVE EAST	2	0	2	5	9	15	30	10	15	1	5	76	85
030560146	193603023458500	4584 MAJOR MACKENZIE DRIVE EAST	2	0	2	5	9	10	1	0	5	1	0	17	26
030560147	193603023458600	4590 MAJOR MACKENZIE DRIVE EAST	2	0	2	5	9	10	1	0	10	1	0	22	31
030560441	193603023459000	4638 MAJOR MACKENZIE DRIVE EAST	2	0	2	5	9	15	10	5	10	1	5	46	55
030580864	193602014472702	Colty Drive (Block 62, Plan 65M3468)	2	0	4	5	11	10	0	0	0	1	0	11	22
	193602014472700	9970 KENNEDY RD	2	0	1	5	8	15	1	0	10	1	0	27	35
030580865	193602014472700	9980 KENNEDY RD	2	0	1	5	8	15	1	0	10	1	0	27	35
	193602014472700	9990 KENNEDY RD	2	0	1	5	8	15	1	0	10	1	0	27	35
	193603023400300	9995 KENNEDY RD	2	0	5	5	12	15	1	0	10	1	0	27	39
	193602014472700	10000 KENNEDY RD	2	0	1	5	8	15	1	0	10	1	0	27	35
030560385	193602016025000	10060 KENNEDY RD	2	5	5	5	17	15	10	5	15	1	5	51	68
030560070	193602016026000	10080 KENNEDY RD	2	5	5	5	17	15	10	5	15	1	5	51	68
030560437	193602016024001	10080 KENNEDY RD	2	5	5	5	17	15	10	5	15	1	5	51	68
	193603023520000	10225 KENNEDY RD	2	0	2	5	9	10	5	0	5	1	5	26	35
	193603023520000	10227 KENNEDY RD	2	0	2	5	9	5	5	0	5	1	5	21	30
	193602016026000	10228 KENNEDY RD	2	0	5	5	12	15	30	10	15	1	5	76	88
	193603023535000	10379 KENNEDY RD	2	0	2	5	9	15	5	5	10	1	5	41	50
	193603023535000	10411 KENNEDY RD	2	0	2	5	9	15	5	10	15	1	5	51	60
030560416	193602016027500	10450 KENNEDY RD	2	0	4	5	11	10	1	0	5	1	5	22	33
030560415	193602016027000	10476 KENNEDY RD	2	0	2	5	9	15	5	0	15	1	5	41	50
030560418	193602016028500	10504 KENNEDY RD	2	0	2	5	9	10	5	0	5	1	5	26	35
030560452	193603023550000	10537 KENNEDY RD	2	0	2	5	9	10	5	0	5	1	5	26	35
	193603023550000	10539 KENNEDY RD	2	0	2	5	9	10	5	0	5	1	5	26	35
030560132	193603023559500	10715 KENNEDY RD	2	0	2	5	9	10	1	0	5	1	5	22	31
030560131	193603023560000	10725 KENNEDY RD	2	0	2	5	9	10	1	0	5	1	5	22	31
030560108	193603024060500	10809 KENNEDY RD	2	0	4	5	11	10	0	0	5	1	0	16	27
	193603024060700	10835 KENNEDY RD	2	0	2	5	9	10	0	0	5	1	0	16	25
	evaluated in Warden Area	4044 ELGIN MILLS RD E					0							0	n/a
	193602016054000	4402 ELGIN MILLS RD E	2	0	5	5	12	10	1	0	5	1	0	17	29
030560183	193602016029000	4415 ELGIN MILLS RD E	2	0	5	5	12	10	1	0	5	1	0	17	29
030560059	193602016055000	4428 ELGIN MILLS RD E	2	0	5	5	12	10	1	0	5	1	0	17	29
030560060	193602016055500	4438 ELGIN MILLS RD E	2	0	5	5	12	10	1	0	5	1	0	17	29
030560061	193602016056000	4478 ELGIN MILLS RD E	2	0	5	5	12	10	1	0	5	1	0	17	29
030560109	193603024000200	4510 ELGIN MILLS RD E	2	0	4	5	11	15	0	0	5	1	0	21	32
030560442	193603023560500	4551 ELGIN MILLS RD E	2	0	2	5	9	5	5	0	5	1	5	21	30
030560111	193603024000600	4560 ELGIN MILLS RD E	2	0	4	5	11	10	1	0	5	1	0	17	28

052314 Contamination Overview Study

6.0 Conclusions

The COS process used various means to evaluate all of the Sites within the study areas in order to provide an understanding of the potential environmental liabilities and risks associated with each land parcel.

Each Site was evaluated using a risk matrix based on Site characteristics and potential risk factors. The Sites were categorized into four levels of potential risk of environmental concern based on the CRS results.

The four categories of environmental concern and related CRS range were as follows:

- High Environmental Concern CRS greater than 70;
- Medium Environmental Concern CRS from 46 to 70;
- Low Environmental Concern CRS from 35 to 45; and
- No Environmental Concerns Identified CRS less than 35.

The Sites within each study area were sorted into the applicable categories, based on the CRS results. Table 10 lists the number of Sites in each study area that were identified in each category.

Table 10: Potential Risk of Environmental Concern Categories

Potential Risk of Environmental Concern	Warden Study Area	Kennedy Study Area		
High Environmental Concern (CRS greater than 70)	1	2		
Medium Environmental Concern (CRS 46 to 70)	3	8		
Low Environmental Concern (CRS 35 to 45)	10	11		
No Environmental Concerns Identified (CRS less than 35)	16	17		
	30	38		

Although the COS process has evaluated each Site based on site-specific factors, the potential risk of environmental concern estimated for each Site does not represent the findings and conclusions of conducting a full Phase One ESA in full compliance with the requirements of O. Reg. 153/04.

Recommendations for the Sites identified in each category are provided in the next section.

7.0 Recommendations

For Sites identified in the category representing a low level of environmental concern, Phase One ESAs are recommended, for environmental due diligence based on the discretion of York Region in accordance with its policies.

For Sites identified in the category representing a medium level of environmental concern, these are generally Sites associated with a commercial business or commercial activity. For these Sites, Phase One ESAs should be completed and may result in a recommendation to complete Phase Two ESAs.

For Sites identified in the category representing a high level of environmental concern, these are generally Sites where a contaminant source has been identified at the Site. For these Sites, Phase One ESAs should be completed in order to identify details and specific locations of contaminant sources. In addition, Phase Two ESAs should be completed following the Phase One ESAs to better define the contaminant source. This is accomplished by delineation sampling around and beneath locations where potential sources of contamination were identified by the Phase One ESA.

8.0 Qualifications of the Assessors

The following staff conducted the work presented herein:

Kathleen E. Langstaff, B.Sc., P.Geo., QPESA

Kathleen Langstaff, P.Geo., QP_{ESA} is a Licensed Professional Geoscientist with over 20 years of experience in environmental investigations. Kathleen is a Qualified Person (QP) as per O. Reg. 153/04, for the purposes of conducting Phase One and Two ESAs in support of a Record of Site Condition. Kathleen Langstaff has conducted numerous ESAs including soil and groundwater studies and remediation. For this study, Kathleen conducted the records review, Site evaluations, and report preparation.

9.0 Limitations and Use of Report

R.J. Burnside & Associates Limited (Burnside) confirms that it has completed a Contamination Overview Study for Regional Municipality of York.

The conclusions in this report are professional opinions based upon the available information and Site characteristics interpreted to exist at the time of our assessment.

Burnside does not guarantee the accuracy and reliability of the information provided by other persons or agencies and does not claim responsibility for undisclosed or non-visible environmental concerns that may result in costs for environmental clean-up or remediation.

The results of an investigation of this nature should, in no way, be construed as a warranty that the Sites are free from any and all contamination from past or current practices.

This report was prepared for the use of Regional Municipality of York, and any municipal organization or regulatory agency, to which the report is submitted by the addressees. Any use of, reliance on, or decisions based on this report by a third party are the responsibility of such third parties. Burnside accepts no responsibility for damages, if any, suffered by any third party as a result of decisions made or actions based on this report. Reports or memoranda resulting from this assignment are not to be used, in whole or in part, outside the client's organization without prior written permission.

10.0 References

Alternative Financing and Procurement (AFP) – Geotechnical, Hydrogeology, Environmental Due Diligence Technical Requirements, Civil Infrastructure Projects, Final Draft - January 2016, Infrastructure Ontario (IO). 2016

Environmental Guide for Contaminated Property Identification and Management, Version: October 2006, Ministry of Transportation (MTO). 2006.

National Classification System for Contaminated Sites, Guidance Document, Canadian Council of Ministers of the Environment (CCME). 2008.

Ontario Regulation 153/04: Records of Site Condition – Part XV.1 of the Environmental Protection Act, R.S.O 1990, c. E. 19; Part VII (and Schedule D) Phase One Environmental Site Assessments.

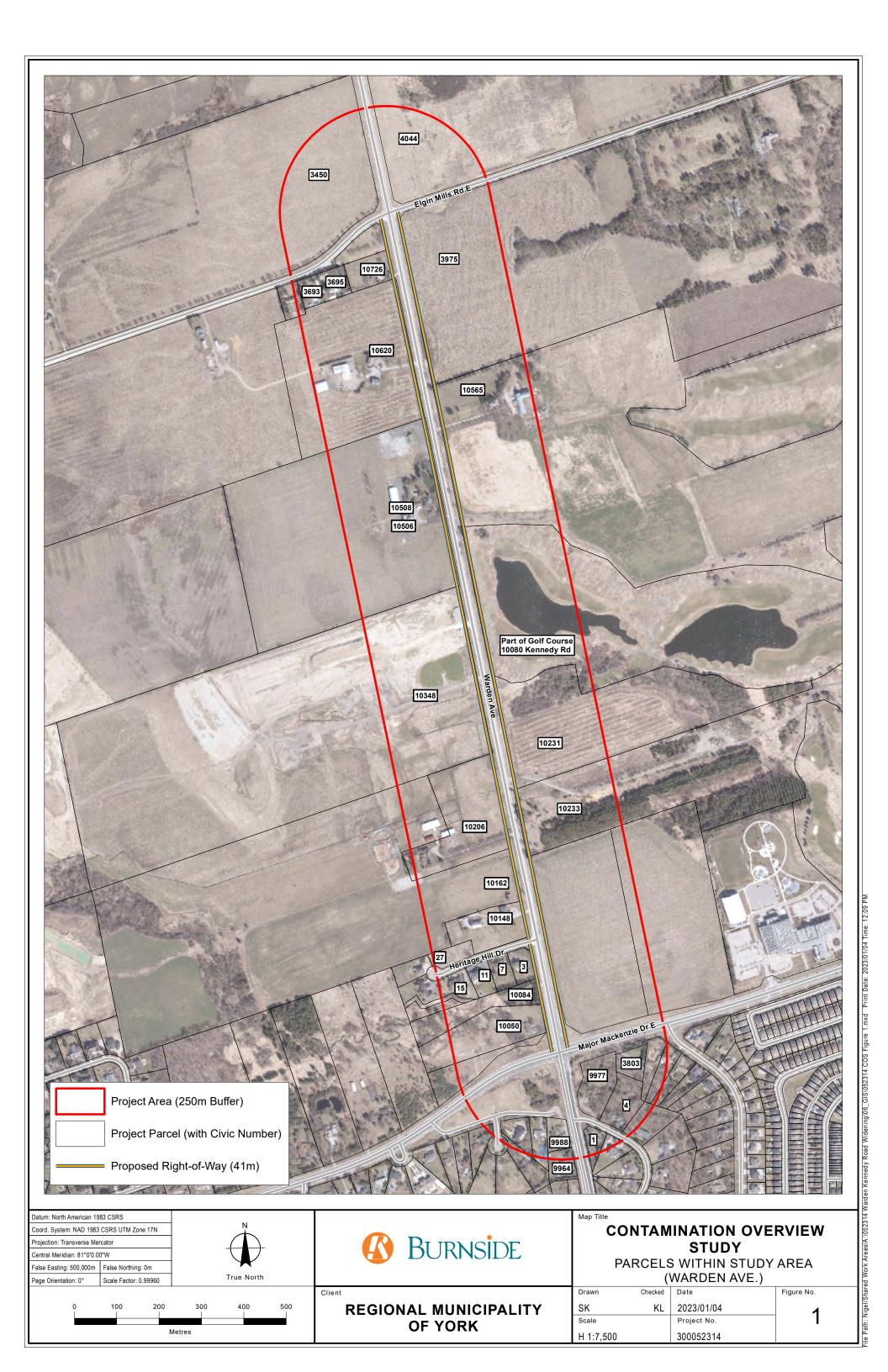
Ontario Geological Survey 2010. 1:50,000 scale. Surficial Geology of Southern Ontario; Ontario Geological Survey, Miscellaneous Release – Data 128 – Revised.

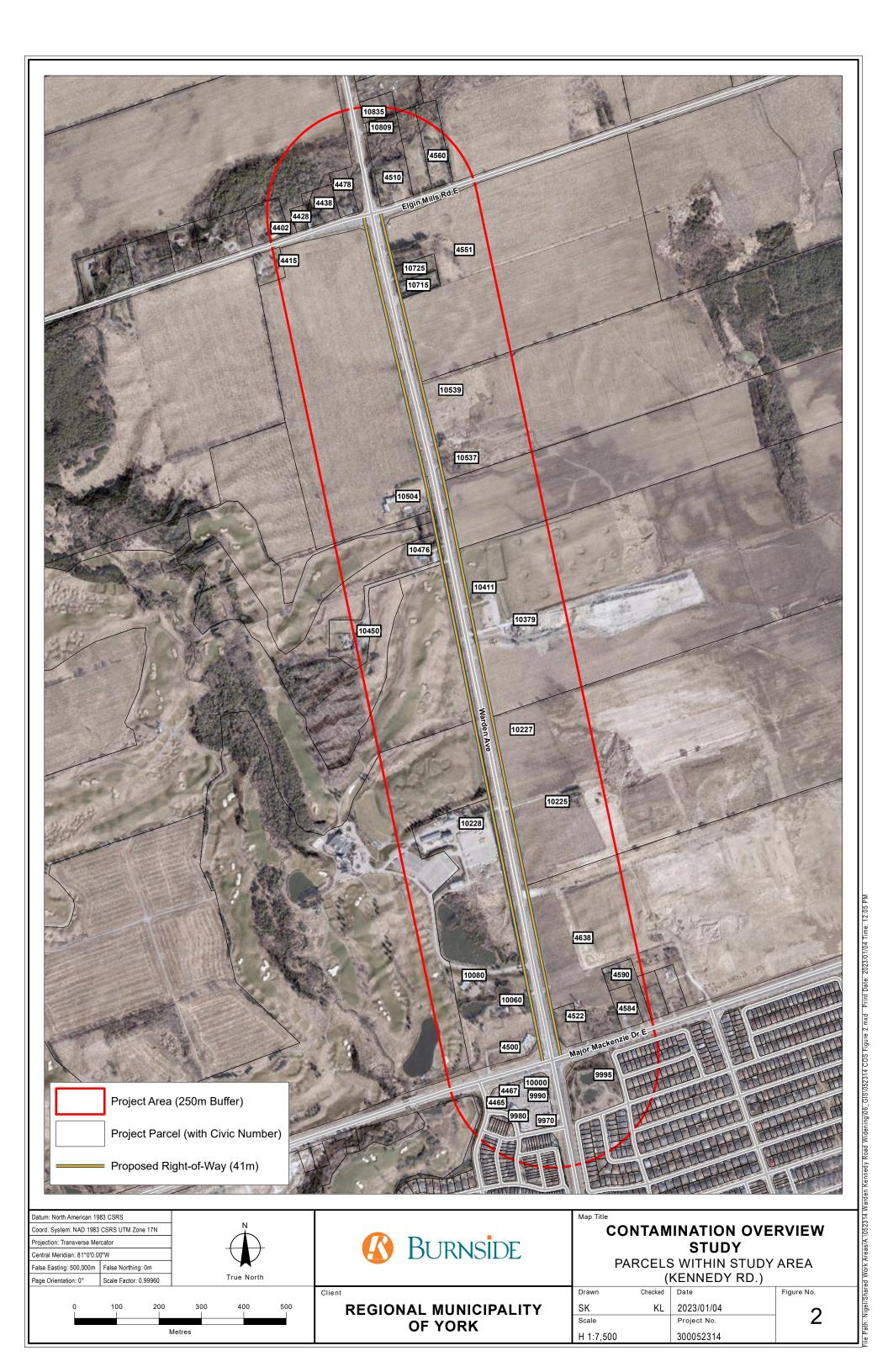
Ontario Geological Survey 2011. 1:250,000 scale. Bedrock geology of Ontario; Ontario Geological Survey, Miscellaneous Release – Data 126 – Revision 1.

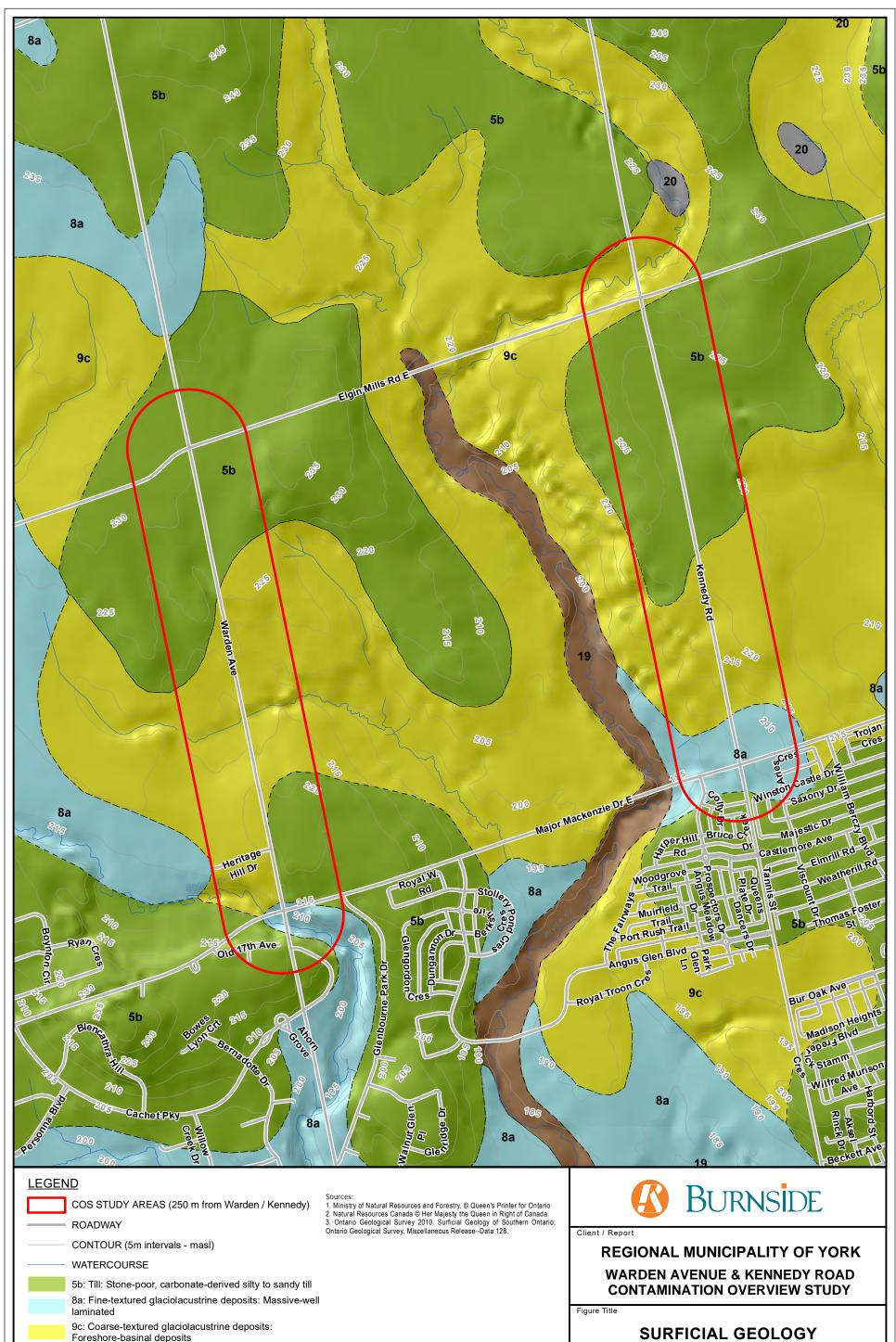
Tremaine, Geo. C. Tremaine's Map of the County of York, Canada West. 1860.



Figures







19: Modern alluvial deposits

20: Organic deposits

File Path: Nigel/Shared Work Areas/A:\052314 Warden Kennedy Road Widening\06_GIS\052134 Surficial Geology.mxd Print Date: 2022/02/10 Time: 03:15 PM KL-DRAFT CONTAMINATION OVERVIEW STUDY

Figure No.

Checked

KL

Drawn

SK

Scale

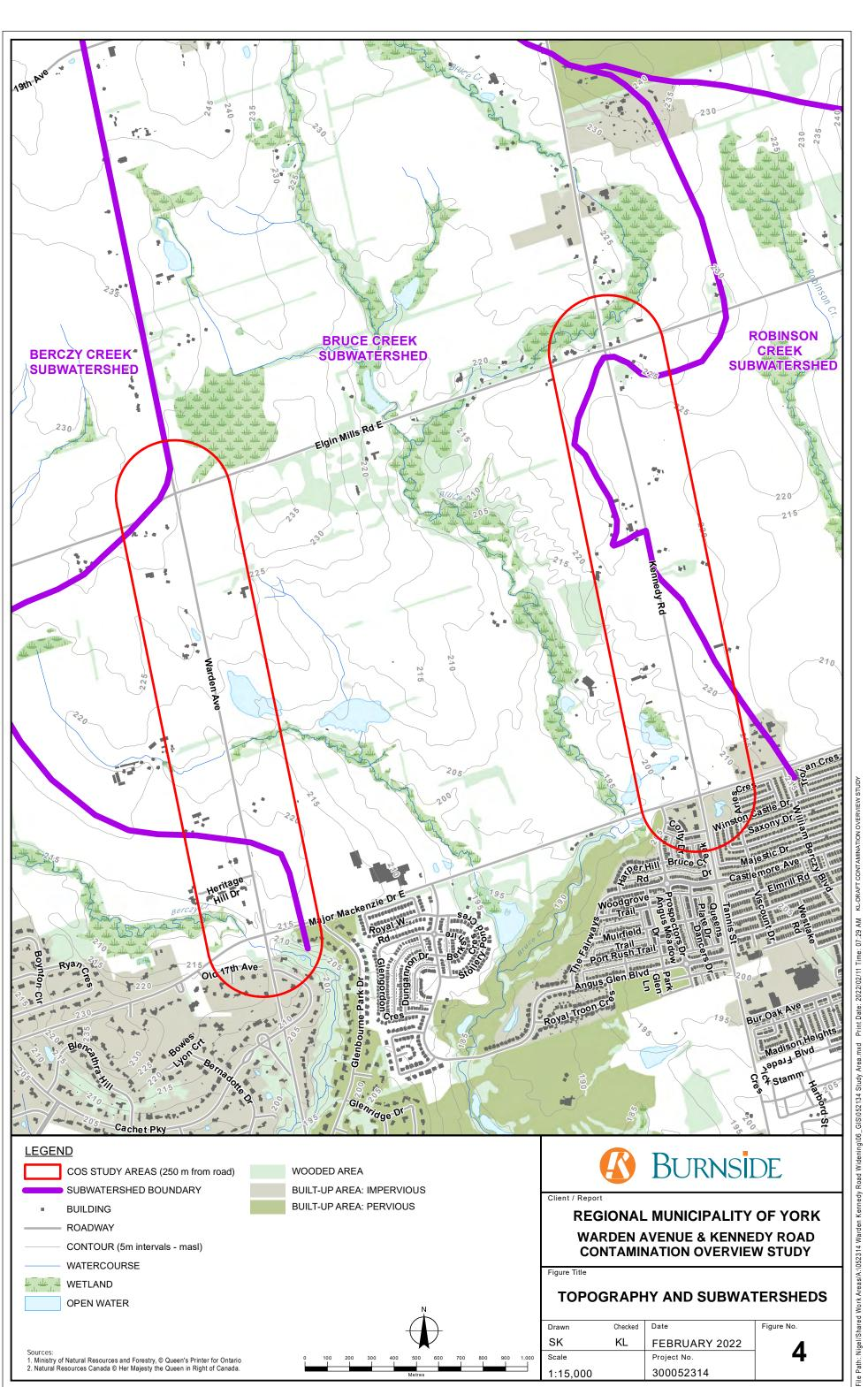
1:15,000

Date

Project No.

300052314

FEBRUARY 2022






Study Area

- Well Status:
 - Water Supply
 - **Observation Wells**
 - Monitoring and Test Hole
 - Test Hole
 - Abandoned-Supply
 - Abandoned-Other Abandoned-Quality
 - Unknown

Ministry of Natural Resources and Forestry, © Queen's Printer for Ontario
 Natural Resources Canada © Her Majesty the Queen in Right of Canada.





Client / Report

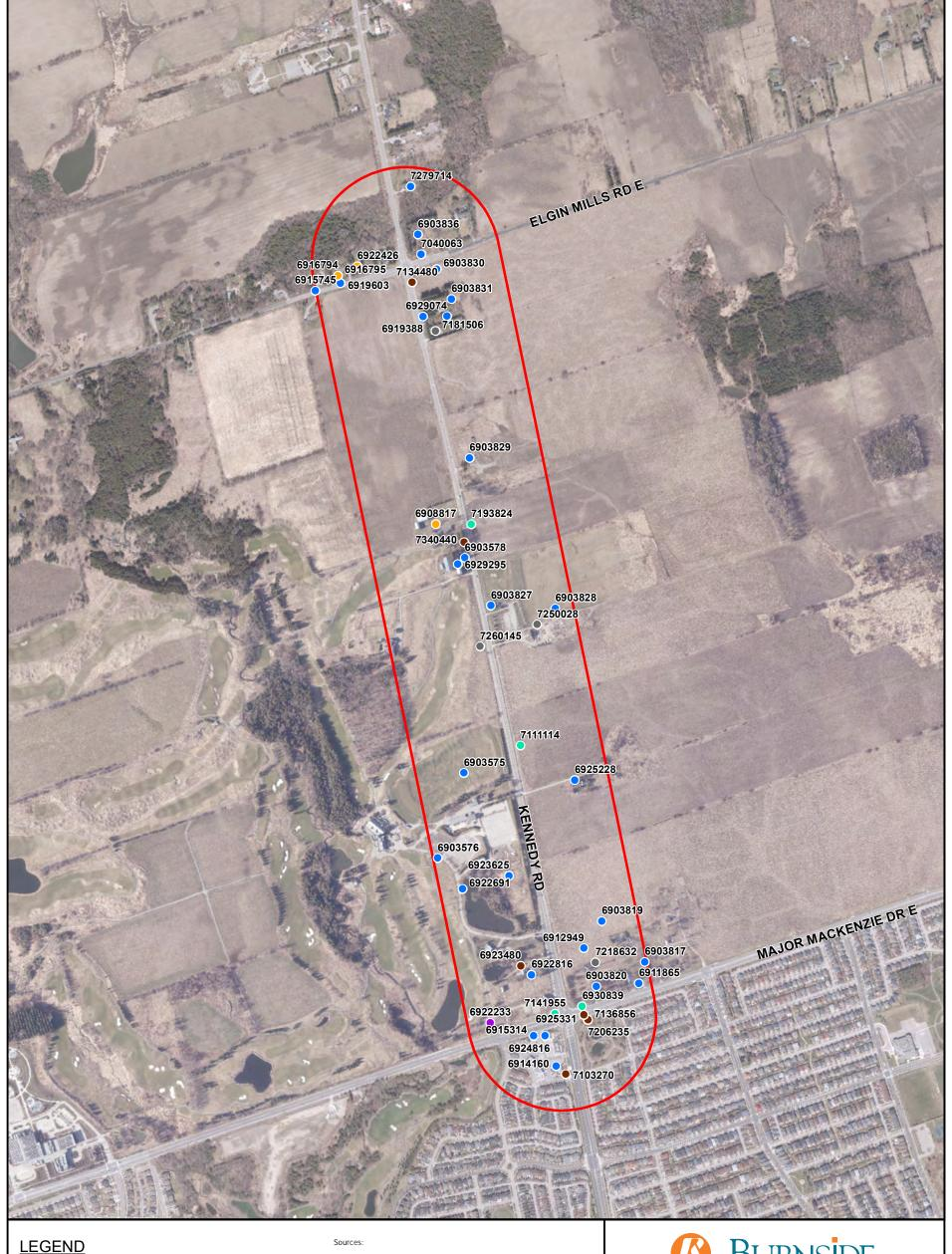
REGIONAL MUNICIPALITY OF YORK WARDEN AVENUE & KENNEDY ROAD CONTAMINATION OVERVIEW STUDY

MECP WATER WELL RECORDS (WARDEN AVENUE)

Drawn	Checked	Date	Figu
SK	KL	MAY 2022	
Scale		Project No.	
1:10,000		300052314	

Study.mxd Print Date: 2022/05/11 Time: 09:07 AM File Path: Nigel/Shared Work Areas/A:\052314 Warden Kennedy Road Widening\06_GIS\052314 Warden Contamina

5

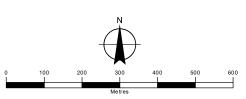


Study Area

Well Status:

- Water Supply
- **Observation Wells**
- Test Hole
- Abandoned-Supply
- Abandoned-Other
- Unknown

Ministry of Natural Resources and Forestry, © Queen's Printer for Ontario
 Natural Resources Canada © Her Majesty the Queen in Right of Canada.





Client / Report

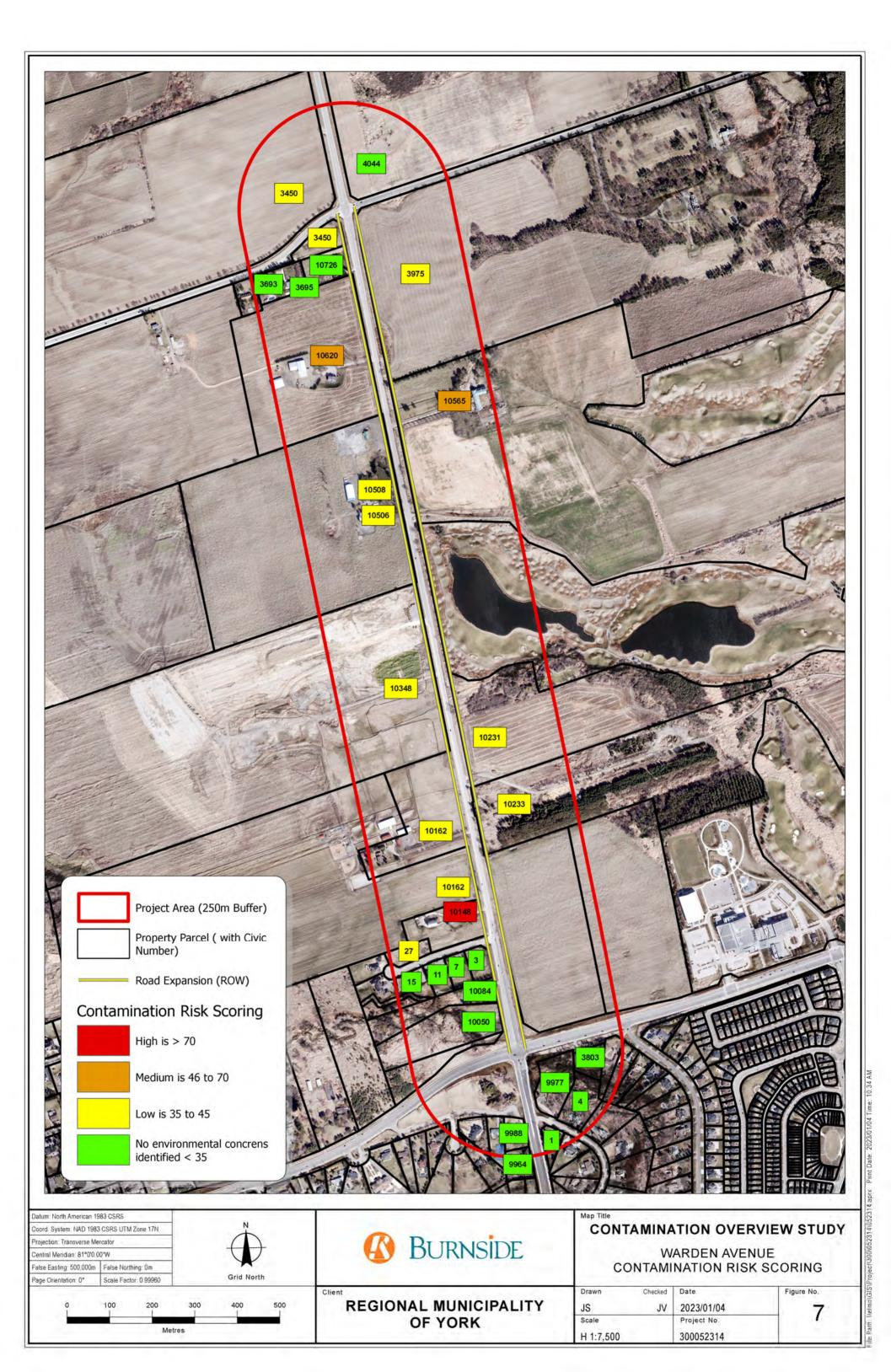
REGIONAL MUNICIPALITY OF YORK WARDEN AVENUE & KENNEDY ROAD CONTAMINATION OVERVIEW STUDY

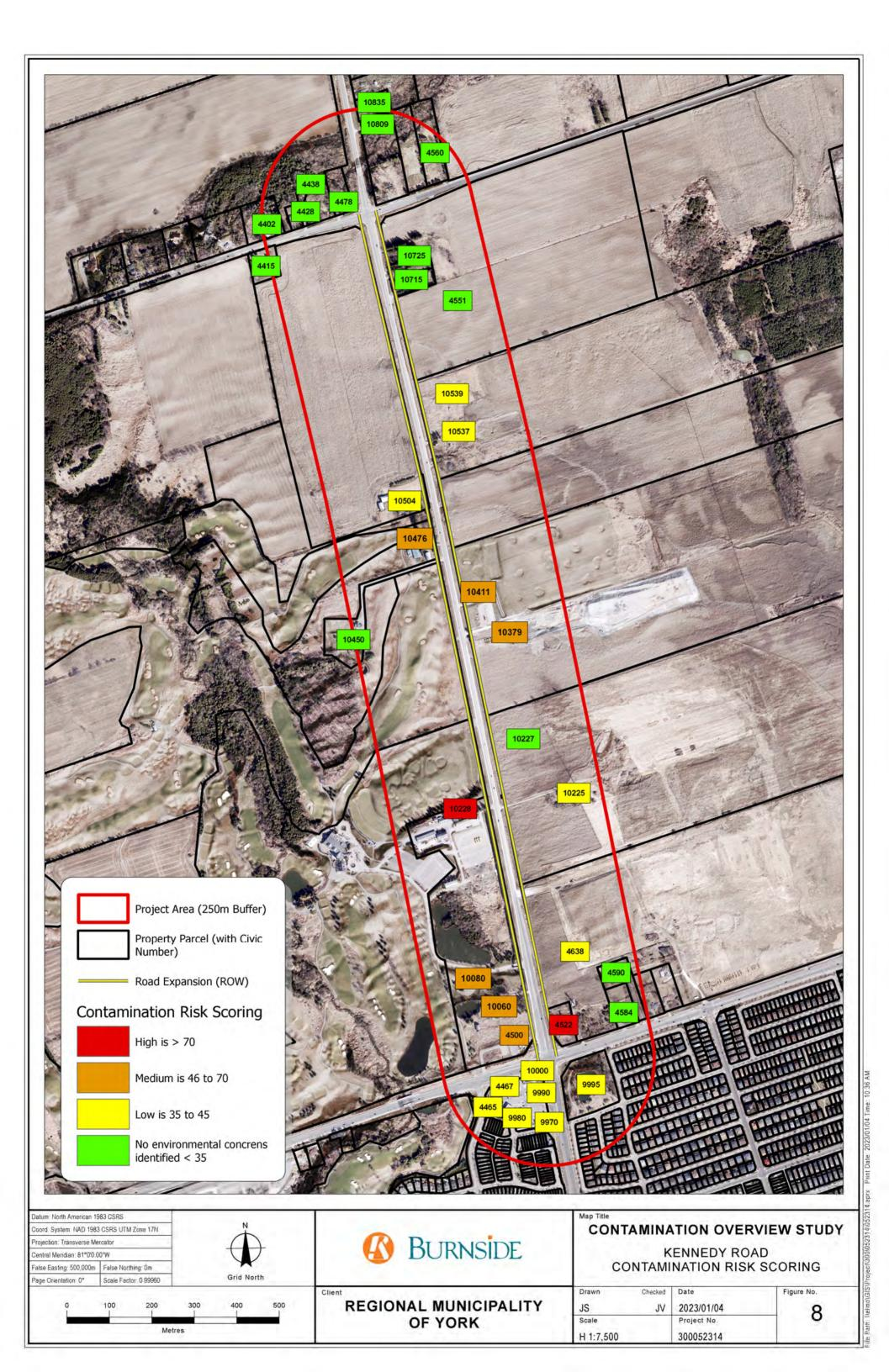
MECP WATER WELL RECORDS (KENNEDY ROAD)

Drawn	Checked	Date
SK	KL	MAY 2022
Scale		Project No.
1:10,000		300052314

6

ation Study.mxd Print Date: 2022/05/11 Time: 09:23 AM File Path: Nigel/Shared Work Areas/A:\052314 Warden Kennedy Road Widening\06_GIS\052314 Kennedy Contam







Appendix A

Property Information Tables

A1-A. Property Information for Parcels (Sites) in the Warden Avenue Study Area

Site Address	Property Use	Description	PIN	ROLL	On-Site PCA (Y/N)	On-Site PCA Type - High or Low Risk	Adjacent to High Risk PCA (Y/N)	On-Site Waste Generator	Adjacent to Upgradient Waste Generator (Y/N)	On-Site Spill (Y/N)	Adjacent to Upgradient Spill (Y/N)
3803 MAJOR MACKENZIE DR EAST	Residential	House	030570004	193602014480500	N	n/a	N	N	N	N	N
1 CACHET PARKWAY	Residential	House	030570108	193602014454600	N	n/a	N	N	N	N	N
4 CACHET PARKWAY	Residential	House	030570043	193602014456600	N	n/a	N	N	N	N	N
3 HERITAGE HILL DRIVE	Residential	House	030530117	193602016014410	N	n/a	N	N	N	N	N
7 HERITAGE HILL DRIVE	Residential	House	030530118	193602016014420	N	n/a	N	N	N	N	N
11 HERITAGE HILL DRIVE	Residential	House	030530119	193602016014430	N	n/a	N	N	N	N	N
15 HERITAGE HILL DRIVE	Residential	House	030530120	193602016014440	N	n/a	N	N	N	N	N
27 HERITAGE HILL DRIVE	Residential	House	030530123	193602016014470	N	n/a	Y	N	N	N	N
9964 WARDEN AVENUE	Residential	House	030500073	193602013865800	N	n/a	N	N	N	N	N
9977 WARDEN AVENUE	Residential	House	030570057	193602014453000	N	n/a	N	N	N	N	N
9988 WARDEN AVENUE	Residential	House	030500074	193602013865600	N	n/a	N	N	N	N	N
10050 WARDEN AVENUE	Residential	House	030530112	193602016014200	N	n/a	N	N	N	N	N
10084 WARDEN AVENUE	Residential	House	030530113	193602016014300	N	n/a	N	N	N	N	N
10148 WARDEN AVENUE	Residential / Commercial	House and Business	030530173	193602016014500	Y	High (PCA 28)	N	N	N	N	N
10162 WARDEN AVENUE	Agricultural	Farmland		193602016016007	Y	Low (PCA 40)	Y	N	N	N	N
10206 WARDEN AVENUE	Residential / Agricultural	House and Farmland	030530171	193602016015200	Y	Low (PCA 40)	N	N	N	N	N
10231 WARDEN AVENUE	Agricultural	Farmland		193602016024001	Y	Low (PCA 40)	N	N	N	N	N
10233 WARDEN AVENUE	Agricultural	Farmland		193602016024001	Y	Low (PCA 40)	N	N	N	N	N
10348 WARDEN AVENUE	Residential	under development	030531515	193602016016006	Y	Low (PCA 40)	N	N	N	N	N
10506 WARDEN AVENUE	Residential / Agricultural	House and Farmland	030531745	193602016017000	Y	Low (PCA 40)	N	N	N	N	N
10508 WARDEN AVENUE	Residential / Agricultural	House and Farmland		193602016017000	Y	Low (PCA 40)	N	N	Y	N	N
10565 WARDEN AVENUE	Residential / Commercial / Agricultural	House, Business, and Farmland		193602016020000	Y	Low (PCA 40)	N	N	N	N	N
10620 WARDEN AVENUE	Residential / Commercial / Agricultural	House, Business, and Farmland	030530183	193602016018000	Y	Low (PCA 40)	N	Υ	N	N	N
10620 WARDEN AVENUE	Residential / Commercial / Agricultural	House, Business, and Farmland	030531521	193602016041500	Y	Low (PCA 40)	N	N	N	N	N
10726 WARDEN AVENUE	Residential	House	030530161	193602016043500	N	n/a	N	N	N	N	N
3450 ELGIN MILLS RD E	Agricultural	Farmland	030550008	193602016049000	Y	Low (PCA 40)	N	N	N	N	N
3693 ELGIN MILLS RD E	Residential	House	030530160	193602016043000	N	n/a	N	N	N	N	N
3695 ELGIN MILLS RD E	Residential	House	030530160	193602016043000	N	n/a	N	N	N	N	N
3975 ELGIN MILLS RD E	Residential	House		193602016044030	Y	Low (PCA 40)	N	N	N	N	N
4044 ELGIN MILLS RD E	Agricultural	Farmland	030560052	193602016050500	Y	Low (PCA 40)	N	N	N	N	N

Address	3803 MAJOR MACKENZIE DR E	
Property Roll Number	1936020144805000000	
Zoning Bylaw	BY-LAW 304-87 as amended	
Zoning Designation	RRE O1	
Official Plan Designation	Residential Estate Greenway	
Site Plan Control	No	
Federal Airport	Subject property is NOT located within the Federal Airport Zoning Order	
Oak Ridges Moraine	Subject property is NOT located within the Oak Ridges Moraine	
Provincial Greenbelt	Subject property is NOT located within the Provincial Greenbelt	\Box
Toronto Region Conservation Authority	Subject property is located with the TRCA Screening Zone	
Highly Vunerable Aquifers	Yes	
Well Head Protection Area Water Quantity	No	
Markham Register of Property of Cultural Heritage Value or Interest	No	
Ministry of Transportation	Subject property is NOT located within the MTO Screening Zone	
Development District	West	
Ward	6	
Assumption Status of Subdivision	Assumed	

For a thorough interpretation of any proposed use or development standard, please perform a zoning search. A non-refundable fee of \$50 applies to each zoning search and search results will be provided within 10 business days. To locate the property on a map please click on the 'locate property on zoning map' link below.

Address	1 CACHET PKY	
Property Roll Number	1936020144546000000	
Zoning Bylaw	BY-LAW 304-87 as amended	
Zoning Designation	RRE	
Official Plan Designation	Residential Estate	
Site Plan Control	No	
Federal Airport	Subject property is NOT located within the Federal Airport Zoning Order	
Oak Ridges Moraine	Subject property is NOT located within the Oak Ridges Moraine	
Provincial Greenbelt	Subject property is NOT located within the Provincial Greenbelt	
Toronto Region Conservation Authority	Subject property is NOT located within the TRCA Screening Zone	
Highly Vunerable Aquifers	Yes	
Well Head Protection Area Water Quantity	No	
Markham Register of Property of Cultural Heritage Value or Interest	No	
Ministry of Transportation	Subject property is NOT located within the MTO Screening Zone	
Development District	West	
Ward	6	
Assumption Status of Subdivision	Assumed	

Address	4 CACHET PKY	
Property Roll Number	1936020144566000000	
Zoning Bylaw	BY-LAW 304-87 as amended	
Zoning Designation	RRE O1	
Official Plan Designation	Residential Estate Greenway	
Site Plan Control	No	
Federal Airport	Subject property is NOT located within the Federal Airport Zoning Order	
Oak Ridges Moraine	Subject property is NOT located within the Oak Ridges Moraine	
Provincial Greenbelt	Subject property is NOT located within the Provincial Greenbelt	
Toronto Region Conservation Authority	Subject property is located with the TRCA Screening Zone	
Highly Vunerable Aquifers	Yes	
Well Head Protection Area Water Quantity	No	
Markham Register of Property of Cultural Heritage Value or Interest	No	
Ministry of Transportation	Subject property is NOT located within the MTO Screening Zone	
Development District	West	
Ward	6	
Assumption Status of Subdivision	Assumed	

For a thorough interpretation of any proposed use or development standard, please perform a zoning search. A non-refundable fee of \$50 applies to each zoning search and search results will be provided within 10 business days. To locate the property on a map please click on the 'locate property on zoning map' link below.

Address	3 HERITAGE HILL DR	
Property Roll Number	1936020160144100000	
Zoning Bylaw	BY-LAW 304-87 as amended	
Zoning Designation	RRE	
Official Plan Designation	Residential Estate	
Site Plan Control	No	
Federal Airport	Subject property is NOT located within the Federal Airport Zoning Order	
Oak Ridges Moraine	Subject property is NOT located within the Oak Ridges Moraine	
Provincial Greenbelt	Subject property is located with the Provincial Greenbelt	
Toronto Region Conservation Authority	Subject property is NOT located within the TRCA Screening Zone	
Highly Vunerable Aquifers	Yes	
Well Head Protection Area Water Quantity	No	
Markham Register of Property of Cultural Heritage Value or Interest	No	
Ministry of Transportation	Subject property is NOT located within the MTO Screening Zone	
Development District	West	
Ward	2	
Assumption Status of Subdivision	Accepted	

For a thorough interpretation of any proposed use or development standard, please perform a zoning search. A non-refundable fee of \$50 applies to each zoning search and search results will be provided within 10 business days. To locate the property on a map please click on the 'locate property on zoning map' link below.

Address	7 HERITAGE HILL DR
Property Roll Number	1936020160144200000
Zoning Bylaw	BY-LAW 304-87 as amended
Zoning Designation	RRE
Official Plan Designation	Residential Estate
Site Plan Control	No
Federal Airport	Subject property is NOT located within the Federal Airport Zoning Order
Oak Ridges Moraine	Subject property is NOT located within the Oak Ridges Moraine
Provincial Greenbelt	Subject property is located with the Provincial Greenbelt
Toronto Region Conservation Authority	Subject property is located with the TRCA Screening Zone
Highly Vunerable Aquifers	Yes
Well Head Protection Area Water Quantity	No
Markham Register of Property of Cultural Heritage Value or Interest	No
Ministry of Transportation	Subject property is NOT located within the MTO Screening Zone
Development District	West
Ward	2
Assumption Status of Subdivision	Accepted

For a thorough interpretation of any proposed use or development standard, please perform a zoning search. A non-refundable fee of \$50 applies to each zoning search and search results will be provided within 10 business days. To locate the property on a map please click on the 'locate property on zoning map' link below.

Address	11 HERITAGE HILL DR	
Property Roll Number	1936020160144300000	
Zoning Bylaw	BY-LAW 304-87 as amended	
Zoning Designation	RRE	
Official Plan Designation	Residential Estate	
Site Plan Control	No	
Federal Airport	Subject property is NOT located within the Federal Airport Zoning Order	
Oak Ridges Moraine	Subject property is NOT located within the Oak Ridges Moraine	
Provincial Greenbelt	Subject property is located with the Provincial Greenbelt	
Toronto Region Conservation Authority	Subject property is located with the TRCA Screening Zone	
Highly Vunerable Aquifers	Yes	
Well Head Protection Area Water Quantity	No	
Markham Register of Property of Cultural Heritage Value or Interest	No	
Ministry of Transportation	Subject property is NOT located within the MTO Screening Zone	
Development District	West	
Ward	2	
Assumption Status of Subdivision	Accepted	

For a thorough interpretation of any proposed use or development standard, please perform a zoning search. A non-refundable fee of \$50 applies to each zoning search and search results will be provided within 10 business days. To locate the property on a map please click on the 'locate property on zoning map' link below.

Address	15 HERITAGE HILL DR	
Property Roll Number	1936020160144400000	
Zoning Bylaw	BY-LAW 304-87 as amended	
Zoning Designation	RRE	
Official Plan Designation	Residential Estate	
Site Plan Control	No	
Federal Airport	Subject property is NOT located within the Federal Airport Zoning Order	
Oak Ridges Moraine	Subject property is NOT located within the Oak Ridges Moraine	
Provincial Greenbelt	Subject property is located with the Provincial Greenbelt	
Toronto Region Conservation Authority	Subject property is located with the TRCA Screening Zone	
Highly Vunerable Aquifers	Yes	
Well Head Protection Area Water Quantity	No	
Markham Register of Property of Cultural Heritage Value or Interest	No	
Ministry of Transportation	Subject property is NOT located within the MTO Screening Zone	
Development District	West	
Ward	2	
Assumption Status of Subdivision	Accepted	

For a thorough interpretation of any proposed use or development standard, please perform a zoning search. A non-refundable fee of \$50 applies to each zoning search and search results will be provided within 10 business days. To locate the property on a map please click on the 'locate property on zoning map' link below.

Address	27 HERITAGE HILL DR	
Property Roll Number	1936020160144700000	
Zoning Bylaw	BY-LAW 304-87 as amended	
Zoning Designation	RRE	
Official Plan Designation	Residential Estate	
Site Plan Control	No	
Federal Airport	Subject property is NOT located within the Federal Airport Zoning Order	
Oak Ridges Moraine	Subject property is NOT located within the Oak Ridges Moraine	
Provincial Greenbelt	Subject property is NOT located within the Provincial Greenbelt	
Toronto Region Conservation Authority	Subject property is located with the TRCA Screening Zone	
Highly Vunerable Aquifers	No	
Well Head Protection Area Water Quantity	No	
Markham Register of Property of Cultural Heritage Value or Interest	No	
Ministry of Transportation	Subject property is NOT located within the MTO Screening Zone	
Development District	West	
Ward	2	
Assumption Status of Subdivision	Accepted	

For a thorough interpretation of any proposed use or development standard, please perform a zoning search. A non-refundable fee of \$50 applies to each zoning search and search results will be provided within 10 business days. To locate the property on a map please click on the 'locate property on zoning map' link below.

Address	9964 WARDEN AVE	
Property Roll Number	1936020138658000000	
Zoning Bylaw	BY-LAW 304-87 as amended	
Zoning Designation	RRE	
Official Plan Designation	Residential Estate	
Site Plan Control	No	
Federal Airport	Subject property is NOT located within the Federal Airport Zoning Order	
Oak Ridges Moraine	Subject property is NOT located within the Oak Ridges Moraine	
Provincial Greenbelt	Subject property is NOT located within the Provincial Greenbelt	
Toronto Region Conservation Authority	Subject property is NOT located within the TRCA Screening Zone	
Highly Vunerable Aquifers	Yes	
Well Head Protection Area Water Quantity	No	
Markham Register of Property of Cultural Heritage Value or Interest	No	
Ministry of Transportation	Subject property is NOT located within the MTO Screening Zone	
Development District	West	
Ward	2	
Assumption Status of Subdivision	Assumed	

Address	9977 WARDEN AVE	
Property Roll Number	1936020144530000000	
Zoning Bylaw	BY-LAW 304-87 as amended	
Zoning Designation	O1 RRE	
Official Plan Designation	Greenway Residential Estate	
Site Plan Control	No No	
Federal Airport	Subject property is NOT located within the Federal Airport Zoning Order	
Oak Ridges Moraine	Subject property is NOT located within the Oak Ridges Moraine	
Provincial Greenbelt	Subject property is NOT located within the Provincial Greenbelt	
Toronto Region Conservation Authority	Subject property is located with the TRCA Screening Zone	
Highly Vunerable Aquifers	Yes	
Well Head Protection Area Water Quantity	No	
Markham Register of Property of Cultural Heritage Value or Interest	No	
Ministry of Transportation	Subject property is NOT located within the MTO Screening Zone	
Development District	West	
Ward	6	
Assumption Status of Subdivision	Assumed	

For a thorough interpretation of any proposed use or development standard, please perform a zoning search. A non-refundable fee of \$50 applies to each zoning search and search results will be provided within 10 business days. To locate the property on a map please click on the 'locate property on zoning map' link below.

Address	9988 WARDEN AVE
Property Roll Number	1936020138656000000
Zoning Bylaw	BY-LAW 304-87 as amended
Zoning Designation	RRE
Official Plan Designation	Residential Estate
Site Plan Control	No
Federal Airport	Subject property is NOT located within the Federal Airport Zoning Order
Oak Ridges Moraine	Subject property is NOT located within the Oak Ridges Moraine
Provincial Greenbelt	Subject property is NOT located within the Provincial Greenbelt
Toronto Region Conservation Authority	Subject property is NOT located within the TRCA Screening Zone
Highly Vunerable Aquifers	No
Well Head Protection Area Water Quantity	No
Markham Register of Property of Cultural Heritage Value or Interest	No
Ministry of Transportation	Subject property is NOT located within the MTO Screening Zone
Development District	West
Ward	2
Assumption Status of Subdivision	Assumed

Address	10050 WARDEN AVE	
Property Roll Number	1936020160142000000	
Zoning Bylaw	BY-LAW 304-87 as amended	
Zoning Designation	RR2 O1	
Official Plan Designation	Residential Estate Greenway	
Site Plan Control	No	
Federal Airport	Subject property is NOT located within the Federal Airport Zoning Order	
Oak Ridges Moraine	Subject property is NOT located within the Oak Ridges Moraine	
Provincial Greenbelt	Subject property is located with the Provincial Greenbelt	
Toronto Region Conservation Authority	Subject property is located with the TRCA Screening Zone	
Highly Vunerable Aquifers	Yes	
Well Head Protection Area Water Quantity	No	
Markham Register of Property of Cultural Heritage Value or Interest	No	
Ministry of Transportation	Subject property is NOT located within the MTO Screening Zone	
Development District	West	
Ward	2	
Assumption Status of Subdivision		

Address	10084 WARDEN AVE	
Property Roll Number	1936020160143000000	
Zoning Bylaw	BY-LAW 304-87 as amended	
Zoning Designation	RR2 O1	
Official Plan Designation	Greenway Residential Estate	
Site Plan Control	No	
Federal Airport	Subject property is NOT located within the Federal Airport Zoning Order	
Oak Ridges Moraine	Subject property is NOT located within the Oak Ridges Moraine	
Provincial Greenbelt	Subject property is located with the Provincial Greenbelt	
Toronto Region Conservation Authority	Subject property is located with the TRCA Screening Zone	
Highly Vunerable Aquifers	Yes	
Well Head Protection Area Water Quantity	No	
Markham Register of Property of Cultural Heritage Value or Interest	No	
Ministry of Transportation	Subject property is NOT located within the MTO Screening Zone	
Development District	West	_
Ward	2	
Assumption Status of Subdivision		

Address	10148 WARDEN AVE	
Property Roll Number	1936020160145000000	
Zoning Bylaw	BY-LAW 304-87 as amended	
Zoning Designation	RR1 A1	
Official Plan Designation	Residential Estate Future Neighbourhood Area	
Site Plan Control	No	
Federal Airport	Subject property is NOT located within the Federal Airport Zoning Order	
Oak Ridges Moraine	Subject property is NOT located within the Oak Ridges Moraine	
Provincial Greenbelt	Subject property is NOT located within the Provincial Greenbelt	
Toronto Region Conservation Authority	Subject property is NOT located within the TRCA Screening Zone	
Highly Vunerable Aquifers	Yes	
Well Head Protection Area Water Quantity	No	
Markham Register of Property of Cultural Heritage Value or Interest	Yes	
Ministry of Transportation	Subject property is NOT located within the MTO Screening Zone	
Development District	West	_
Ward	2	_
Assumption Status of Subdivision		

Address	10162 WARDEN AVE	
Property Roll Number	1936020160160070000	
Zoning Bylaw	BY-LAW 304-87 as amended	
Zoning Designation	RRE A1 RR2 RR1 O1 INST RR4	
Official Plan Designation	Residential Estate Greenway Future Neighbourhood Area	
Site Plan Control	No	
Federal Airport	Subject property is NOT located within the Federal Airport Zoning Order	
Oak Ridges Moraine	Subject property is NOT located within the Oak Ridges Moraine	
Provincial Greenbelt	Subject property is located with the Provincial Greenbelt	
Toronto Region Conservation Authority	Subject property is located with the TRCA Screening Zone	
Highly Vunerable Aquifers	Yes	
Well Head Protection Area Water Quantity	No	
Markham Register of Property of Cultural Heritage Value or Interest	No	
Ministry of Transportation	Subject property is NOT located within the MTO Screening Zone	
Development District	West	
Ward	2	

For a thorough interpretation of any proposed use or development standard, please perform a zoning search. A non-refundable fee of \$50 applies to each zoning search and search results will be provided within 10 business days. To locate the property on a map please click on the 'locate property on zoning map' link below.

10206 WARDEN AVE	
1936020160152000000	
BY-LAW 304-87 as amended	
RR4	
Future Neighbourhood Area	
No	
Subject property is NOT located within the Federal Airport Zoning Order	
Subject property is NOT located within the Oak Ridges Moraine	
Subject property is NOT located within the Provincial Greenbelt	
Subject property is located with the TRCA Screening Zone	
No	
No	
No	
Subject property is NOT located within the MTO Screening Zone	
North	
2	
	1936020160152000000 BY-LAW 304-87 as amended RR4 Future Neighbourhood Area No Subject property is NOT located within the Federal Airport Zoning Order Subject property is NOT located within the Oak Ridges Moraine Subject property is NOT located within the Provincial Greenbelt Subject property is located with the TRCA Screening Zone No No No No No Subject property is NOT located within the MTO Screening Zone No

Address	10231 WARDEN AVE	
Property Roll Number	1936020160240010000	
Zoning Bylaw	BY-LAW 304-87 as amended	
Zoning Designation	A1 CR O1	
Official Plan Designation	Greenway Future Neighbourhood Area	
Site Plan Control	No	
Federal Airport	Subject property is NOT located within the Federal Airport Zoning Order	
Oak Ridges Moraine	Subject property is NOT located within the Oak Ridges Moraine	
Provincial Greenbelt	Subject property is located with the Provincial Greenbelt	
Toronto Region Conservation Authority	Subject property is located with the TRCA Screening Zone	
Highly Vunerable Aquifers	Yes	
Well Head Protection Area Water Quantity	No	
Markham Register of Property of Cultural Heritage Value or Interest	No	
Ministry of Transportation	Subject property is NOT located within the MTO Screening Zone	
Development District	North	_
Ward	6	
Assumption Status of Subdivision		

Address	10233 WARDEN AVE	
Property Roll Number	1936020160240010000	
Zoning Bylaw	BY-LAW 304-87 as amended	
Zoning Designation	A1 CR O1	
Official Plan Designation	Greenway Future Neighbourhood Area	
Site Plan Control	No	
Federal Airport	Subject property is NOT located within the Federal Airport Zoning Order	
Oak Ridges Moraine	Subject property is NOT located within the Oak Ridges Moraine	
Provincial Greenbelt	Subject property is located with the Provincial Greenbelt	
Toronto Region Conservation Authority	Subject property is located with the TRCA Screening Zone	
Highly Vunerable Aquifers	Yes	
Well Head Protection Area Water Quantity	No	
Markham Register of Property of Cultural Heritage Value or Interest	No	
Ministry of Transportation	Subject property is NOT located within the MTO Screening Zone	
Development District	North	
Ward	6	
Assumption Status of Subdivision		

Address	10348 WARDEN AVE
Property Roll Number	1936020160160060000
Zoning Bylaw	BY-LAW 177-96 as amended
	BY-LAW 304-87 as amended
Zoning Designation	R2-S*648
	OS2
	OS1
	R2-LA*650
	R3*651
	R2-LA*640
	R2-S*653
	CA2*649
	R2-S*652
	A1
Official Plan Designation	Greenway
	Future Neighbourhood Area
Site Plan Control	No
Federal Airport	Subject property is NOT located within the Federal Airport Zoning Order
Oak Ridges Moraine	Subject property is NOT located within the Oak Ridges Moraine
Provincial Greenbelt	Subject property is NOT located within the Provincial Greenbelt
Toronto Region	Subject property is located with the TRCA Screening Zone
Conservation Authority	
Highly Vunerable	Yes
Aquifers	
Well Head Protection	Yes
Area Water Quantity	
Markham Register of	No
Property of Cultural	
Heritage Value or	
Interest	
Ministry of	Subject property is NOT located within the MTO Screening Zone
Transportation	* ' ' '

For a thorough interpretation of any proposed use or development standard, please perform a zoning search. A non-refundable fee of \$50 applies to each zoning search and search results will be provided within 10 business days. To locate the property on a map please click on the 'locate property on zoning map' link below.

Address	10506 WARDEN AVE	
Property Roll Number	1936020160170000000	
Zoning Bylaw	BY-LAW 304-87 as amended	
Zoning Designation	A1	
Official Plan Designation	Future Neighbourhood Area	
Site Plan Control	No	
Federal Airport	Subject property is NOT located within the Federal Airport Zoning Order	
Oak Ridges Moraine	Subject property is NOT located within the Oak Ridges Moraine	
Provincial Greenbelt	Subject property is NOT located within the Provincial Greenbelt	
Toronto Region Conservation Authority	Subject property is NOT located within the TRCA Screening Zone	
Highly Vunerable Aquifers	Yes	
Well Head Protection Area Water Quantity	Yes	
Markham Register of Property of Cultural Heritage Value or Interest	Yes	
Ministry of Transportation	Subject property is NOT located within the MTO Screening Zone	
Development District	North	
Ward	2	
Assumption Status of Subdivision		

For a thorough interpretation of any proposed use or development standard, please perform a zoning search. A non-refundable fee of \$50 applies to each zoning search and search results will be provided within 10 business days. To locate the property on a map please click on the 'locate property on zoning map' link below.

10508 WARDEN AVE	
1936020160170000000	
BY-LAW 304-87 as amended	
A1	
Future Neighbourhood Area	
No	
Subject property is NOT located within the Federal Airport Zoning Order	
Subject property is NOT located within the Oak Ridges Moraine	
Subject property is NOT located within the Provincial Greenbelt	
Subject property is NOT located within the TRCA Screening Zone	
Yes	
Yes	
Yes	
Subject property is NOT located within the MTO Screening Zone	
North	
2	
	1936020160170000000 BY-LAW 304-87 as amended A1 Future Neighbourhood Area No Subject property is NOT located within the Federal Airport Zoning Order Subject property is NOT located within the Oak Ridges Moraine Subject property is NOT located within the Provincial Greenbelt Subject property is NOT located within the TRCA Screening Zone Yes Yes Subject property is NOT located within the MTO Screening Zone North

Address	10565 WARDEN AVE	
Property Roll Number	193602016020000000	
Zoning Bylaw	BY-LAW 304-87 as amended	
Zoning Designation	A1 CR O1	
Official Plan Designation	Greenway Future Neighbourhood Area	
Site Plan Control	No	
Federal Airport	Subject property is NOT located within the Federal Airport Zoning Order	
Oak Ridges Moraine	Subject property is NOT located within the Oak Ridges Moraine	
Provincial Greenbelt	Subject property is located with the Provincial Greenbelt	
Toronto Region Conservation Authority	Subject property is located with the TRCA Screening Zone	
Highly Vunerable Aquifers	Yes	
Well Head Protection Area Water Quantity	Yes	
Markham Register of Property of Cultural Heritage Value or Interest	No	
Ministry of Transportation	Subject property is NOT located within the MTO Screening Zone	
Development District	North	_
Ward	6	
Assumption Status of Subdivision		

For a thorough interpretation of any proposed use or development standard, please perform a zoning search. A non-refundable fee of \$50 applies to each zoning search and search results will be provided within 10 business days. To locate the property on a map please click on the 'locate property on zoning map' link below.

Address	10620 WARDEN AVE
Property Roll Number	1936020160180000000
Zoning Bylaw	BY-LAW 304-87 as amended
Zoning Designation	A1
Official Plan Designation	Future Neighbourhood Area
Site Plan Control	No No
Federal Airport	Subject property is NOT located within the Federal Airport Zoning Order
Oak Ridges Moraine	Subject property is NOT located within the Oak Ridges Moraine
Provincial Greenbelt	Subject property is NOT located within the Provincial Greenbelt
Toronto Region Conservation Authority	Subject property is NOT located within the TRCA Screening Zone
Highly Vunerable Aquifers	No
Well Head Protection Area Water Quantity	Yes
Markham Register of Property of Cultural Heritage Value or Interest	No No
Ministry of Transportation	Subject property is NOT located within the MTO Screening Zone
Development District	North
Ward	2
Assumption Status of Subdivision	

For a thorough interpretation of any proposed use or development standard, please perform a zoning search. A non-refundable fee of \$50 applies to each zoning search and search results will be provided within 10 business days. To locate the property on a map please click on the 'locate property on zoning map' link below.

Address	10726 WARDEN AVE	
Property Roll Number	1936020160435000000	
Zoning Bylaw	BY-LAW 304-87 as amended	
Zoning Designation	RR2	
Official Plan Designation	Future Neighbourhood Area	
Site Plan Control	No	
Federal Airport	Subject property is NOT located within the Federal Airport Zoning Order	
Oak Ridges Moraine	Subject property is NOT located within the Oak Ridges Moraine	
Provincial Greenbelt	Subject property is NOT located within the Provincial Greenbelt	
Toronto Region Conservation Authority	Subject property is NOT located within the TRCA Screening Zone	
Highly Vunerable Aquifers	No	
Well Head Protection Area Water Quantity	Yes	
Markham Register of Property of Cultural Heritage Value or Interest	Nο	
Ministry of Transportation	Subject property is NOT located within the MTO Screening Zone	
Development District	North	
Ward	2	
Assumption Status of Subdivision		

Address	3450 ELGIN MILLS RD E	
Property Roll Number	193602016049000000	\dashv
Zoning Bylaw	BY-LAW 304-87 as amended	\neg
Zoning Designation	A1 O1	
Official Plan Designation	Future Employment Area Greenway	
Site Plan Control	No	
Federal Airport	Subject property is NOT located within the Federal Airport Zoning Order	
Oak Ridges Moraine	Subject property is NOT located within the Oak Ridges Moraine	
Provincial Greenbelt	Subject property is located with the Provincial Greenbelt	
Toronto Region Conservation Authority	Subject property is located with the TRCA Screening Zone	
Highly Vunerable Aquifers	Yes	
Well Head Protection Area Water Quantity	Yes	
Markham Register of Property of Cultural Heritage Value or Interest	Yes	
Ministry of Transportation	Subject property is NOT located within the MTO Screening Zone	
Development District	North	
Ward	2	
Assumption Status of Subdivision		

For a thorough interpretation of any proposed use or development standard, please perform a zoning search. A non-refundable fee of \$50 applies to each zoning search and search results will be provided within 10 business days. To locate the property on a map please click on the 'locate property on zoning map' link below.

Address	3693 ELGIN MILLS RD E	
Property Roll Number	1936020160430000000	
Zoning Bylaw	BY-LAW 304-87 as amended	
Zoning Designation	RR2	
Official Plan Designation	Future Neighbourhood Area	
Site Plan Control	No	
Federal Airport	Subject property is NOT located within the Federal Airport Zoning Order	
Oak Ridges Moraine	Subject property is NOT located within the Oak Ridges Moraine	
Provincial Greenbelt	Subject property is NOT located within the Provincial Greenbelt	
Toronto Region Conservation Authority	Subject property is NOT located within the TRCA Screening Zone	
Highly Vunerable Aquifers	No No	
Well Head Protection Area Water Quantity	Yes	
Markham Register of Property of Cultural Heritage Value or Interest	Yes	
Ministry of Transportation	Subject property is NOT located within the MTO Screening Zone	
Development District	North	\neg
Ward	2	
Assumption Status of Subdivision		

I		-
Address	3695 ELGIN MILLS RD E	
Property Roll Number	1936020160430000000	
Zoning Bylaw	BY-LAW 304-87 as amended	
Zoning Designation	RR2	
Official Plan Designation	Future Neighbourhood Area	
Site Plan Control	No	
Federal Airport	Subject property is NOT located within the Federal Airport Zoning Order	
Oak Ridges Moraine	Subject property is NOT located within the Oak Ridges Moraine	
Provincial Greenbelt	Subject property is NOT located within the Provincial Greenbelt	
Toronto Region Conservation Authority	Subject property is NOT located within the TRCA Screening Zone	
Highly Vunerable Aquifers	No	
Well Head Protection Area Water Quantity	Yes	
Markham Register of Property of Cultural Heritage Value or Interest	Yes	
Ministry of Transportation	Subject property is NOT located within the MTO Screening Zone	
Development District	North	
Ward	2	
Assumption Status of Subdivision		

Address	3975 ELGIN MILLS RD E	
Property Roll Number	1936020160440300000	
Zoning Bylaw	BY-LAW 304-87 as amended	_
Zoning Designation	A1 CR O1	
Official Plan Designation	Future Neighbourhood Area Greenway	
Site Plan Control	No	
Federal Airport	Subject property is NOT located within the Federal Airport Zoning Order	
Oak Ridges Moraine	Subject property is NOT located within the Oak Ridges Moraine	
Provincial Greenbelt	Subject property is located with the Provincial Greenbelt	_
Toronto Region Conservation Authority	Subject property is located with the TRCA Screening Zone	
Highly Vunerable Aquifers	Yes	
Well Head Protection Area Water Quantity	Yes	
Markham Register of Property of Cultural Heritage Value or Interest	Yes	
Ministry of Transportation	Subject property is NOT located within the MTO Screening Zone	
Development District	North	
Ward	6	
Assumption Status of Subdivision		

Address	4044 ELGIN MILLS RD E	
Property Roll Number	1936020160505000000	
Zoning Bylaw	BY-LAW 304-87 as amended	
Zoning Designation	A1 O1 RR1	
Official Plan Designation	Countryside Greenway	
Site Plan Control	No	
Federal Airport	Subject property is NOT located within the Federal Airport Zoning Order	
Oak Ridges Moraine	Subject property is NOT located within the Oak Ridges Moraine	
Provincial Greenbelt	Subject property is located with the Provincial Greenbelt	
Toronto Region Conservation Authority	Subject property is located with the TRCA Screening Zone	
Highly Vunerable Aquifers	Yes	
Well Head Protection Area Water Quantity	Yes	
Markham Register of Property of Cultural Heritage Value or Interest	Yes	
Ministry of Transportation	Subject property is NOT located within the MTO Screening Zone	
Development District	West	
Ward	6	
Assumption Status of Subdivision		

A2-A. Property Information for Parcels (Sites) in the Kennedy Road Study Area

Site Address	Property Use	Description	PIN	ROLL	On-Site PCA (Y/N)	On-Site PCA Type - High or Low Risk	Adjacent to High Risk PCA (Y/N)	On-Site Waste Generator	Adjacent to Waste Generator (Y/N)	On-Site Spill (Y/N)	Adjacent to Spill (Y/N)
4465 MAJOR MACKENZIE DRIVE EAST	Commercial	Retail / Wild Wing Restaurant		193602014472700	N	n/a	N	N	N	N	N
4467 MAJOR MACKENZIE DRIVE EAST	Commercial	Retail / Tim Hortons		193602014472700	N	n/a	N	N	N	N	N
4500 MAJOR MACKENZIE DRIVE EAST	Commercial	Kylemore Presentation Centre		193602016026000	N	n/a	Y	N	Y	N	N
4522 MAJOR MACKENZIE DRIVE EAST	Commercial	vacant - former gas station	030560145	193603023457500	Y	High (PCA 28)	N	Y	N	N	N
4584 MAJOR MACKENZIE DRIVE EAST	Residential	House	030560146	193603023458500	N	n/a	N	N	N	N	N
4590 MAJOR MACKENZIE DRIVE EAST	Residential	House	030560147	193603023458600	N	n/a	N	N	N	N	N
4638 MAJOR MACKENZIE DRIVE EAST	Residential / Commercial / Agricultural	House, Farmland, under development	030560441	193603023459000	Y	Low (PCA 40)	Y	N	N	N	N
Colty Drive (Block 62, Plan 65M3468)	Residential	part of residential property	030580864	193602014472702	N	n/a	N	N	N	N	N
9970 KENNEDY RD	Commercial	TD Canada Trust		193602014472700	N	n/a	N	N	N	N	N
9980 KENNEDY RD	Commercial	Pharmacy, Dry Cleaners, Spa, Dentist	030580865	193602014472700	N	n/a	N	N	N	N	N
9990 KENNEDY RD	Commercial	Symposium Restaurant / Nail Salon		193602014472700	N	n/a	N	N	N	N	N
9995 KENNEDY RD	Residential	Stormwater Ponds for subdivision		193603023400300	N	n/a	N	N	N	N	N
10000 KENNEDY RD	Institutional	Angus Glen Montessori / Daycare		193602014472700	N	n/a	N	N	N	N	N
10060 KENNEDY RD	Commercial	part of Angus Glen Golf Club	030560385	193602016025000	N	n/a	Y	N	Y	N	N
10080 KENNEDY RD	Commercial	part of Angus Glen Golf Club	030560070	193602016026000	N	n/a	Y	N	Y	N	N
10080 KENNEDY RD	Commercial	part of Angus Glen Golf Club	030560437	193602016024001	N	n/a	Y	N	Y	N	N
10225 KENNEDY RD	Residential	House and Farmland		193603023520000	Y	Low (PCA 40)	N	N	N	N	N
10227 KENNEDY RD	Agricultural	Farmland		193603023520000	Υ	Low (PCA 40)	N	N	N	N	N
10228 KENNEDY RD	Commercial	part of Angus Glen Golf Club, fuel tanks		193602016026000	Y	High (PCA 28)	N	Y	N	N	N
10379 KENNEDY RD	Residential / Commercial / Agricultural	House, Commercial, under development		193603023535000	Y	Low (PCA 40)	N	N	Y	N	N
10411 KENNEDY RD	Residential / Commercial / Agricultural	House and former golf course		193603023535000	Y	Low (PCA 40)	N	Y	N	N	N
10450 KENNEDY RD	Residential	House	030560416	193602016027500	N	n/a	N	N	N	N	N
10476 KENNEDY RD	Residential / Commercial	House, Barn, part of golf course	030560415	193602016027000	N	n/a	N	N	N	Y	N
10504 KENNEDY RD	Residential	House	030560418	193602016028500	Υ	Low (PCA 40)	N	N	N	N	N
10537 KENNEDY RD	Residential	House	030560452	193603023550000	Υ	Low (PCA 40)	N	N	N	N	N
10539 KENNEDY RD	Residential	under development (formerly House)		193603023550000	Υ	Low (PCA 40)	N	N	N	N	N
10715 KENNEDY RD	Residential	House	030560132	193603023559500	N	n/a	N	N	N	N	N
10725 KENNEDY RD	Residential	House	030560131	193603023560000	N	n/a	N	N	N	N	N
10809 KENNEDY RD	Residential	House	030560108	193603024060500	N	n/a	N	N	N	N	N
10835 KENNEDY RD	Institutional	Cashel Cemetery		193603024060700	N	n/a	N	N	N	N	N
4402 ELGIN MILLS RD E	Residential	House		193602016054000	N	n/a	N	N	N	N	N
4415 ELGIN MILLS RD E	Residential	House	030560183	193602016029000	N	n/a	N	N	N	N	N
4428 ELGIN MILLS RD E	Residential	House	030560059	193602016055000	N	n/a	N	N	N	N	N
4438 ELGIN MILLS RD E	Residential	House	030560060	193602016055500	N	n/a	N	N	N	N	N
4478 ELGIN MILLS RD E	Residential	House	030560061	193602016056000	N	n/a	N	N	N	N	N
4510 ELGIN MILLS RD E	Residential	House (formerly hotel, post office/store)	030560109	193603024000200	N	n/a	N	N	N	N	N
4551 ELGIN MILLS RD E	Agricultural	Farmland	030560442	193603023560500	Υ	Low (PCA 40)	N	N	N	N	N
4560 ELGIN MILLS RD E	Residential	House	030560111	193603024000600	N	n/a	N	N	N	N	N

For a thorough interpretation of any proposed use or development standard, please perform a zoning search. A non-refundable fee of \$50 applies to each zoning search and search results will be provided within 10 business days. To locate the property on a map please click on the 'locate property on zoning map' link below.

Address	4465 MAJOR MACKENZIE DR E
Property Roll Number	1936020144727000000
Zoning Bylaw	BY-LAW 177-96 as amended
Zoning Designation	CA1
Official Plan Designation	Mixed Use Low Rise
Site Plan Control	Yes
Federal Airport	Subject property is NOT located within the Federal Airport Zoning Order
Oak Ridges Moraine	Subject property is NOT located within the Oak Ridges Moraine
Provincial Greenbelt	Subject property is NOT located within the Provincial Greenbelt
Toronto Region Conservation Authority	Subject property is NOT located within the TRCA Screening Zone
Highly Vunerable Aquifers	Yes
Well Head Protection Area Water Quantity	No
Markham Register of Property of Cultural Heritage Value or Interest	Yes
Ministry of Transportation	Subject property is NOT located within the MTO Screening Zone
Development District	West
Ward	6
Assumption Status of Subdivision	Assumed

For a thorough interpretation of any proposed use or development standard, please perform a zoning search. A non-refundable fee of \$50 applies to each zoning search and search results will be provided within 10 business days. To locate the property on a map please click on the 'locate property on zoning map' link below.

Address	4467 MAJOR MACKENZIE DR E
Property Roll Number	1936020144727000000
Zoning Bylaw	BY-LAW 177-96 as amended
Zoning Designation	CA1
Official Plan Designation	Mixed Use Low Rise
Site Plan Control	Yes
Federal Airport	Subject property is NOT located within the Federal Airport Zoning Order
Oak Ridges Moraine	Subject property is NOT located within the Oak Ridges Moraine
Provincial Greenbelt	Subject property is NOT located within the Provincial Greenbelt
Toronto Region Conservation Authority	Subject property is NOT located within the TRCA Screening Zone
Highly Vunerable Aquifers	Yes
Well Head Protection Area Water Quantity	No
Markham Register of Property of Cultural Heritage Value or Interest	Yes
Ministry of Transportation	Subject property is NOT located within the MTO Screening Zone
Development District	West
Ward	6
Assumption Status of Subdivision	Assumed

Address	4500 MAJOR MACKENZIE DR E	
Property Roll Number	1936020160260000000	
Zoning Bylaw	BY-LAW 304-87 as amended	
Zoning Designation	A1 CR O1	
Official Plan Designation	Future Neighbourhood Area Greenway	
Site Plan Control	No	
Federal Airport	Subject property is NOT located within the Federal Airport Zoning Order	
Oak Ridges Moraine	Subject property is NOT located within the Oak Ridges Moraine	
Provincial Greenbelt	Subject property is NOT located within the Provincial Greenbelt	
Toronto Region Conservation Authority	Subject property is located with the TRCA Screening Zone	
Highly Vunerable Aquifers	Yes	
Well Head Protection Area Water Quantity	No	
Markham Register of Property of Cultural Heritage Value or Interest	Yes	
Ministry of Transportation	Subject property is NOT located within the MTO Screening Zone	
Development District	North	
Ward	6	
Assumption Status of Subdivision		

For a thorough interpretation of any proposed use or development standard, please perform a zoning search. A non-refundable fee of \$50 applies to each zoning search and search results will be provided within 10 business days. To locate the property on a map please click on the 'locate property on zoning map' link below.

4522 MAJOR MACKENZIE DR E	
1936030234575000000	
BY-LAW 304-87 as amended	
A1	
Future Neighbourhood Area	
No	
Subject property is NOT located within the Federal Airport Zoning Order	
Subject property is NOT located within the Oak Ridges Moraine	
Subject property is NOT located within the Provincial Greenbelt	
Subject property is NOT located within the TRCA Screening Zone	
Yes	
No	
No	
Subject property is NOT located within the MTO Screening Zone	
North	
6	
	193603023457500000 BY-LAW 304-87 as amended A1 Future Neighbourhood Area No Subject property is NOT located within the Federal Airport Zoning Order Subject property is NOT located within the Oak Ridges Moraine Subject property is NOT located within the Provincial Greenbelt Subject property is NOT located within the TRCA Screening Zone Yes No No No No Subject property is NOT located within the MTO Screening Zone North

For a thorough interpretation of any proposed use or development standard, please perform a zoning search. A non-refundable fee of \$50 applies to each zoning search and search results will be provided within 10 business days. To locate the property on a map please click on the 'locate property on zoning map' link below.

4584 MAJOR MACKENZIE DR E
1936030234585000000
BY-LAW 304-87 as amended
A1
Future Neighbourhood Area
No
Subject property is NOT located within the Federal Airport Zoning Order
Subject property is NOT located within the Oak Ridges Moraine
Subject property is NOT located within the Provincial Greenbelt
Subject property is NOT located within the TRCA Screening Zone
Yes
No
No
Subject property is NOT located within the MTO Screening Zone
North
6

For a thorough interpretation of any proposed use or development standard, please perform a zoning search. A non-refundable fee of \$50 applies to each zoning search and search results will be provided within 10 business days. To locate the property on a map please click on the 'locate property on zoning map' link below.

Address	4590 MAJOR MACKENZIE DR E	
Property Roll Number	1936030234586000000	
Zoning Bylaw	BY-LAW 304-87 as amended	
Zoning Designation	RR1	
Official Plan Designation	Future Neighbourhood Area	
Site Plan Control	No	
Federal Airport	Subject property is NOT located within the Federal Airport Zoning Order	
Oak Ridges Moraine	Subject property is NOT located within the Oak Ridges Moraine	
Provincial Greenbelt	Subject property is NOT located within the Provincial Greenbelt	
Toronto Region Conservation Authority	Subject property is NOT located within the TRCA Screening Zone	
Highly Vunerable Aquifers	Yes	
Well Head Protection Area Water Quantity	No	
Markham Register of Property of Cultural Heritage Value or Interest	Nο	
Ministry of Transportation	Subject property is NOT located within the MTO Screening Zone	
Development District	North	
Ward	6	
Assumption Status of Subdivision		

Address	4638 MAJOR MACKENZIE DR E	
Property Roll Number	1936030234590000000	
Zoning Bylaw	BY-LAW 304-87 as amended	
Zoning Designation	A1	
Official Plan Designation	Future Neighbourhood Area Greenway	
Site Plan Control	No	
Federal Airport	Subject property is NOT located within the Federal Airport Zoning Order	
Oak Ridges Moraine	Subject property is NOT located within the Oak Ridges Moraine	
Provincial Greenbelt	Subject property is located with the Provincial Greenbelt	
Toronto Region Conservation Authority	Subject property is located with the TRCA Screening Zone	
Highly Vunerable Aquifers	Yes	
Well Head Protection Area Water Quantity	No	
Markham Register of Property of Cultural Heritage Value or Interest	Yes	
Ministry of Transportation	Subject property is NOT located within the MTO Screening Zone	
Development District	North	\Box
Ward	6	
Assumption Status of Subdivision		

parcel on south side of Colty Drive

Address	
Property Roll Number	1936020144727020000
Zoning Bylaw	BY-LAW 177-96 as amended
Zoning Designation	OS1
Official Plan Designation	Residential Low Rise
Site Plan Control	No
Federal Airport	Subject property is NOT located within the Federal Airport Zoning Order
Oak Ridges Moraine	Subject property is NOT located within the Oak Ridges Moraine
Provincial Greenbelt	Subject property is NOT located within the Provincial Greenbelt
Toronto Region Conservation Authority	Subject property is NOT located within the TRCA Screening Zone
Highly Vunerable Aquifers	No
Well Head Protection Area Water Quantity	No
Markham Register of Property of Cultural Heritage Value or Interest	No
Ministry of Transportation	Subject property is NOT located within the MTO Screening Zone
Development District	West
Ward	6
Assumption Status of Subdivision	Assumed

For a thorough interpretation of any proposed use or development standard, please perform a zoning search. A non-refundable fee of \$50 applies to each zoning search and search results will be provided within 10 business days. To locate the property on a map please click on the 'locate property on zoning map' link below.

Address	9970 KENNEDY RD
Property Roll Number	1936020144727000000
Zoning Bylaw	BY-LAW 177-96 as amended
Zoning Designation	CA1
Official Plan Designation	Mixed Use Low Rise
Site Plan Control	Yes
Federal Airport	Subject property is NOT located within the Federal Airport Zoning Order
Oak Ridges Moraine	Subject property is NOT located within the Oak Ridges Moraine
Provincial Greenbelt	Subject property is NOT located within the Provincial Greenbelt
Toronto Region Conservation Authority	Subject property is NOT located within the TRCA Screening Zone
Highly Vunerable Aquifers	Yes
Well Head Protection Area Water Quantity	No
Markham Register of Property of Cultural Heritage Value or Interest	Yes
Ministry of Transportation	Subject property is NOT located within the MTO Screening Zone
Development District	West
Ward	6
Assumption Status of Subdivision	Assumed

For a thorough interpretation of any proposed use or development standard, please perform a zoning search. A non-refundable fee of \$50 applies to each zoning search and search results will be provided within 10 business days. To locate the property on a map please click on the 'locate property on zoning map' link below.

Address	9980 KENNEDY RD
Property Roll Number	1936020144727000000
Zoning Bylaw	BY-LAW 177-96 as amended
Zoning Designation	CA1
Official Plan Designation	Mixed Use Low Rise
Site Plan Control	Yes
Federal Airport	Subject property is NOT located within the Federal Airport Zoning Order
Oak Ridges Moraine	Subject property is NOT located within the Oak Ridges Moraine
Provincial Greenbelt	Subject property is NOT located within the Provincial Greenbelt
Toronto Region Conservation Authority	Subject property is NOT located within the TRCA Screening Zone
Highly Vunerable Aquifers	Yes
Well Head Protection Area Water Quantity	No
Markham Register of Property of Cultural Heritage Value or Interest	Yes
Ministry of Transportation	Subject property is NOT located within the MTO Screening Zone
Development District	West
Ward	6
Assumption Status of Subdivision	Assumed

For a thorough interpretation of any proposed use or development standard, please perform a zoning search. A non-refundable fee of \$50 applies to each zoning search and search results will be provided within 10 business days. To locate the property on a map please click on the 'locate property on zoning map' link below.

Address	9990 KENNEDY RD
Property Roll Number	1936020144727000000
Zoning Bylaw	BY-LAW 177-96 as amended
Zoning Designation	CA1
Official Plan Designation	Mixed Use Low Rise
Site Plan Control	Yes
Federal Airport	Subject property is NOT located within the Federal Airport Zoning Order
Oak Ridges Moraine	Subject property is NOT located within the Oak Ridges Moraine
Provincial Greenbelt	Subject property is NOT located within the Provincial Greenbelt
Toronto Region Conservation Authority	Subject property is NOT located within the TRCA Screening Zone
Highly Vunerable Aquifers	Yes
Well Head Protection Area Water Quantity	No
Markham Register of Property of Cultural Heritage Value or Interest	Yes
Ministry of Transportation	Subject property is NOT located within the MTO Screening Zone
Development District	West
Ward	6
Assumption Status of Subdivision	Assumed

For a thorough interpretation of any proposed use or development standard, please perform a zoning search. A non-refundable fee of \$50 applies to each zoning search and search results will be provided within 10 business days. To locate the property on a map please click on the 'locate property on zoning map' link below.

9995 KENNEDY RD
1936030234003000000
BY-LAW 177-96 as amended
OS1
Residential Low Rise
No
Subject property is NOT located within the Federal Airport Zoning Order
Subject property is NOT located within the Oak Ridges Moraine
Subject property is NOT located within the Provincial Greenbelt
Subject property is NOT located within the TRCA Screening Zone
Yes
No
No
Subject property is NOT located within the MTO Screening Zone
West
6
Assumed

For a thorough interpretation of any proposed use or development standard, please perform a zoning search. A non-refundable fee of \$50 applies to each zoning search and search results will be provided within 10 business days. To locate the property on a map please click on the 'locate property on zoning map' link below.

Address	10000 KENNEDY RD
Property Roll Number	1936020144727000000
Zoning Bylaw	BY-LAW 177-96 as amended
Zoning Designation	CA1
Official Plan Designation	Mixed Use Low Rise
Site Plan Control	Yes
Federal Airport	Subject property is NOT located within the Federal Airport Zoning Order
Oak Ridges Moraine	Subject property is NOT located within the Oak Ridges Moraine
Provincial Greenbelt	Subject property is NOT located within the Provincial Greenbelt
Toronto Region Conservation Authority	Subject property is NOT located within the TRCA Screening Zone
Highly Vunerable Aquifers	Yes
Well Head Protection Area Water Quantity	No
Markham Register of Property of Cultural Heritage Value or Interest	Yes
Ministry of Transportation	Subject property is NOT located within the MTO Screening Zone
Development District	West
Ward	6
Assumption Status of Subdivision	Assumed

Address	10060 KENNEDY RD	
Property Roll Number	1936020160260000000	
Zoning Bylaw	BY-LAW 304-87 as amended	
Zoning Designation	A1 CR O1	
Official Plan Designation	Future Neighbourhood Area Greenway	
Site Plan Control	No	
Federal Airport	Subject property is NOT located within the Federal Airport Zoning Order	
Oak Ridges Moraine	Subject property is NOT located within the Oak Ridges Moraine	
Provincial Greenbelt	Subject property is NOT located within the Provincial Greenbelt	
Toronto Region Conservation Authority	Subject property is located with the TRCA Screening Zone	
Highly Vunerable Aquifers	Yes	
Well Head Protection Area Water Quantity	No	
Markham Register of Property of Cultural Heritage Value or Interest	Yes	
Ministry of Transportation	Subject property is NOT located within the MTO Screening Zone	
Development District	North	_
Ward	6	
Assumption Status of Subdivision		

Address	10080 KENNEDY RD	
Property Roll Number	1936020160260000000	\neg
Zoning Bylaw	BY-LAW 304-87 as amended	
Zoning Designation	A1 CR O1	
Official Plan Designation	Future Neighbourhood Area Greenway	
Site Plan Control	No	
Federal Airport	Subject property is NOT located within the Federal Airport Zoning Order	
Oak Ridges Moraine	Subject property is NOT located within the Oak Ridges Moraine	
Provincial Greenbelt	Subject property is NOT located within the Provincial Greenbelt	
Toronto Region Conservation Authority	Subject property is located with the TRCA Screening Zone	
Highly Vunerable Aquifers	Yes	
Well Head Protection Area Water Quantity	No	
Markham Register of Property of Cultural Heritage Value or Interest	Yes	
Ministry of Transportation	Subject property is NOT located within the MTO Screening Zone	
Development District	North	
Ward	6	
Assumption Status of Subdivision		

Address	10225 KENNEDY RD	
Property Roll Number	193603023520000000	
Zoning Bylaw	BY-LAW 304-87 as amended	
Zoning Designation	A1 RR4	
Official Plan Designation	Greenway Future Neighbourhood Area	
Site Plan Control	No	
Federal Airport	Subject property is NOT located within the Federal Airport Zoning Order	
Oak Ridges Moraine	Subject property is NOT located within the Oak Ridges Moraine	
Provincial Greenbelt	Subject property is located with the Provincial Greenbelt	
Toronto Region Conservation Authority	Subject property is located with the TRCA Screening Zone	
Highly Vunerable Aquifers	Yes	
Well Head Protection Area Water Quantity	No	
Markham Register of Property of Cultural Heritage Value or Interest	Yes	
Ministry of Transportation	Subject property is NOT located within the MTO Screening Zone	
Development District	North	_
Ward	6	
Assumption Status of Subdivision		

Address	10227 KENNEDY RD	
Property Roll Number	1936030235200000000	
Zoning Bylaw	BY-LAW 304-87 as amended	
Zoning Designation	A1 RR4	
Official Plan Designation	Greenway Future Neighbourhood Area	
Site Plan Control	No	
Federal Airport	Subject property is NOT located within the Federal Airport Zoning Order	
Oak Ridges Moraine	Subject property is NOT located within the Oak Ridges Moraine	
Provincial Greenbelt	Subject property is located with the Provincial Greenbelt	
Toronto Region Conservation Authority	Subject property is located with the TRCA Screening Zone	
Highly Vunerable Aquifers	Yes	
Well Head Protection Area Water Quantity	No	
Markham Register of Property of Cultural Heritage Value or Interest	Yes	
Ministry of Transportation	Subject property is NOT located within the MTO Screening Zone	
Development District	North	
Ward	6	
Assumption Status of Subdivision		

Address	10228 KENNEDY RD	
Property Roll Number	1936020160260000000	
Zoning Bylaw	BY-LAW 304-87 as amended	
Zoning Designation	A1 CR O1	
Official Plan Designation	Future Neighbourhood Area Greenway	
Site Plan Control	No	
Federal Airport	Subject property is NOT located within the Federal Airport Zoning Order	
Oak Ridges Moraine	Subject property is NOT located within the Oak Ridges Moraine	
Provincial Greenbelt	Subject property is NOT located within the Provincial Greenbelt	
Toronto Region Conservation Authority	Subject property is located with the TRCA Screening Zone	
Highly Vunerable Aquifers	Yes	
Well Head Protection Area Water Quantity	No	
Markham Register of Property of Cultural Heritage Value or Interest	Yes	
Ministry of Transportation	Subject property is NOT located within the MTO Screening Zone	
Development District	North	_
Ward	6	
Assumption Status of Subdivision		

Address	10379 KENNEDY RD	
Property Roll Number	1936030235350000000	
Zoning Bylaw	BY-LAW 304-87 as amended	
Zoning Designation	A1 RR2 RR4	
Official Plan Designation	Greenway Future Neighbourhood Area	
Site Plan Control	No	
Federal Airport	Subject property is NOT located within the Federal Airport Zoning Order	
Oak Ridges Moraine	Subject property is NOT located within the Oak Ridges Moraine	
Provincial Greenbelt	Subject property is located with the Provincial Greenbelt	
Toronto Region Conservation Authority	Subject property is located with the TRCA Screening Zone	
Highly Vunerable Aquifers	Yes	
Well Head Protection Area Water Quantity	No	
Markham Register of Property of Cultural Heritage Value or Interest	Yes	
Ministry of Transportation	Subject property is NOT located within the MTO Screening Zone	
Development District	West	
Ward	6	
Assumption Status of Subdivision		

Address	10411 KENNEDY RD	
Property Roll Number	1936030235350000000	
Zoning Bylaw	BY-LAW 304-87 as amended	
Zoning Designation	A1 RR2 RR4	
Official Plan Designation	Greenway Future Neighbourhood Area	
Site Plan Control	No	
Federal Airport	Subject property is NOT located within the Federal Airport Zoning Order	
Oak Ridges Moraine	Subject property is NOT located within the Oak Ridges Moraine	
Provincial Greenbelt	Subject property is located with the Provincial Greenbelt	
Toronto Region Conservation Authority	Subject property is located with the TRCA Screening Zone	
Highly Vunerable Aquifers	Yes	
Well Head Protection Area Water Quantity	No	
Markham Register of Property of Cultural Heritage Value or Interest	Yes	
Ministry of Transportation	Subject property is NOT located within the MTO Screening Zone	
Development District	West	_
Ward	6	
Assumption Status of Subdivision		

Address	10450 KENNEDY RD
Property Roll Number	1936020160275000000
Zoning Bylaw	BY-LAW 304-87 as amended
Zoning Designation	RR2 CR
Official Plan Designation	Future Neighbourhood Area Greenway
Site Plan Control	No
Federal Airport	Subject property is NOT located within the Federal Airport Zoning Order
Oak Ridges Moraine	Subject property is NOT located within the Oak Ridges Moraine
Provincial Greenbelt	Subject property is located with the Provincial Greenbelt
Toronto Region Conservation Authority	Subject property is NOT located within the TRCA Screening Zone
Highly Vunerable Aquifers	Yes
Well Head Protection Area Water Quantity	No
Markham Register of Property of Cultural Heritage Value or Interest	Yes
Ministry of Transportation	Subject property is NOT located within the MTO Screening Zone
Development District	North
Ward	6
Assumption Status of Subdivision	

Address	10476 KENNEDY RD	
Property Roll Number	1936020160270000000	\neg
Zoning Bylaw	BY-LAW 304-87 as amended	
Zoning Designation	CR O1	
Official Plan Designation	Greenway Future Neighbourhood Area	
Site Plan Control	No	
Federal Airport	Subject property is NOT located within the Federal Airport Zoning Order	
Oak Ridges Moraine	Subject property is NOT located within the Oak Ridges Moraine	
Provincial Greenbelt	Subject property is located with the Provincial Greenbelt	
Toronto Region Conservation Authority	Subject property is located with the TRCA Screening Zone	
Highly Vunerable Aquifers	Yes	
Well Head Protection Area Water Quantity	No	
Markham Register of Property of Cultural Heritage Value or Interest	Yes	
Ministry of Transportation	Subject property is NOT located within the MTO Screening Zone	
Development District	North	
Ward	6	
Assumption Status of Subdivision		

For a thorough interpretation of any proposed use or development standard, please perform a zoning search. A non-refundable fee of \$50 applies to each zoning search and search results will be provided within 10 business days. To locate the property on a map please click on the 'locate property on zoning map' link below.

Address	10504 KENNEDY RD	
Property Roll Number	1936020160285000000	
Zoning Bylaw	BY-LAW 304-87 as amended	
Zoning Designation	A1	
Official Plan Designation	Future Neighbourhood Area	
Site Plan Control	No	
Federal Airport	Subject property is NOT located within the Federal Airport Zoning Order	
Oak Ridges Moraine	Subject property is NOT located within the Oak Ridges Moraine	
Provincial Greenbelt	Subject property is NOT located within the Provincial Greenbelt	
Toronto Region Conservation Authority	Subject property is located with the TRCA Screening Zone	
Highly Vunerable Aquifers	No	
Well Head Protection Area Water Quantity	Yes	
Markham Register of Property of Cultural Heritage Value or Interest	Yes	
Ministry of Transportation	Subject property is NOT located within the MTO Screening Zone	
Development District	North	
Ward	6	
Assumption Status of Subdivision		

Address	10537 KENNEDY RD	
Property Roll Number	1936030235500000000	
Zoning Bylaw	BY-LAW 304-87 as amended	
Zoning Designation	A1	
Official Plan Designation	Future Neighbourhood Area Greenway	
Site Plan Control	No	
Federal Airport	Subject property is NOT located within the Federal Airport Zoning Order	
Oak Ridges Moraine	Subject property is NOT located within the Oak Ridges Moraine	
Provincial Greenbelt	Subject property is located with the Provincial Greenbelt	
Toronto Region Conservation Authority	Subject property is located with the TRCA Screening Zone	
Highly Vunerable Aquifers	Yes	
Well Head Protection Area Water Quantity	No	
Markham Register of Property of Cultural Heritage Value or Interest	Yes	
Ministry of Transportation	Subject property is NOT located within the MTO Screening Zone	
Development District	North	\Box
Ward	6	
Assumption Status of Subdivision		

Address	10539 KENNEDY RD	
Property Roll Number	1936030235500000000	
Zoning Bylaw	BY-LAW 304-87 as amended	
Zoning Designation	A1	
Official Plan Designation	Future Neighbourhood Area Greenway	
Site Plan Control	No	
Federal Airport	Subject property is NOT located within the Federal Airport Zoning Order	
Oak Ridges Moraine	Subject property is NOT located within the Oak Ridges Moraine	
Provincial Greenbelt	Subject property is located with the Provincial Greenbelt	
Toronto Region Conservation Authority	Subject property is located with the TRCA Screening Zone	
Highly Vunerable Aquifers	Yes	
Well Head Protection Area Water Quantity	No	
Markham Register of Property of Cultural Heritage Value or Interest	Yes	
Ministry of Transportation	Subject property is NOT located within the MTO Screening Zone	
Development District	North	\Box
Ward	6	
Assumption Status of Subdivision		

For a thorough interpretation of any proposed use or development standard, please perform a zoning search. A non-refundable fee of \$50 applies to each zoning search and search results will be provided within 10 business days. To locate the property on a map please click on the 'locate property on zoning map' link below.

10715 KENNEDY RD	
1936030235595000000	
BY-LAW 304-87 as amended	
RR1	
Future Neighbourhood Area	
No	
Subject property is NOT located within the Federal Airport Zoning Order	
Subject property is NOT located within the Oak Ridges Moraine	
Subject property is NOT located within the Provincial Greenbelt	
Subject property is NOT located within the TRCA Screening Zone	
No	
No	
No	
Subject property is NOT located within the MTO Screening Zone	
North	
6	
	1936030235595000000 BY-LAW 304-87 as amended RRI Future Neighbourhood Area No Subject property is NOT located within the Federal Airport Zoning Order Subject property is NOT located within the Oak Ridges Moraine Subject property is NOT located within the Provincial Greenbelt Subject property is NOT located within the TRCA Screening Zone No

For a thorough interpretation of any proposed use or development standard, please perform a zoning search. A non-refundable fee of \$50 applies to each zoning search and search results will be provided within 10 business days. To locate the property on a map please click on the 'locate property on zoning map' link below.

Address	10725 KENNEDY RD	
Property Roll Number	1936030235600000000	
Zoning Bylaw	BY-LAW 304-87 as amended	
Zoning Designation	RR1	
Official Plan Designation	Future Neighbourhood Area	
Site Plan Control	No	
Federal Airport	Subject property is NOT located within the Federal Airport Zoning Order	
Oak Ridges Moraine	Subject property is NOT located within the Oak Ridges Moraine	
Provincial Greenbelt	Subject property is NOT located within the Provincial Greenbelt	
Toronto Region Conservation Authority	Subject property is NOT located within the TRCA Screening Zone	
Highly Vunerable Aquifers	No	
Well Head Protection Area Water Quantity	Yes	
Markham Register of Property of Cultural Heritage Value or Interest	Yes	
Ministry of Transportation	Subject property is NOT located within the MTO Screening Zone	
Development District	North	
Ward	6	
Assumption Status of Subdivision		

Address	10809 KENNEDY RD	
Property Roll Number	1936030240605000000	
Zoning Bylaw	BY-LAW 304-87 as amended	
Zoning Designation	RR1 O1	
Official Plan Designation	Greenway	
Site Plan Control	No	
Federal Airport	Subject property is NOT located within the Federal Airport Zoning Order	
Oak Ridges Moraine	Subject property is NOT located within the Oak Ridges Moraine	\Box
Provincial Greenbelt	Subject property is located with the Provincial Greenbelt	\Box
Toronto Region Conservation Authority	Subject property is located with the TRCA Screening Zone	
Highly Vunerable Aquifers	Yes	
Well Head Protection Area Water Quantity	Yes	
Markham Register of Property of Cultural Heritage Value or Interest	No	
Ministry of Transportation	Subject property is NOT located within the MTO Screening Zone	
Development District	West	
Ward	6	
Assumption Status of Subdivision		

Address	10835 KENNEDY RD	
Property Roll Number	1936030240607000000	
Zoning Bylaw	BY-LAW 304-87 as amended	
Zoning Designation	RR1	
Official Plan Designation	Greenway	
Site Plan Control	No	
Federal Airport	Subject property is NOT located within the Federal Airport Zoning Order	
Oak Ridges Moraine	Subject property is NOT located within the Oak Ridges Moraine	
Provincial Greenbelt	Subject property is located with the Provincial Greenbelt	
Toronto Region Conservation Authority	Subject property is located with the TRCA Screening Zone	
Highly Vunerable Aquifers	Yes	
Well Head Protection Area Water Quantity	Yes	
Markham Register of Property of Cultural Heritage Value or Interest	Yes	
Ministry of Transportation	Subject property is NOT located within the MTO Screening Zone	
Development District	West	
Ward	6	
Assumption Status of Subdivision		

Address	4044 ELGIN MILLS RD E	
Property Roll Number	1936020160505000000	\neg
Zoning Bylaw	BY-LAW 304-87 as amended	\neg
Zoning Designation	A1 O1 RR1	
Official Plan Designation	Countryside Greenway	
Site Plan Control	No	
Federal Airport	Subject property is NOT located within the Federal Airport Zoning Order	
Oak Ridges Moraine	Subject property is NOT located within the Oak Ridges Moraine	
Provincial Greenbelt	Subject property is located with the Provincial Greenbelt	
Toronto Region Conservation Authority	Subject property is located with the TRCA Screening Zone	
Highly Vunerable Aquifers	Yes	
Well Head Protection Area Water Quantity	Yes	
Markham Register of Property of Cultural Heritage Value or Interest	Yes	
Ministry of Transportation	Subject property is NOT located within the MTO Screening Zone	
Development District	West	
Ward	6	
Assumption Status of Subdivision		

Address	4402 ELGIN MILLS RD E	
Property Roll Number	1936020160540000000	
Zoning Bylaw	BY-LAW 304-87 as amended	
Zoning Designation	O1 RR1	
Official Plan Designation	Greenway	
Site Plan Control	No	
Federal Airport	Subject property is NOT located within the Federal Airport Zoning Order	
Oak Ridges Moraine	Subject property is NOT located within the Oak Ridges Moraine	
Provincial Greenbelt	Subject property is located with the Provincial Greenbelt	
Toronto Region Conservation Authority	Subject property is located with the TRCA Screening Zone	
Highly Vunerable Aquifers	Yes	
Well Head Protection Area Water Quantity	Yes	
Markham Register of Property of Cultural Heritage Value or Interest	No	
Ministry of Transportation	Subject property is NOT located within the MTO Screening Zone	
Development District	West	
Ward	6	
Assumption Status of Subdivision		

Address	4415 ELGIN MILLS RD E	
Property Roll Number	1936020160290000000	\neg
Zoning Bylaw	BY-LAW 304-87 as amended	\neg
Zoning Designation	RR1	
Official Plan Designation	Future Neighbourhood Area Greenway	
Site Plan Control	No	
Federal Airport	Subject property is NOT located within the Federal Airport Zoning Order	
Oak Ridges Moraine	Subject property is NOT located within the Oak Ridges Moraine	
Provincial Greenbelt	Subject property is located with the Provincial Greenbelt	
Toronto Region Conservation Authority	Subject property is located with the TRCA Screening Zone	
Highly Vunerable Aquifers	No	
Well Head Protection Area Water Quantity	Yes	
Markham Register of Property of Cultural Heritage Value or Interest	No	
Ministry of Transportation	Subject property is NOT located within the MTO Screening Zone	
Development District	North	\neg
Ward	6	
Assumption Status of Subdivision		

Address	4428 ELGIN MILLS RD E	
Property Roll Number	1936020160550000000	
Zoning Bylaw	BY-LAW 304-87 as amended	
Zoning Designation	O1 RR1	
Official Plan Designation	Greenway	
Site Plan Control	No	
Federal Airport	Subject property is NOT located within the Federal Airport Zoning Order	
Oak Ridges Moraine	Subject property is NOT located within the Oak Ridges Moraine	
Provincial Greenbelt	Subject property is located with the Provincial Greenbelt	
Toronto Region Conservation Authority	Subject property is located with the TRCA Screening Zone	
Highly Vunerable Aquifers	Yes	
Well Head Protection Area Water Quantity	Yes	
Markham Register of Property of Cultural Heritage Value or Interest	No	
Ministry of Transportation	Subject property is NOT located within the MTO Screening Zone	
Development District	West	
Ward	6	
Assumption Status of Subdivision		

Address	4438 ELGIN MILLS RD E	
Property Roll Number	1936020160555000000	
Zoning Bylaw	BY-LAW 304-87 as amended	\Box
Zoning Designation	RR1 O1	
Official Plan Designation	Greenway	
Site Plan Control	No	
Federal Airport	Subject property is NOT located within the Federal Airport Zoning Order	
Oak Ridges Moraine	Subject property is NOT located within the Oak Ridges Moraine	
Provincial Greenbelt	Subject property is located with the Provincial Greenbelt	
Toronto Region Conservation Authority	Subject property is located with the TRCA Screening Zone	
Highly Vunerable Aquifers	Yes	
Well Head Protection Area Water Quantity	Yes	
Markham Register of Property of Cultural Heritage Value or Interest	No	
Ministry of Transportation	Subject property is NOT located within the MTO Screening Zone	
Development District	West	
Ward	6	
Assumption Status of Subdivision		

Address	4478 ELGIN MILLS RD E	
Property Roll Number	1936020160560000000	
Zoning Bylaw	BY-LAW 304-87 as amended	
Zoning Designation	RR1 O1	
Official Plan Designation	Greenway	
Site Plan Control	No	
Federal Airport	Subject property is NOT located within the Federal Airport Zoning Order	
Oak Ridges Moraine	Subject property is NOT located within the Oak Ridges Moraine	
Provincial Greenbelt	Subject property is located with the Provincial Greenbelt	
Toronto Region Conservation Authority	Subject property is located with the TRCA Screening Zone	
Highly Vunerable Aquifers	Yes	
Well Head Protection Area Water Quantity	Yes	
Markham Register of Property of Cultural Heritage Value or Interest	Yes	
Ministry of Transportation	Subject property is NOT located within the MTO Screening Zone	
Development District	West	\neg
Ward	6	
Assumption Status of Subdivision		

Address	4510 ELGIN MILLS RD E	
Property Roll Number	1936030240002000000	\neg
Zoning Bylaw	BY-LAW 304-87 as amended	
Zoning Designation	RR1 C1 O1	
Official Plan Designation	Greenway	
Site Plan Control	No	
Federal Airport	Subject property is NOT located within the Federal Airport Zoning Order	
Oak Ridges Moraine	Subject property is NOT located within the Oak Ridges Moraine	
Provincial Greenbelt	Subject property is located with the Provincial Greenbelt	
Toronto Region Conservation Authority	Subject property is located with the TRCA Screening Zone	
Highly Vunerable Aquifers	Yes	
Well Head Protection Area Water Quantity	Yes	
Markham Register of Property of Cultural Heritage Value or Interest	Yes	
Ministry of Transportation	Subject property is NOT located within the MTO Screening Zone	
Development District	West	
Ward	6	
Assumption Status of Subdivision		

Address	4551 ELGIN MILLS RD E	
Property Roll Number	1936030235605000000	
Zoning Bylaw	BY-LAW 304-87 as amended	
Zoning Designation	A1	
Official Plan Designation	Future Neighbourhood Area Greenway	
Site Plan Control	No	
Federal Airport	Subject property is NOT located within the Federal Airport Zoning Order	
Oak Ridges Moraine	Subject property is NOT located within the Oak Ridges Moraine	
Provincial Greenbelt	Subject property is located with the Provincial Greenbelt	
Toronto Region Conservation Authority	Subject property is located with the TRCA Screening Zone	
Highly Vunerable Aquifers	Yes	
Well Head Protection Area Water Quantity	Yes	
Markham Register of Property of Cultural Heritage Value or Interest	Yes	
Ministry of Transportation	Subject property is NOT located within the MTO Screening Zone	
Development District	North	
Ward	6	
Assumption Status of Subdivision		

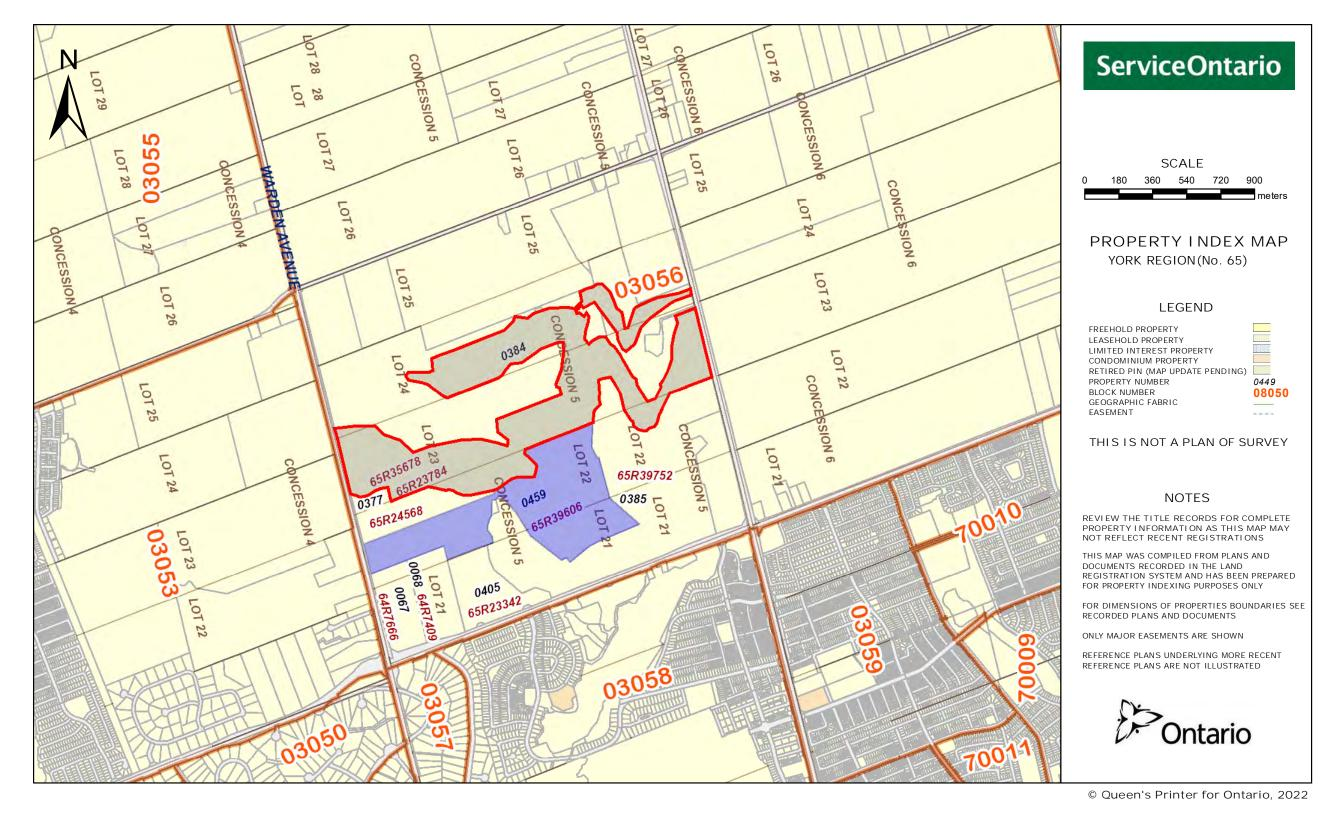
Address	4560 ELGIN MILLS RD E	
Property Roll Number	1936030240006000000	
Zoning Bylaw	BY-LAW 304-87 as amended	
Zoning Designation	RR1 O1	
Official Plan Designation	Countryside Greenway	
Site Plan Control	No	
Federal Airport	Subject property is NOT located within the Federal Airport Zoning Order	
Oak Ridges Moraine	Subject property is NOT located within the Oak Ridges Moraine	
Provincial Greenbelt	Subject property is located with the Provincial Greenbelt	
Toronto Region Conservation Authority	Subject property is located with the TRCA Screening Zone	
Highly Vunerable Aquifers	No	
Well Head Protection Area Water Quantity	Yes	
Markham Register of Property of Cultural Heritage Value or Interest	No	
Ministry of Transportation	Subject property is NOT located within the MTO Screening Zone	
Development District	West	\neg
Ward	6	\neg
Assumption Status of Subdivision		



Appendix B

Land Registry Documents







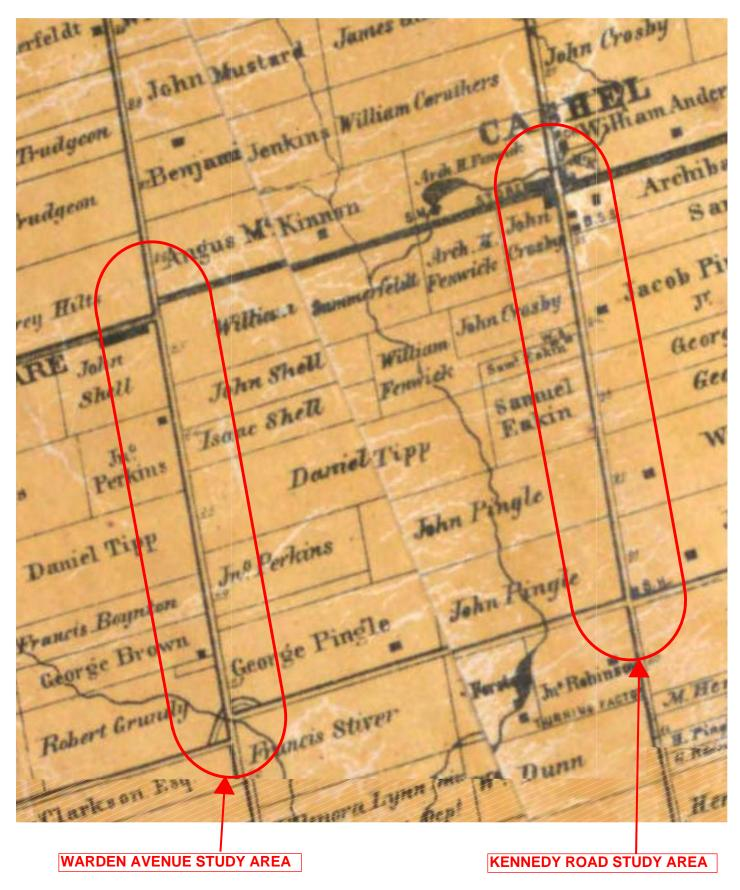




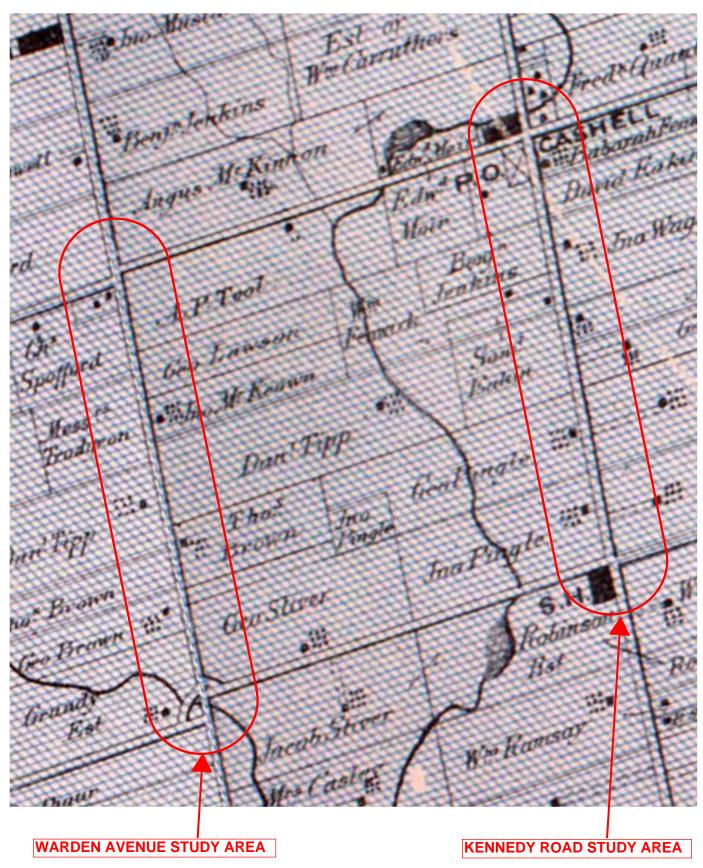
Appendix C

Historical Maps and Documents

1860 Tremaine map with Warden Avenue Study Area and Kennedy Road Study Area



1878 Markham Township map with Warden Avenue Study Area and Kennedy Road Study Area





Full record for Pingle, John

Last Name	Pingle
First Name	John
Township	Markham
County	York
Atlas Date	1878

Concession and Lot	Lot size
V, 21	100
V, 22	20



Full record for Pingle, George

Last Name	Pingle
First Name	George
Township	Markham
County	York
Atlas Date	1878

Concession and Lot	Lot size	
V, 22	115	

Copyright © McGill University, 2001



Full record for Tipp, Daniel

Last Name	Tipp
First Name	Daniel
Township	Markham
County	York
Atlas Date	1878

Concession and Lot	Lot size
IV, 23	100
V, 23	150



Full record for Eakin, Samuel

Last Name	Eakin
First Name	Samuel
Township	Markham
County	York
Atlas Date	1878

Concession and Lot	Lot size
V, 23	50
	15

Copyright © McGill University, 2001

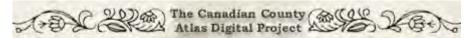


Full record for McKinnon, Angus

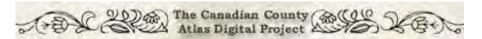
Last Name	McKinnon		
First Name	Angus		
Township	Markham		
County	York		
Atlas Date	1878		

Concession and Lot	Lot size		
V, 26	185		


Copyright © McGill University, 2001



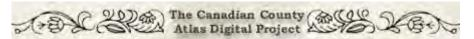
Last Name	First Name	County	Township	Town	Occupation	Birthplace
Armstrong	R.G.	York	Markham		Farmer; Stock Breeder	Canada
Armstrong	William	York	Markham		Farmer	Canada
Bowman	John	York	Markham		Farmer; Miller	Canada
Boyd	James	York	Markham		Farmer	Ireland
Bruce	Robert	York	Markham		Farmer; Miller	Scotland
Bruce	William	York	Markham		Farmer; Miller	Scotland
Button	John	York	Markham		Farmer	Canada
Button	Newbury	York	Markham		Farmer	Canada
Byer	Jonas	York	Markham		Farmer; Saw Miller	Canada
Crosby	H. Powell	York	Markham		Farmer; Miller; J.P.	Canada
Duncan	John	York	Markham		Farmer	Canada
Echardt	Edward	York	Markham		Farmer	Canada



Last Name Gibson	First Name John	County York	Township Markham	Town	Occupation Farmer	Birthplace Scotland
Jennings	Henry	York	Markham		Farmer	England
Langstaff	John	York	Markham		Farmer; Manufacture	Canada r
Lapp	Joseph	York	Markham		Farmer	
McCague	John	York	Markham		Farmer	Canada
McLean	Allan P.	York	Markham		Farmer	Ireland
McPherson	Alexander	York	Markham		Farmer	Nova Scotia, Canada
Miller	Henry	York	Markham		Farmer	Canada
Miller	John	York	Markham		Farmer	Canada
Milroy	John	York	Markham		Farmer	Canada
Morgan	John	York	Markham		Farmer	Canada
Mortson	Thomas	York	Markham		Farmer	Canada



Last Name Pike	First Name	County York	Township Markham	Town	Occupation Farmer	Birthplace Canada
Quantz	Daniel	York	Markham		Farmer	Canada
Ratcliff	William	York	Markham		Retired Farmer	England
Raymer	Simon P.	York	Markham		Farmer	
Reesor	David Jr.	York	Markham		Gentleman; Farmer; General Speculator	Silver Springs Farm, Canada
Reesor	J.S.	York	Markham	Markham	Farmer; Cancer Doctor	Canada
Reesor	Samuel	York	Markham		Farmer; Miller	Canada
Robinson	James	York	Markham		Farmer	Canada
Rolph	William Jr.	York	Markham		Breeder of Short-Horn Cattle, Cotswald Sheep	Canada
Sherick	Daniel	York	Markham		Farmer	Canada
Slater	Jonathan	York	Markham		Farmer	Canada
Toole	Aaron P.	York	Markham		Farmer	Canada



Last Name	First Name	County	Township	Town	Occupation	Birthplace
Williamson	Thomas	York	Markham		Farmer; School Teacher	Canada
Wilmot	Joseph E.	York	Markham		Farmer	Canada

4

Copyright © McGill University, 2001

1917 TOPOGRAPHIC MAP - Warden Avenue Study Area and Kennedy Road Study Area

Scholars GeoPortal

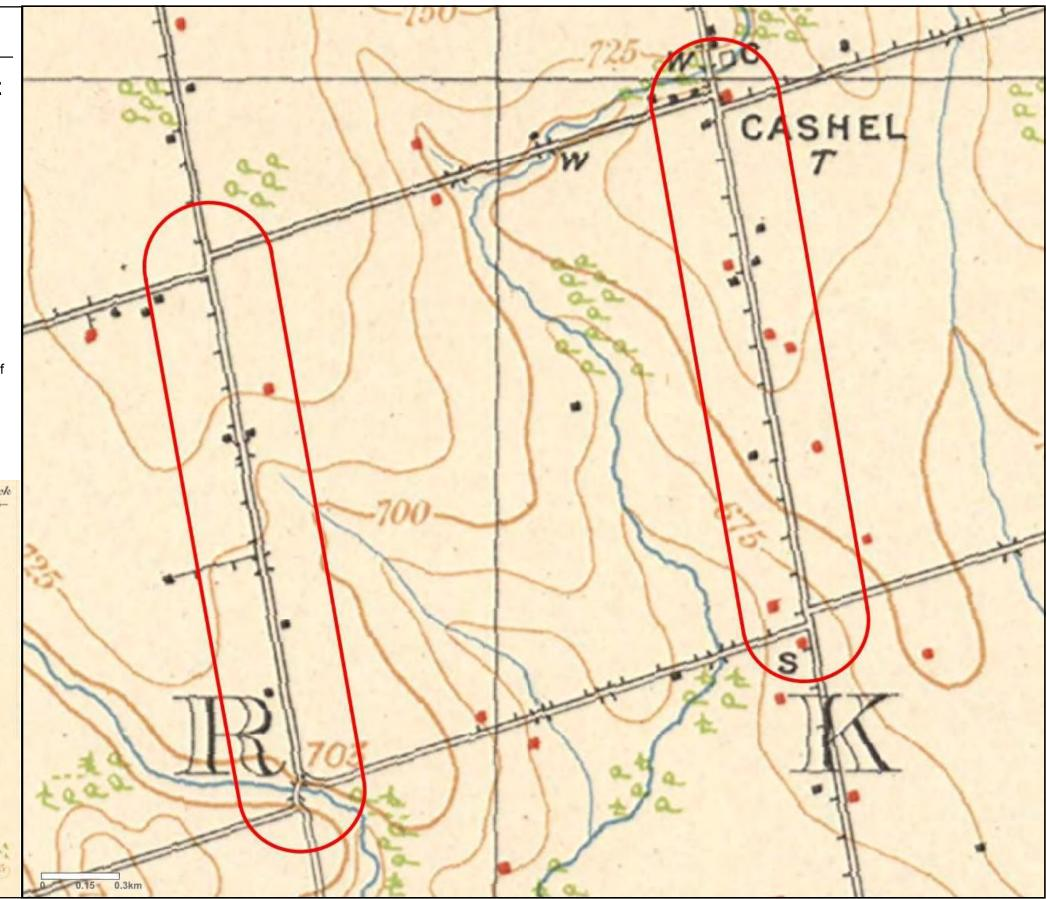
Markham, Ontario. 1:63,360. Map Sheet 030M14, [ed. 2], 1917

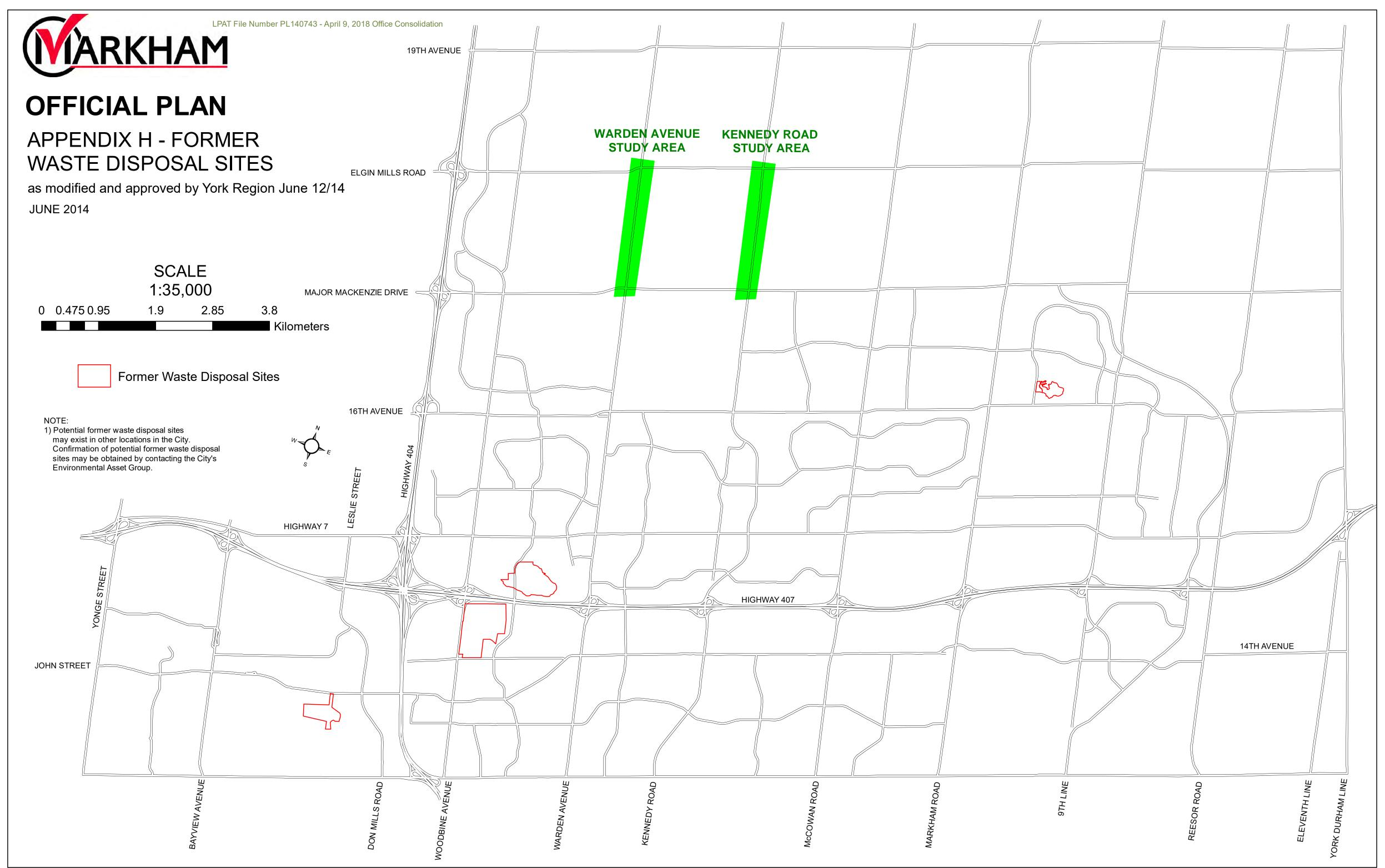
Producer: Survey Division, Department of Militia and Defence
Date published: 1917-01-01 (publication), 2016-01-01 (publication)
Type of data layer: Raster, Not specified

The survey for this map was conducted in 1909, as part of a national topographical survey originally commissioned by Department of Militia and Defence in 1904. Surveys for Ontario were completed by one of two Canadian Government Agencies: the Survey Division of the Department of Militia and Defence (after 1923: the Geographical Section, General Staff, Department of National Defence) and the Geological Survey in the Department of Mines (after 1935: the Mapping Branch of the Department of Energy, Mines and Resources).

Original maps were digitally scanned and georeferenced as part of the Ontario Council of University Libraries (OCUL) Historical Topographic Map Digitization Project.

Contours (Elevation)	01005	(Depression	1.2.2
Marsh (Deciduous		(Coniferous	
Bench Marks		1143	
Altitudes		.1107	
Triangulation Station		A KING	
Cemetery		C	
Lighthouse		0	
Telephone "		,	
" Office		T	
Telegraph or Telephone Line			
House			
Hotel or tavern			
Blacksmith shop	·		. н
School			. 5
Other mill or factory			4
Mill Grist or Flour mill			G M
(Saw mill			SM
(Centre of cross is centre of sp			
Church \ With " "			
(Without spire or tower	+		+
Post Office	P		P
Railway Station		- +	
	Wood	Stor	ne or Brich







Appendix D

City Directory and Business Information



Reid's Towing Service

4.6 *** * 23 reviews













phone



















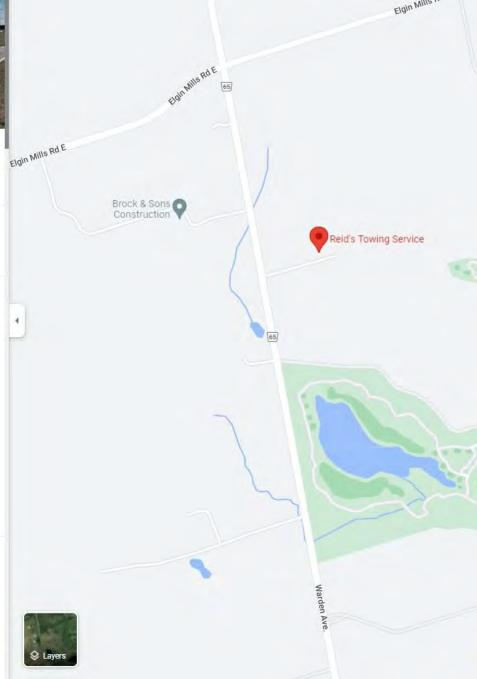


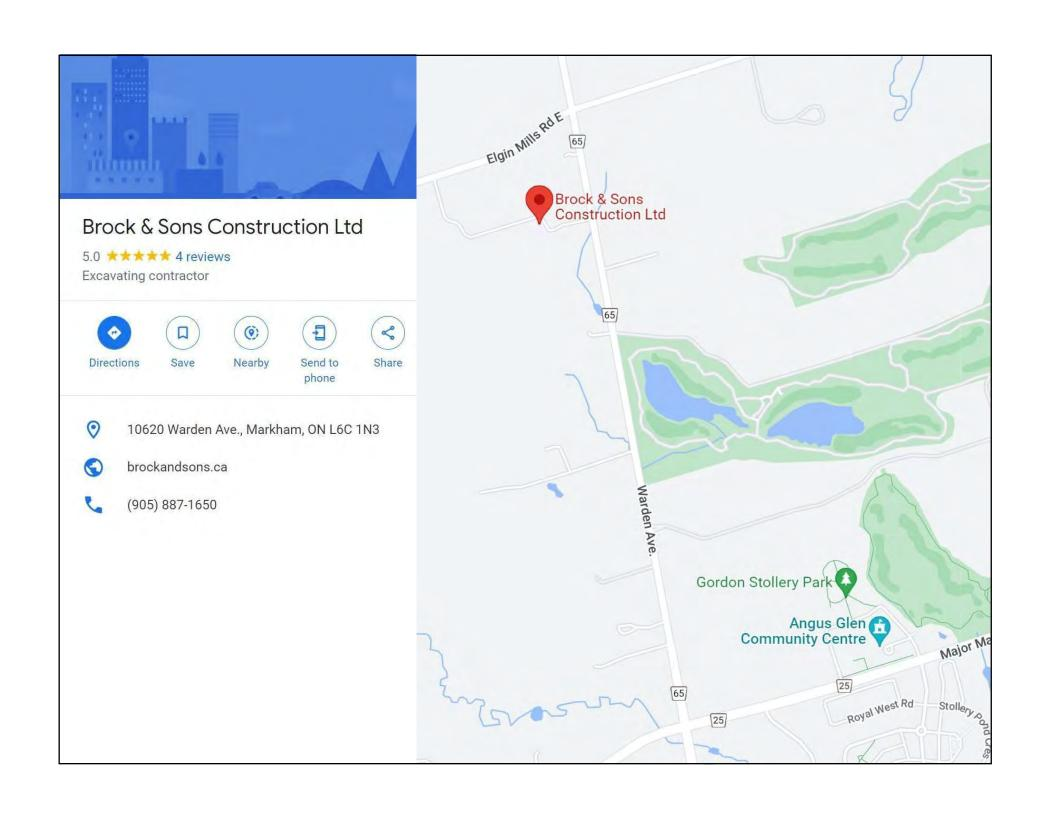
Photos

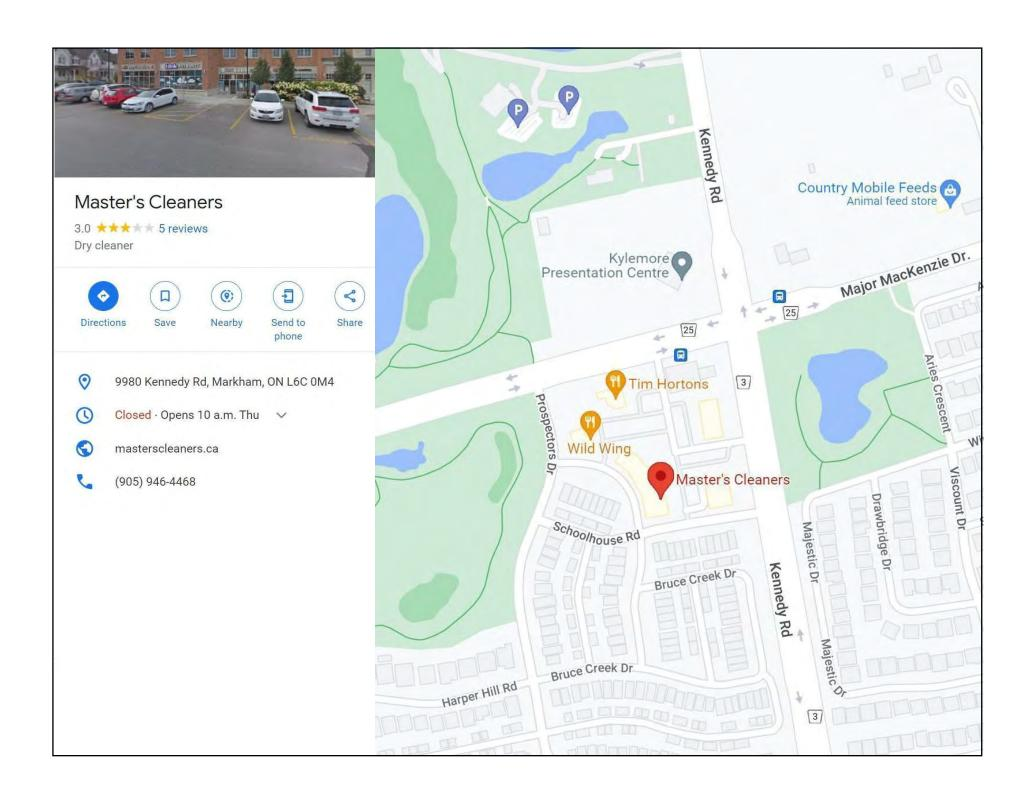


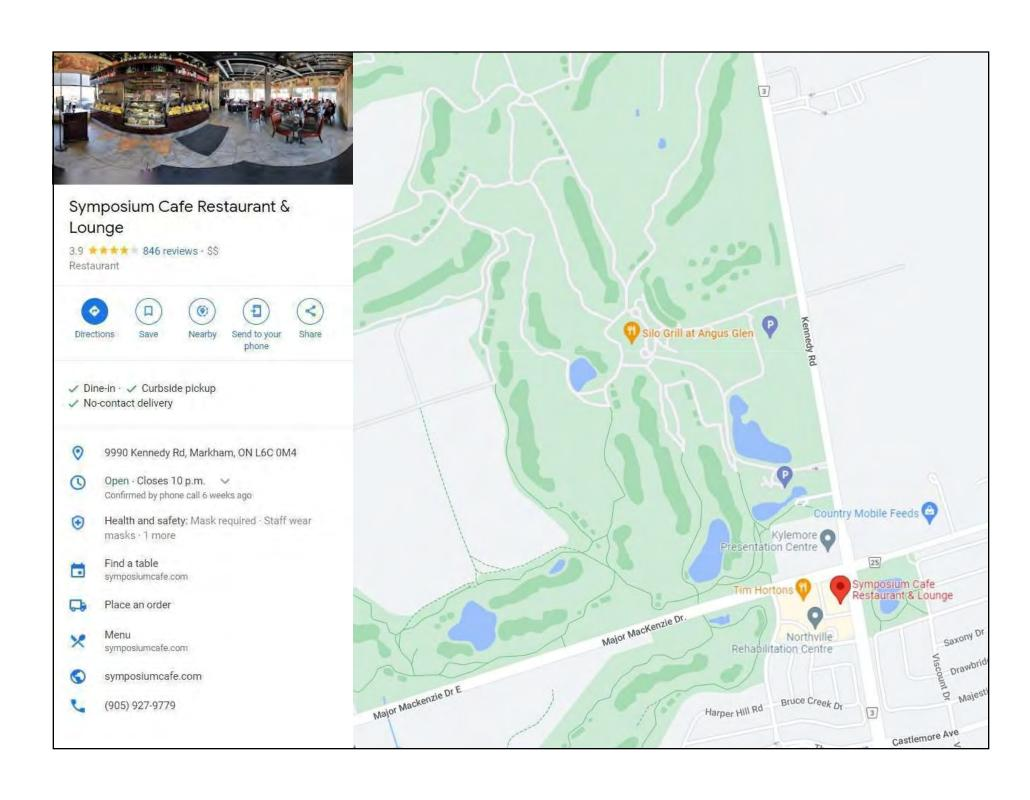


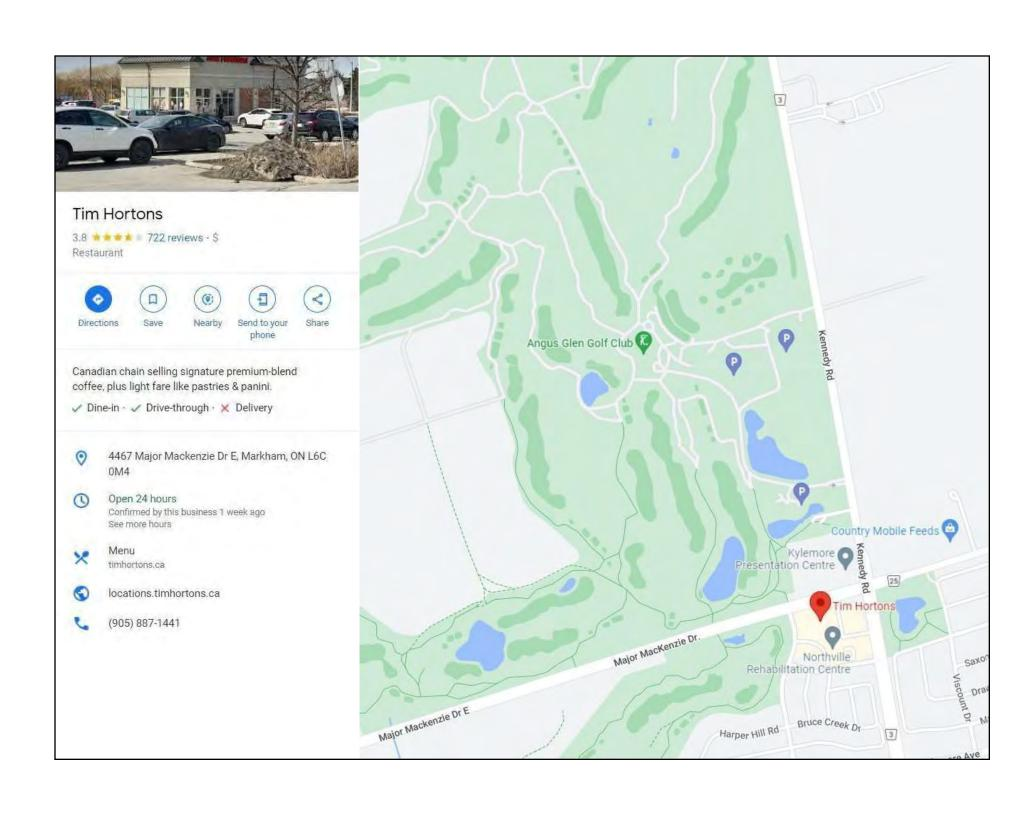


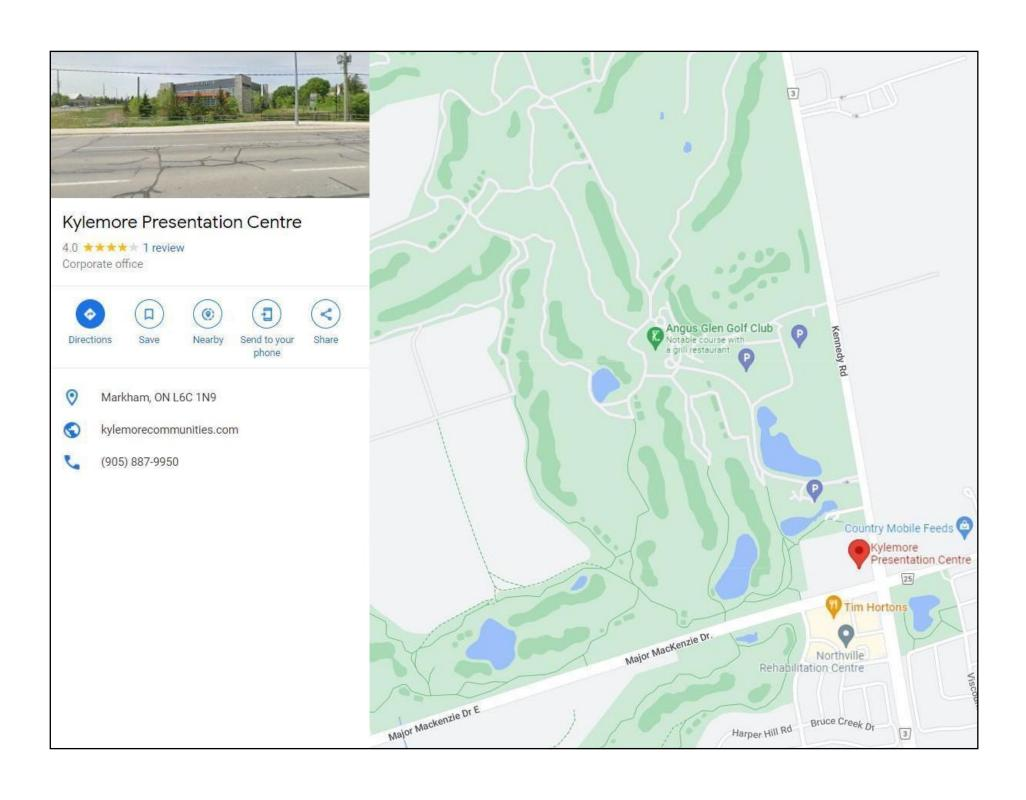


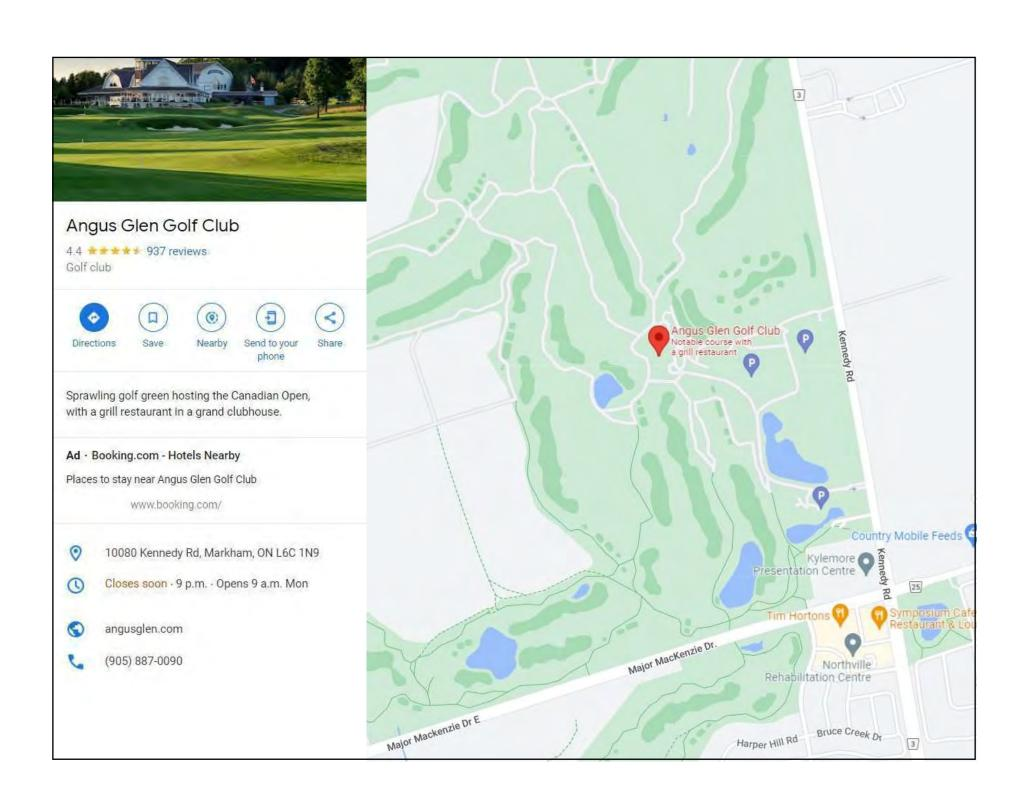














Markham Register of Property of Cultural Heritage Value or Interest				
Address:	4510 ELGIN MILLS RD E			
Original Address:	Kennedy Road			
Property Legal Description:	CON 6 PT LOT 26			
Historical Name:	The Cashel Road House			
Heritage Conservation District:				
Ward:	6			
Year Built:	1835			
Architect Style:	Georgian			
Heritage Status of Property:	Part IV (Individual)			
Designation Bylaw:	<u>298-78</u>			
Heritage Easement Agreement:	No			

History Description

Part Lot 26, Concession 6, was once the Llandon Plains Hotel, later a post office/store and later became Bates Roadhouse Antiques (The Cashel) and residence. The hotel is a well preserved example of a 19th century hotel. Two storeys high and five bay wide, the principal façade is to the south. The one storey wind added after 1888 fans out from the north side. Due to the nature of its earlier function, this hotel takes on a pseudo-Georgian appearance with eclectic modifications. The basic wall construction is in solid red brick, three courses deep. The principal roof is a low gable with a boxed and returning cornice. The paired brackets are an 1870s addition. The principal entrance in surrounded by a transom and sidelights. Immediately to the left is the store entrance. Historically the land which the former hotel occupies was part of a land grant in 1808 given to two Irishmen from Cashel, Ireland. These two individuals were responsible for its construction although a Mr. Nicholson ran and owned the hotel itself. In 1888 this massive structure became the Cashel Post Office and General Store.

Contemporary Photograph



Heritage Photograph





Appendix E

ERIS Reports, Waste Generators, and Well Records



Project Property: 052314 Warden Ave Study Area COS

Warden Avenue ROW from Elgin Mills to

Major Mackenzie Markham ON

Project No: 300052314.0000

Report Type: Quote - Custom-Build Your Own Report

Order No: 21101500438

Requested by: R.J. Burnside & Associates Limited

Date Completed: June 8, 2022

Table of Contents

Table of Contents	2
Executive Summary	
Executive Summary: Report Summary	4
Executive Summary: Site Report Summary - Project Property	6
Executive Summary: Site Report Summary - Surrounding Properties	12
Executive Summary: Summary By Data Source	
Map	19
Aerial	
Topographic Map	21
Detail Report	22
Unplottable Summary	
Unplottable Report	116
Appendix: Database Descriptions	127
Definitions	136

Notice: IMPORTANT LIMITATIONS and YOUR LIABILITY

Reliance on information in Report: This report DOES NOT replace a full Phase I Environmental Site Assessment but is solely intended to be used as a database review of environmental records.

License for use of information in Report: No page of this report can be used without this cover page, this notice and the project property identifier. The information in Report(s) may not be modified or re-sold.

Your Liability for misuse: Using this Service and/or its reports in a manner contrary to this Notice or your agreement will be in breach of copyright and contract and ERIS may obtain damages for such mis-use, including damages caused to third parties, and gives ERIS the right to terminate your account, rescind your license to any previous reports and to bar you from future use of the Service.

No warranty of Accuracy or Liability for ERIS: The information contained in this report has been produced by ERIS Information Limited Partnership ("ERIS") using various sources of information, including information provided by Federal and Provincial government departments. The report applies only to the address and up to the date specified on the cover of this report, and any alterations or deviation from this description will require a new report. This report and the data contained herein does not purport to be and does not constitute a guarantee of the accuracy of the information contained herein and does not constitute a legal opinion nor medical advice. Although ERIS has endeavored to present you with information that is accurate, ERIS disclaims, any and all liability for any errors, omissions, or inaccuracies in such information and data, whether attributable to inadvertence, negligence or otherwise, and for any consequences arising therefrom. Liability on the part of ERIS is limited to the monetary value paid for this report.

Trademark and Copyright: You may not use the ERIS trademarks or attribute any work to ERIS other than as outlined above. This Service and Report (s) are protected by copyright owned by ERIS Information Limited Partnership. Copyright in data used in the Service or Report(s) (the "Data") is owned by ERIS or its licensors. The Service, Report(s) and Data may not be copied or reproduced in whole or in any substantial part without prior written consent of ERIS.

Executive Summary

_	
Property	Information:

Project Property: 052314 Warden Ave Study Area COS

Warden Avenue ROW from Elgin Mills to Major Mackenzie Markham ON

Order No: 21101500438

Project No: 300052314.0000

Order Information:

 Order No:
 21101500438

 Date Requested:
 October 15, 2021

Requested by:

Report Type:

R.J. Burnside & Associates Limited

Quote - Custom-Build Your Own Report

Historical/Products:

ERIS Xplorer <u>ERIS Xplorer</u>

Executive Summary: Report Summary

Database	Name	Searched	Project Property	Boundary to 0.00km	Total
AAGR	Abandoned Aggregate Inventory	Υ	0	0	0
AGR	Aggregate Inventory	Υ	0	0	0
AMIS	Abandoned Mine Information System	Y	0	0	0
ANDR	Anderson's Waste Disposal Sites	Y	0	0	0
AST	Aboveground Storage Tanks	Y	0	0	0
AUWR	Automobile Wrecking & Supplies	Y	0	0	0
BORE	Borehole	Υ	0	0	0
CA	Certificates of Approval	Y	0	0	0
CDRY	Dry Cleaning Facilities	Y	0	0	0
CFOT	Commercial Fuel Oil Tanks	Y	0	0	0
CHEM	Chemical Manufacturers and Distributors	Y	0	0	0
CHM	Chemical Register	Y	0	0	0
CNG	Compressed Natural Gas Stations	Y	0	0	0
COAL	Inventory of Coal Gasification Plants and Coal Tar Sites	Υ	0	0	0
CONV	Compliance and Convictions	Y	0	0	0
CPU	Certificates of Property Use	Y	0	0	0
DRL	Drill Hole Database	Y	0	0	0
DTNK	Delisted Fuel Tanks	Y	2	0	2
EASR	Environmental Activity and Sector Registry	Y	0	0	0
EBR	Environmental Registry	Y	0	0	0
ECA	Environmental Compliance Approval	Y	3	0	3
EEM	Environmental Effects Monitoring	Y	0	0	0
EHS	ERIS Historical Searches	Y	3	0	3
EIIS	Environmental Issues Inventory System	Y	0	0	0
EMHE	Emergency Management Historical Event	Υ	0	0	0
EPAR	Environmental Penalty Annual Report	Υ	0	0	0
EXP	List of Expired Fuels Safety Facilities	Y	0	0	0
FCON	Federal Convictions	Y	0	0	0
FCS	Contaminated Sites on Federal Land	Υ	0	0	0
FOFT	Fisheries & Oceans Fuel Tanks	Υ	0	0	0
FRST	Federal Identification Registry for Storage Tank Systems (FIRSTS)	Y	0	0	0
FST	Fuel Storage Tank	Y	0	0	0
FSTH	Fuel Storage Tank - Historic	Y	0	0	0
GEN	Ontario Regulation 347 Waste Generators Summary	Y	11	0	11
GHG	Greenhouse Gas Emissions from Large Facilities	Y	0	0	0
HINC	TSSA Historic Incidents	Y	0	0	0

Database	Name	Searched	Project Property	Boundary to 0.00km	Total
IAFT	Indian & Northern Affairs Fuel Tanks	Y	0	0	0
INC	Fuel Oil Spills and Leaks	Y	0	0	0
LIMO	Landfill Inventory Management Ontario	Y	0	0	0
MINE	Canadian Mine Locations	Y	0	0	0
MNR	Mineral Occurrences	Y	0	0	0
NATE	National Analysis of Trends in Emergencies System	Y	0	0	0
NCPL	(NATES) Non-Compliance Reports	Y	0	0	0
NDFT	National Defense & Canadian Forces Fuel Tanks	Y	0	0	0
NDSP	National Defense & Canadian Forces Spills	Y	0	0	0
NDWD	National Defence & Canadian Forces Waste Disposal	Υ	0	0	0
NEBI	Sites National Energy Board Pipeline Incidents	Υ	0	0	0
NEBP	National Energy Board Wells	Y	0	0	0
NEES	National Environmental Emergencies System (NEES)	Y	0	0	0
NPCB	National PCB Inventory	Υ	0	0	0
NPRI	National Pollutant Release Inventory	Υ	0	0	0
OGWE	Oil and Gas Wells	Υ	0	0	0
OOGW	Ontario Oil and Gas Wells	Υ	0	0	0
OPCB	Inventory of PCB Storage Sites	Y	0	0	0
ORD	Orders	Y	0	0	0
PAP	Canadian Pulp and Paper	Y	0	0	0
PCFT	Parks Canada Fuel Storage Tanks	Υ	0	0	0
PES	Pesticide Register	Υ	0	0	0
PINC	Pipeline Incidents	Υ	0	0	0
PRT	Private and Retail Fuel Storage Tanks	Υ	1	0	1
PTTW	Permit to Take Water	Y	0	0	0
REC	Ontario Regulation 347 Waste Receivers Summary	Y	0	0	0
RSC	Record of Site Condition	Y	0	0	0
RST	Retail Fuel Storage Tanks	Y	0	0	0
SCT	Scott's Manufacturing Directory	Υ	0	0	0
SPL	Ontario Spills	Y	2	0	2
SRDS	Wastewater Discharger Registration Database	Y	0	0	0
TANK	Anderson's Storage Tanks	Υ	0	0	0
TCFT	Transport Canada Fuel Storage Tanks	Υ	0	0	0
VAR	Variances for Abandonment of Underground Storage Tanks	Y	0	0	0
WDS	Waste Disposal Sites - MOE CA Inventory	Y	0	0	0
WDSH	Waste Disposal Sites - MOE 1991 Historical Approval Inventory	Υ	0	0	0
WWIS	Water Well Information System	Y	25	0	25
		Total:	47	0	47

Executive Summary: Site Report Summary - Project Property

Map Key	DB	Company/Site Name	Address	Dir/Dist (m)	Elev diff (m)	Page Number
<u>1</u> '	WWIS		ELGIN MILLS RD. E/ WARDEN AVE MARKHAM ON	SW/0.0	-3.60	<u>22</u>
			Well ID: 7224880			
<u>2</u> .	ECA	Berczy Warden Holdings Inc.	ON	SW/0.0	-3.84	<u>25</u>
<u>3</u>	WWIS		WARDEN AVENUE NORTH OF MAJOR MACKENZIE lot 23 con 5 Markham ON Well ID: 7129457	SSE/0.0	-7.50	<u>25</u>
<u>4</u>	wwis		WARDEN lot 21 con 5 MARKHAM ON Well ID: 7206236	N/0.0	0.92	<u>28</u>
<u>5</u>	ECA	Berczy Warden Holdings Inc.	ON	SSW/0.0	-5.11	<u>31</u>
<u>6</u> .	wwis		lot 24 con 4 ON <i>Well ID:</i> 6922583	NNW/0.0	3.99	<u>31</u>
7	WWIS		ELGIN MILLS RD. E / WARDEN AVE MARKHAM ON Well ID: 7224878	NNW/0.0	3.97	<u>35</u>
<u>8</u> *	WWIS		lot 24 con 5 ON <i>Well ID</i> : 6919168	NNW/0.0	3.94	<u>38</u>

Map Key	DB	Company/Site Name	Address	Dir/Dist (m)	Elev diff (m)	Page Number
9	WWIS		ANGUS GLEN 10231 WARDEN AVE. MARKHAM ON	SSE/0.0	-3.12	<u>42</u>
			Well ID: 7260026			
<u>10</u>	WWIS		lot 22 con 4 ON	\$/0.0	-2.12	<u>46</u>
			Well ID: 6903369			
<u>11</u>	EHS		10231 Warden Avenue Markham ON	SSE/0.0	-0.99	<u>50</u>
<u>12</u>	wwis		WARDEN AVE lot 24 con 5 Markham ON	N/0.0	5.17	<u>50</u>
			Well ID: 7190781			
13	wwis			SSE/0.0	-0.03	
10	· · · · · · · · · · · · · · · · · · ·		ON	552.515		<u>52</u>
			Well ID: 7373834			
<u>14</u>	GEN	Brock & Sons Construction Ltd.	10620 Warden Ave. Markham ON L6C 1N3	NNW/0.0	8.26	<u>53</u>
<u>14</u>	GEN	Brock & Sons Construction Ltd.	10620 Warden Ave. Markham ON L6C 1N3	NNW/0.0	8.26	53
			Walkham ON 250 Mo			_
<u>14</u>	GEN	Brock & Sons Construction Ltd.	10620 Warden Ave. Markham ON L6C 1N3	NNW/0.0	8.26	<u>54</u>
14	GEN	Brock & Sons Construction Ltd.	10620 Warden Ave.	NNW/0.0	8.26	. 54
_			Markham ON			<u>54</u>
<u>14</u>	GEN	Brock & Sons Construction Ltd.	10620 Warden Ave. Markham ON L6C 1N3	NNW/0.0	8.26	<u>54</u>

Map Key	DB	Company/Site Name	Address	Dir/Dist (m)	Elev diff (m)	Page Number
14	GEN	Brock & Sons Construction Ltd.	10620 Warden Ave. Markham ON L6C 1N3	NNW/0.0	8.26	· <u>54</u>
14	GEN	Brock & Sons Construction Ltd.	10620 Warden Ave. Markham ON L6C 1N3	NNW/0.0	8.26	<u>55</u>
<u>14</u>	GEN	Brock & Sons Construction Ltd.	10620 Warden Ave. Markham ON L6C 1N3	NNW/0.0	8.26	<u>55</u>
<u>14</u>	GEN	Brock & Sons Construction Ltd.	10620 Warden Ave. Markham ON L6C 1N3	NNW/0.0	8.26	<u>55</u>
14	GEN	Brock & Sons Construction Ltd.	10620 Warden Ave. Markham ON L6C 1N3	NNW/0.0	8.26	<u>55</u>
14	GEN	Brock & Sons Construction Ltd.	10620 Warden Ave. Markham ON L6C 1N3	NNW/0.0	8.26	· <u>56</u>
<u>15</u>	wwis		lot 23 con 4 ON <i>Well ID:</i> 6923540	NNW/0.0	8.02	<u>56</u>
<u>16</u>	wwis		ELGIN MILLS RD. E / WARDEN AVE. MARKHAM ON Well ID: 7224871	NNW/0.0	8.00	<u>60</u>
<u>17</u>	wwis		lot 21 con 4 ON <i>Well ID:</i> 6923597	SSE/0.0	-0.03	<u>63</u>

Map Key	DB	Company/Site Name	Address	Dir/Dist (m)	Elev diff (m)	Page Number
<u>18</u>	PRT	COMMERCIAL BURNER MAINTENANCE LTD	10148 WARDEN AV MARKHAM ON L6C 1N3	S/0.0	-0.03	<u>68</u>
<u>18</u>	DTNK	COMMERCIAL BURNER SERVICE A DIVISION OF COMMERCIAL BURNER MAINTENANCE LIMITED	10148 WARDEN AVE MARKHAM ON	S/0.0	-0.03	<u>68</u>
<u>18</u>	DTNK	COMMERCIAL BURNER SERVICE A DIVISION OF COMMERCIAL BURNER MAINTENANCE LIMITED	10148 WARDEN AVE MARKHAM ON	S/0.0	-0.03	<u>69</u>
<u>19</u>	wwis		ON Well ID: 7260112	NNW/0.0	7.97	<u>70</u>
<u>20</u>	wwis		lot 21 con 4 ON <i>Well ID</i> : 6924955	S/0.0	-0.03	<u>71</u>
<u>21</u>	wwis		HERITAGE HILL lot 3 con 4 RICHMOND HILL ON Well ID: 6929528	S/0.0	-1.00	<u>75</u>
22	wwis		lot 25 con 4 ON <i>Well ID</i> : 6915049	NNW/0.0	9.97	82
<u>23</u>	EHS		10726 Warden Avenue Markham ON L6C 1N3	NNW/0.0	9.97	<u>86</u>
<u>24</u>	wwis		lot 21 con 4 ON <i>Well ID</i> : 6917614	SSE/0.0	-2.07	<u>86</u>

Map Key	DB	Company/Site Name	Address	Dir/Dist (m)	Elev diff (m)	Page Number
<u>25</u>	wwis		WARDEN AVE. Markham ON	NNW/0.0	9.59	<u>90</u>
			Well ID: 7208224			
<u>26</u>	wwis		lot 25 con 5 ON	NNW/0.0	9.97	<u>92</u>
			Well ID: 6919926			
<u>27</u>	wwis		lot 21 con 4 ON	S/0.0	-9.23	<u>96</u>
			Well ID: 6903368			
28	SPL	UNKNOWN	WARDEN RD AND MAJOR MACKENZIE MARKHAM TOWN ON	SSE/0.0	-8.14	99
<u>28</u>	SPL	MOTOR VEHICLE	WARDEN AVE. & MAJOR MACKENZIE MOTOR VEHICLE (OPERATING FLUID) MARKHAM TOWN ON	SSE/0.0	-8.14	<u>10</u>
28	ECA	The Regional Municipality of York	Southwest Corner of Major Mackenzie and Warden Avenue Markham ON L3Y 6Z1	SSE/0.0	-8.14	<u>100</u>
	NAMA (I O		lat 20 and 5	CCE/0.0	0.04	
<u>29</u>	WWIS		lot 20 con 5 ON <i>Well ID:</i> 6911860	SSE/0.0	-9.04	<u>101</u>
			Wei 12. 031 1000			
<u>30</u>	WWIS		lot 20 con 5 ON	SSE/0.0	-9.01	<u>104</u>
			Well ID: 6911440			
<u>31</u>	EHS		Warden Avenue Culvert Markham ON L6C 1M7	SSE/0.0	-15.79	<u>107</u>
<u>32</u>	wwis		lot 20 con 4 ON	S/0.0	-16.28	<u>107</u>

Map Key	DB	Company/Site Name	Address	Dir/Dist (m)	Elev diff (m)	Page Number
			Well ID: 6919813			
<u>33</u>	wwis		3803 MAJOR MACKENZIE DR Markham ON	SSE/0.0	-9.84	<u>111</u>
			Well ID: 7230120			

Executive Summary: Site Report Summary - Surrounding Properties

Map DB Company/Site Name Address Dir/Dist (m) Elev Diff Page Key (m) Number

No records found in the selected databases for the surrounding properties.

Executive Summary: Summary By Data Source

DTNK - Delisted Fuel Tanks

A search of the DTNK database, dated Feb 28, 2022 has found that there are 2 DTNK site(s) within approximately 0.00 kilometers of the project property.

<u>Site</u>	<u>Address</u>	Distance (m)	Map Key
COMMERCIAL BURNER SERVICE A DIVISION OF COMMERCIAL BURNER MAINTENANCE LIMITED	10148 WARDEN AVE MARKHAM ON	0.0	<u>18</u>
COMMERCIAL BURNER SERVICE A DIVISION OF COMMERCIAL BURNER MAINTENANCE LIMITED	10148 WARDEN AVE MARKHAM ON	0.0	<u>18</u>

ECA - Environmental Compliance Approval

A search of the ECA database, dated Oct 2011- Apr 30, 2022 has found that there are 3 ECA site(s) within approximately 0.00 kilometers of the project property.

Site Berczy Warden Holdings Inc.	Address ON	Distance (m) 0.0	Map Key 2
Berczy Warden Holdings Inc.	ON	0.0	<u>5</u>
The Regional Municipality of York	Southwest Corner of Major Mackenzie and Warden Avenue Markham ON L3Y 6Z1	0.0	28

EHS - ERIS Historical Searches

A search of the EHS database, dated 1999-Mar 31, 2022 has found that there are 3 EHS site(s) within approximately 0.00 kilometers of the project property.

<u>Site</u>	<u>Address</u>	Distance (m)	<u>Map Key</u>
	10231 Warden Avenue Markham ON	0.0	<u>11</u>
	10726 Warden Avenue Markham ON L6C 1N3	0.0	<u>23</u>
	Warden Avenue Culvert Markham ON L6C 1M7	0.0	<u>31</u>

GEN - Ontario Regulation 347 Waste Generators Summary

A search of the GEN database, dated 1986-Feb 28, 2022 has found that there are 11 GEN site(s) within approximately 0.00 kilometers of the project property.

Site Brock & Sons Construction Ltd.	Address 10620 Warden Ave. Markham ON L6C 1N3	Distance (m) 0.0	<u>Map Key</u> <u>14</u>
Brock & Sons Construction Ltd.	10620 Warden Ave. Markham ON L6C 1N3	0.0	<u>14</u>
Brock & Sons Construction Ltd.	10620 Warden Ave. Markham ON L6C 1N3	0.0	<u>14</u>
Brock & Sons Construction Ltd.	10620 Warden Ave. Markham ON L6C 1N3	0.0	<u>14</u>
Brock & Sons Construction Ltd.	10620 Warden Ave. Markham ON L6C 1N3	0.0	<u>14</u>
Brock & Sons Construction Ltd.	10620 Warden Ave. Markham ON L6C 1N3	0.0	<u>14</u>
Brock & Sons Construction Ltd.	10620 Warden Ave. Markham ON L6C 1N3	0.0	<u>14</u>

<u>Site</u>	<u>Address</u>	Distance (m)	<u>Map Key</u>
Brock & Sons Construction Ltd.	10620 Warden Ave. Markham ON	0.0	<u>14</u>
Brock & Sons Construction Ltd.	10620 Warden Ave. Markham ON L6C 1N3	0.0	<u>14</u>
Brock & Sons Construction Ltd.	10620 Warden Ave. Markham ON L6C 1N3	0.0	14
Brock & Sons Construction Ltd.	10620 Warden Ave. Markham ON L6C 1N3	0.0	<u>14</u>

PRT - Private and Retail Fuel Storage Tanks

A search of the PRT database, dated 1989-1996* has found that there are 1 PRT site(s) within approximately 0.00 kilometers of the project property.

Site	<u>Address</u>	Distance (m)	<u>Map Key</u>
COMMERCIAL BURNER	10148 WARDEN AV	0.0	18
MAINTENANCE LTD	MARKHAM ON L6C 1N3		

SPL - Ontario Spills

A search of the SPL database, dated 1988-Sep 2020; Dec 2020-Mar 2021 has found that there are 2 SPL site(s) within approximately 0.00 kilometers of the project property.

<u>Site</u>	<u>Address</u>	Distance (m)	<u>Map Key</u>
UNKNOWN	WARDEN RD AND MAJOR MACKENZIE MARKHAM TOWN ON	0.0	<u>28</u>
MOTOR VEHICLE	WARDEN AVE. & MAJOR MACKENZIE MOTOR VEHICLE (OPERATING FLUID) MARKHAM TOWN ON	0.0	<u>28</u>

WWIS - Water Well Information System

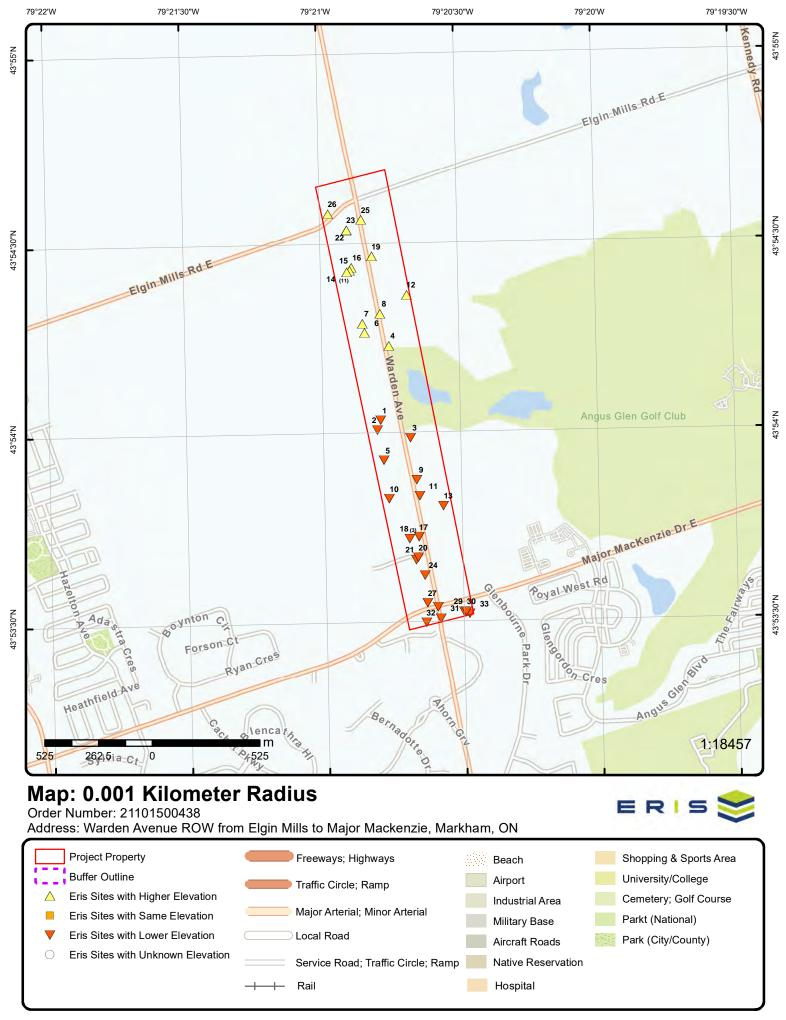
A search of the WWIS database, dated Sep 30, 2021 has found that there are 25 WWIS site(s) within approximately 0.00 kilometers of the project property.

<u>Site</u>	Address ELGIN MILLS RD. E/ WARDEN AVE MARKHAM ON Well ID: 7224880	Distance (m) 0.0	Map Key 1
	WARDEN AVENUE NORTH OF MAJOR MACKENZIE lot 23 con 5 Markham ON Well ID: 7129457	0.0	<u>3</u>
	WARDEN lot 21 con 5 MARKHAM ON Well ID: 7206236	0.0	<u>4</u>
	lot 24 con 4 ON <i>Well ID</i> : 6922583	0.0	<u>6</u>
	ELGIN MILLS RD. E / WARDEN AVE MARKHAM ON Well ID: 7224878	0.0	<u>7</u>
	lot 24 con 5 ON <i>Well ID:</i> 6919168	0.0	<u>8</u>
	ANGUS GLEN 10231 WARDEN AVE. MARKHAM ON Well ID: 7260026	0.0	9
	lot 22 con 4 ON Well ID: 6903369	0.0	<u>10</u>
	WARDEN AVE lot 24 con 5 Markham ON Well ID: 7190781	0.0	<u>12</u>
	ON <i>Well ID:</i> 7373834	0.0	<u>13</u>
	lot 23 con 4 ON	0.0	<u>15</u>

Site	Address	Distance (m)
	Well ID: 6923540	

Address Well ID: 6923540	Distance (m)	<u>Map Key</u>
ELGIN MILLS RD. E / WARDEN AVE. MARKHAM ON	0.0	<u>16</u>
Well ID: 7224871		
lot 21 con 4 ON	0.0	<u>17</u>
Well ID: 6923597		
ON	0.0	<u>19</u>
Well ID: 7260112		
lot 21 con 4 ON	0.0	<u>20</u>
Well ID : 6924955		
HERITAGE HILL lot 3 con 4 RICHMOND HILL ON	0.0	<u>21</u>
Well ID: 6929528		
lot 25 con 4 ON	0.0	<u>22</u>
Well ID: 6915049		
lot 21 con 4 ON	0.0	<u>24</u>
Well ID: 6917614		
WARDEN AVE. Markham ON	0.0	<u>25</u>
Well ID: 7208224		
lot 25 con 5 ON	0.0	<u>26</u>
Well ID: 6919926		
lot 21 con 4 ON	0.0	<u>27</u>
Well ID: 6903368		
lot 20 con 5 ON	0.0	<u>29</u>
Well ID: 6911860		

Site	<u>Address</u>	Distance (m)	Map Key
	lot 20 con 5 ON	0.0	<u>30</u>
	Well ID: 6911440		
	lot 20 con 4 ON	0.0	<u>32</u>
	Well ID : 6919813		
	3803 MAJOR MACKENZIE DR Markham ON	0.0	<u>33</u>
	Well ID: 7230120		

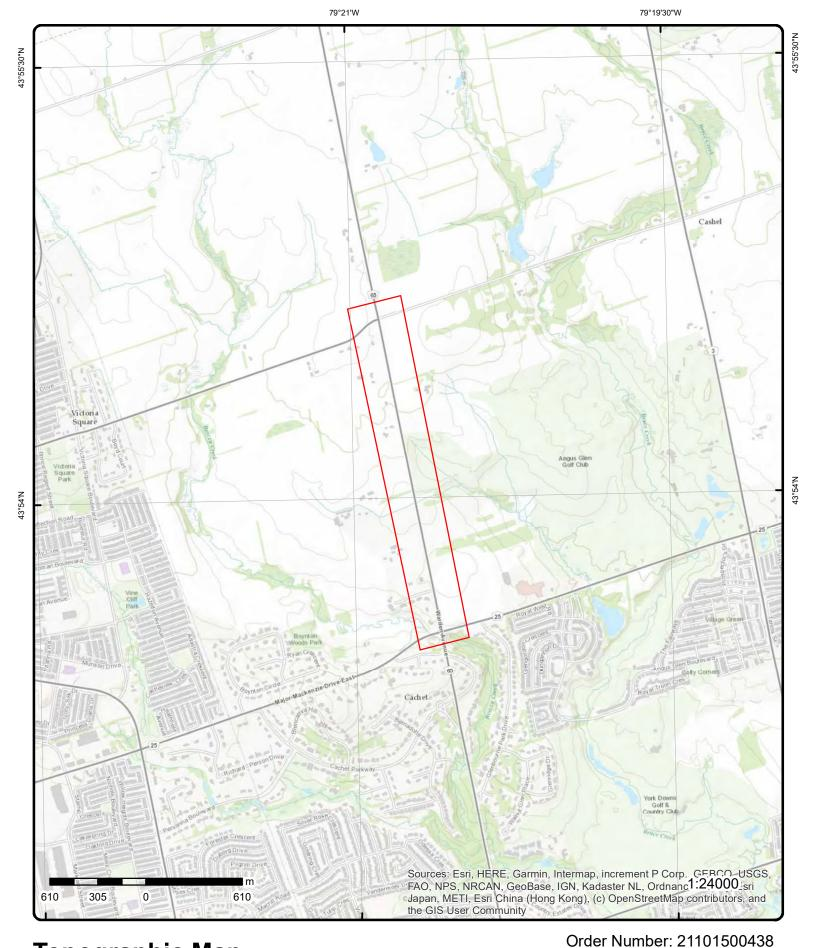




Aerial Year: 2019 Order Number: 21101500438

Address: Warden Avenue ROW from Elgin Mills to Major Mackenzie, Markham,





Topographic Map

Address: Warden Avenue ROW from Elgin Mills to Major Mackenzie, ON



© ERIS Information Limited Partnership

Detail Report

Map Key Number of Direction/ Elev/Diff Site DB Records Distance (m) (m) 1 of 1 SW/0.0 216.3 / -3.60 ELGIN MILLS RD. E/ WARDEN AVE 1 **WWIS** MARKHAM ON Well ID: 7224880 Data Entry Status: Construction Date: Data Src: Primary Water Use: Date Received: 7/31/2014 Monitoring Sec. Water Use: Selected Flag: TRUE Final Well Status: **Observation Wells** Abandonment Rec: Water Type: Contractor: 7472 Casing Material: Form Version: Audit No: Z189519 Owner: A163655 Street Name: ELGIN MILLS RD. E/ WARDEN AVE Tag: Construction County: YORK AND TORONTO Method: Elevation (m): Municipality: MARKHAM TOWN (MARKHAM TWP) Elevation Reliability: Site Info: Depth to Bedrock: Lot: Well Depth: Concession: Overburden/Bedrock: Concession Name: Pump Rate: Easting NAD83: Static Water Level: Northing NAD83: Flowing (Y/N): Zone: UTM Reliability: Flow Rate: Clear/Cloudy: PDF URL (Map):

Additional Detail(s) (Map)

 Well Completed Date:
 2014/05/20

 Year Completed:
 2014

 Depth (m):
 20.1

 Latitude:
 43.9005322520269

 Longitude:
 -79.3465610578696

Path:

Bore Hole Information

Bore Hole ID: 1005005074 **DP2BR:**

Spatial Status: Code OB: Code OB Desc: Open Hole: Cluster Kind:

Date Completed: 20-May-2014 00:00:00

Remarks: Elevrc Desc:

Location Source Date:

Improvement Location Source: Improvement Location Method: Source Revision Comment: Supplier Comment: Elevation: Elevrc:

Zone: 17
East83: 632785.00
North83: 4862154.00
Org CS: UTM83
UTMRC: 4

UTMRC Desc: margin of error : 30 m - 100 m

Order No: 21101500438

Location Method: wwr

Map Key Number of Direction/ Elev/Diff Site DB
Records Distance (m) (m)

Overburden and Bedrock

Materials Interval

Formation ID: 1005266983

 Layer:
 3

 Color:
 6

 General Color:
 BROWN

 Mat1:
 08

 Most Common Material:
 FINE SAND

 Mat2:
 11

 Mat2 Desc:
 GRAVEL

 Mat3:
 79

 Mat3 Desc:
 PACKED

 Formation Top Depth:
 4.599999904632568

 Formation End Depth:
 9.19999809265137

Formation End Depth UOM: m

Overburden and Bedrock Materials Interval

Formation ID: 1005266984

 Layer:
 4

 Color:
 2

 General Color:
 GREY

 Mat1:
 06

 Most Common Material:
 SILT

 Mat2:
 08

 Mat2 Desc:
 FINE SAND

Mat3: 66
Mat3 Desc: DENSE

 Formation Top Depth:
 9.199999809265137

 Formation End Depth:
 20.100000381469727

Formation End Depth UOM: m

Overburden and Bedrock

Materials Interval

Formation ID: 1005266981

Layer: 6 Color: **BROWN** General Color: 02 Mat1: Most Common Material: **TOPSOIL** 06 Mat2: Mat2 Desc: SILT Mat3: 77 Mat3 Desc: LOOSE Formation Top Depth: 0.0 Formation End Depth: 1.5 Formation End Depth UOM: m

Overburden and Bedrock

Materials Interval

Formation ID: 1005266982

Layer: 2 **Color:** 6

 General Color:
 BROWN

 Mat1:
 06

 Most Common Material:
 SILT

 Mat2:
 08

Mat2 Desc: FINE SAND

Map Key Number of Direction/ Elev/Diff Site DB Records Distance (m) (m)

 Mat3:
 79

 Mat3 Desc:
 PACKED

 Formation Top Depth:
 1.5

Formation End Depth: 4.599999904632568

Formation End Depth UOM: m

Annular Space/Abandonment

Sealing Record

Plug ID: 1005266992

Layer: 2

 Plug From:
 16.799999237060547

 Plug To:
 20.100000381469727

Plug Depth UOM:

Annular Space/Abandonment

Sealing Record

Plug ID: 1005266991

Layer: 1 0.0

Plug To: 16.799999237060547

Plug Depth UOM: m

Method of Construction & Well

<u>Use</u>

Method Construction ID: 1005266990

Method Construction Code:6Method Construction:Boring

Other Method Construction:

Pipe Information

Pipe ID: 1005266980

Casing No:

Comment: Alt Name:

Construction Record - Casing

Casing ID: 1005266987

Layer: 1 Material: 5

Open Hole or Material: PLASTIC
Depth From: 0.0

 Depth To:
 17.100000381469727

 Casing Diameter:
 5.199999809265137

Casing Diameter UOM: cm
Casing Depth UOM: m

Construction Record - Screen

Screen ID: 1005266988

Layer: 1 **Slot:** 10

 Screen Top Depth:
 17.100000381469727

 Screen End Depth:
 20.100000381469727

Screen Material: 5
Screen Depth UOM: m
Screen Diameter UOM: cm

Number of Direction/ Elev/Diff Site DΒ Map Key Records Distance (m) (m)

Screen Diameter: 6.400000095367432

Water Details

Water ID: 1005266986

Layer: Kind Code: Kind:

Water Found Depth: Water Found Depth UOM: m

Hole Diameter

Hole ID: 1005266985 Diameter: 21.0 Depth From: 0.0

20.100000381469727 Depth To:

Hole Depth UOM: m Hole Diameter UOM: cm

2 1 of 1 SW/0.0 216.0 / -3.84 Berczy Warden Holdings Inc. **ECA**

ON

City:

MOE District:

Longitude:

Geometry X:

Geometry Y:

Latitude:

York-Durham

43.90011196

-79.34675947

6809

WARDEN AVENUE NORTH OF MAJOR

Order No: 21101500438

-8832840.8602000009

5449997.2683999976

7074-C7RJ63 Approval No: Approval Date: 2021-10-15 Status: Issued Record Type: **PTTW**

Link Source: IDS SWP Area Name: Toronto

Approval Type: **PTTW** Project Type: PTTW

Business Name: Berczy Warden Holdings Inc.

Address: Full Address:

Full PDF Link: https://www.accessenvironment.ene.gov.on.ca/instruments/7221-C5MHH4-36.pdf

Lot 23, Concession 4, Geographic Township of Markham PDF Site Location:

Markham, Regional Municipality of York

212.4 / -7.50 WARDEN AVENUE NORTH OF MAJOR 1 of 1 SSE/0.0 3 **WWIS**

MACKENZIE lot 23 con 5

Markham ON

Abandonment Rec:

Contractor:

Owner:

Form Version:

Street Name:

Well ID: 7129457 Data Entry Status:

Construction Date: Data Src: 9/10/2009 Primary Water Use: Monitoring and Test Hole Date Received: TRUE Selected Flag:

Sec. Water Use: Final Well Status: **Observation Wells**

Water Type:

Casing Material:

Z096744 Audit No:

A079818 Tag:

MACKENZIE Construction

County: YORK AND TORONTO Method: MARKHAM TOWN (MARKHAM TWP) Elevation (m): Municipality:

Elevation Reliability: Site Info: 023 Depth to Bedrock: Lot: Well Depth: Concession: 05

Overburden/Bedrock: CON Concession Name:

Pump Rate: Easting NAD83:

DΒ Map Key Number of Direction/ Elev/Diff Site Records Distance (m) (m)

Static Water Level: Northing NAD83:

Flowing (Y/N): Zone:

Flow Rate: UTM Reliability: Clear/Cloudy:

https://d2khazk8e83rdv.cloudfront.net/moe_mapping/downloads/2Water/Wells_pdfs/712\7129457.pdf PDF URL (Map):

Additional Detail(s) (Map)

Well Completed Date: 2009/06/30 2009 Year Completed: Depth (m): 9.144

43.8997499449648 Latitude: Longitude: -79.3447647651631 Path: 712\7129457.pdf

Bore Hole Information

Bore Hole ID: 1002718396 Elevation: DP2BR: Elevrc:

Spatial Status: Zone: 17 632931.00 Code OB: East83: Code OB Desc: North83: 4862070.00 Open Hole: UTM83 Org CS: Cluster Kind: UTMRC:

Date Completed: **UTMRC Desc:** margin of error: 10 - 30 m 30-Jun-2009 00:00:00

Location Method:

wwr

Order No: 21101500438

Remarks:

Elevrc Desc:

Location Source Date:

Improvement Location Source: Improvement Location Method: **Source Revision Comment:**

Supplier Comment:

Overburden and Bedrock

Materials Interval

Formation ID: 1002843699

Layer: 8 Color: General Color: **BLACK** 02 Mat1: Most Common Material: **TOPSOIL**

Mat2: Mat2 Desc: Mat3: Mat3 Desc:

Formation Top Depth: 0.0 Formation End Depth: 1.0 Formation End Depth UOM: ft

Overburden and Bedrock

Materials Interval

1003429414 Formation ID:

Layer: 2 Color: General Color: **GREY** Mat1: 06 Most Common Material: SILT Mat2: 28 SAND Mat2 Desc:

DΒ Map Key Number of Direction/ Elev/Diff Site Records Distance (m) (m)

Mat3: 13

Mat3 Desc: **BOULDERS** Formation Top Depth: 12.0 Formation End Depth: 30.0 Formation End Depth UOM: ft

Overburden and Bedrock

Materials Interval

Formation ID: 1003429412

Layer: 2 Color: **BROWN** General Color: Mat1: 05 Most Common Material: CLAY Mat2: 06 Mat2 Desc: SILT

Mat3: Mat3 Desc:

Formation Top Depth: 1.0 Formation End Depth: 10.0 Formation End Depth UOM: ft

Overburden and Bedrock

Materials Interval

Formation ID: 1003429413

Layer: 3 Color: 2 General Color: **GREY** Mat1: 28 SAND Most Common Material:

Mat2: Mat2 Desc:

Mat3:

WATER-BEARING Mat3 Desc:

Formation Top Depth: 10.0 Formation End Depth: 12.0 Formation End Depth UOM: ft

Annular Space/Abandonment

Sealing Record

1003429415 Plug ID:

2 Layer: Plug From: 23.0 Plug To: 30.0 Plug Depth UOM:

Annular Space/Abandonment

Sealing Record

Plug ID: 1002843701

Layer: Plug From: 0.0 Plug To: 23.0 Plug Depth UOM: ft

Method of Construction & Well

<u>Use</u>

Method Construction ID: 1002843705

DB Map Key Number of Direction/ Elev/Diff Site Records Distance (m) (m)

Method Construction Code:

Method Construction: Other Method **AUGER** Other Method Construction:

Pipe Information

Pipe ID: 1002843698

Casing No: Comment: Alt Name:

Construction Record - Casing

1002843703 Casing ID:

Layer: Material: 5

Open Hole or Material: **PLASTIC** Depth From: 0.0 Depth To: 25.0 Casing Diameter: 2.0 Casing Diameter UOM: inch Casing Depth UOM: ft

Construction Record - Screen

Screen ID: 1002843704

Layer: Slot: .01 25.0 Screen Top Depth: Screen End Depth: 30.0 Screen Material: 5 Screen Depth UOM: ft Screen Diameter UOM: inch Screen Diameter: 2.0

Water Details

Water ID: 1002843702

Layer: Kind Code: Kind:

Water Found Depth:

Water Found Depth UOM:

Hole Diameter

Hole ID: 1002843700 Diameter: 8.0 0.0 Depth From: Depth To: 30.0 Hole Depth UOM: ft Hole Diameter UOM: inch

220.8 / 0.92 WARDEN lot 21 con 5 N/0.0 4 1 of 1 **WWIS** MARKHAM ON

Well ID: 7206236 **Construction Date:**

Primary Water Use: Not Used

Sec. Water Use: Final Well Status: Abandoned-Other Data Src: Date Received: 8/15/2013 TRUE Selected Flag:

Abandonment Rec: Yes

Data Entry Status:

Map Key Number of Direction/ Elev/Diff Site DB Records Distance (m) (m)

Contractor:

5459

Order No: 21101500438

Water Type:

Casing Material:Form Version:7Audit No:Z168259Owner:

Tag: Street Name: WARDEN
Construction County: YORK AND

Construction

Method:

Elevation (m):

County:

YORK AND TORONTO

Municipality:

MARKHAM TOWN (MA

Elevation (m):Municipality:MARKHAM TOWN (MARKHAM TWP)Elevation Reliability:Site Info:Depth to Bedrock:Lot:021

Well Depth: Concession: 05
Overburden/Bedrock: Concession Name: CON
Pump Rate: Easting NAD83:

Static Water Level: Northing NAD83: Flowing (Y/N): Zone:

Flow Rate: UTM Reliability: Clear/Cloudy:

PDF URL (Map): https://d2khazk8e83rdv.cloudfront.net/moe_mapping/downloads/2Water/Wells_pdfs/720\7206236.pdf

Additional Detail(s) (Map)

Well Completed Date: 2013/07/18
Year Completed: 2013

Depth (m):

 Latitude:
 43.9038191912718

 Longitude:
 -79.3459844115529

 Path:
 720\7206236.pdf

Bore Hole Information

 Bore Hole ID:
 1004511630
 Elevation:

 DP2BR:
 Elevrc:

 DP2BR:
 Elevrc:

 Spatial Status:
 Zone:
 17

 Code OB:
 East83:
 632824.00

 Code OB Desc:
 North83:
 4862520.00

 Open Hole:
 Org CS:
 UTM83

Date Completed:18-Jul-2013 00:00:00UTMRC Desc:margin of error : 30 m - 100 m

UTMRC:

Remarks: Location Method: wwr

Elevrc Desc:

Cluster Kind:

Location Source Date:

Improvement Location Source: Improvement Location Method: Source Revision Comment:

Supplier Comment:

Annular Space/Abandonment

Sealing Record

Plug ID: 1004985371

 Layer:
 1

 Plug From:
 5.0

 Plug To:
 0.0

 Plug Depth UOM:
 ft

Annular Space/Abandonment

Sealing Record

Plug ID: 1004985372

 Layer:
 2

 Plug From:
 10.0

 Plug To:
 5.0

DB Map Key Number of Direction/ Elev/Diff Site Records Distance (m) (m)

Plug Depth UOM:

Annular Space/Abandonment

Sealing Record

Plug ID: 1004985373

ft

Layer: 16.0 Plug From: Plug To: 10.0 Plug Depth UOM: ft

Method of Construction & Well

Method Construction ID: 1004985370

Method Construction Code: Method Construction: Other Method Construction:

Pipe Information

1004985363 Pipe ID:

Casing No:

Comment: Alt Name:

Construction Record - Casing

Casing ID: 1004985367

Layer: Material: 5

PLASTIC Open Hole or Material:

Depth From:

Depth To:

Casing Diameter: 2.0 Casing Diameter UOM: inch Casing Depth UOM: ft

Construction Record - Screen

Screen ID: 1004985368

Layer: Slot:

Screen Top Depth: Screen End Depth: Screen Material: Screen Depth UOM: ft Screen Diameter UOM: inch

Screen Diameter:

Water Details

Water ID: 1004985366

Layer: Kind Code: Kind:

Water Found Depth:

Water Found Depth UOM: ft

Hole Diameter

Number of Elev/Diff Site DΒ Map Key Direction/ Records Distance (m) (m)

Hole ID: 1004985365 Diameter: 2.0 Depth From: 16.0 Depth To: 0.0 Hole Depth UOM: ft Hole Diameter UOM: inch

SSW/0.0 214.8 / -5.11 5 1 of 1 Berczy Warden Holdings Inc. **ECA**

ON

City:

MOE District:

Lonaitude:

Geometry X:

Geometry Y:

Latitude:

York-Durham

43.89877457

-79.34642294

-8832803.3979000002

5449790.6538999956

Approval No: 7074-C7RJ63 Approval Date: 2021-10-15 Issued Status:

PTTW Record Type: IDS Link Source: SWP Area Name: **Toronto**

Approval Type: **PTTW** Project Type: **PTTW**

Business Name: Berczy Warden Holdings Inc.

Address: Full Address:

Full PDF Link: https://www.accessenvironment.ene.gov.on.ca/instruments/7221-C5MHH4-36.pdf

Lot 23, Concession 4, Geographic Township of Markham PDF Site Location:

Markham, Regional Municipality of York

NNW/0.0 223.9 / 3.99 1 of 1 lot 24 con 4 6 **WWIS** ON

Well ID: 6922583 **Construction Date:**

Primary Water Use: **Domestic**

Sec. Water Use:

Final Well Status: Water Supply

Water Type: Casing Material:

Audit No: 143793

Tag: Construction

Method: Elevation (m):

Elevation Reliability: Depth to Bedrock:

Well Depth:

Overburden/Bedrock:

Pump Rate: Static Water Level: Flowing (Y/N):

Flow Rate: Clear/Cloudy:

PDF URL (Map):

Data Src:

Data Entry Status:

5/27/1994 Date Received: Selected Flag: TRUE

Abandonment Rec:

3108 Contractor: Form Version:

Owner: Street Name:

YORK AND TORONTO County:

024

Municipality:

Site Info:

MARKHAM TOWN (MARKHAM TWP)

Order No: 21101500438

Lot:

Concession: 04 CON Concession Name:

Easting NAD83: Northing NAD83: Zone:

UTM Reliability:

https://d2khazk8e83rdv.cloudfront.net/moe_mapping/downloads/2Water/Wells_pdfs/692\6922583.pdf

Additional Detail(s) (Map)

Well Completed Date: 1994/05/13 Year Completed: 1994 Depth (m): 70.104

Latitude: 43.9043986216925 Longitude: -79.3474502317198 Path: 692\6922583.pdf

DB Map Key Number of Direction/ Elev/Diff Site Records Distance (m) (m)

Bore Hole Information

Bore Hole ID: 10512886

DP2BR: Spatial Status: Code OB: Code OB Desc: Open Hole: Cluster Kind:

13-May-1994 00:00:00 Date Completed:

Remarks: Elevrc Desc:

Location Source Date:

Improvement Location Source: Improvement Location Method: Source Revision Comment: Supplier Comment:

Overburden and Bedrock

Materials Interval

Formation ID: 932815192

Layer: Color: General Color: **BLUE** Mat1: 05 Most Common Material: CLAY

Mat2: Mat2 Desc: Mat3: Mat3 Desc:

22.0 Formation Top Depth: Formation End Depth: 179.0 Formation End Depth UOM:

Overburden and Bedrock

Materials Interval

Formation ID: 932815189

Layer:

Color:

General Color:

02 Mat1:

TOPSOIL Most Common Material:

Mat2: Mat2 Desc: Mat3: Mat3 Desc:

0.0 Formation Top Depth: Formation End Depth: 3.0 Formation End Depth UOM: ft

Overburden and Bedrock

Materials Interval

932815193 Formation ID:

Layer: 5 Color: 3 General Color: **BLUE** Mat1: 05 CLAY Most Common Material:

Elevation:

Elevrc:

17 East83: 632705.00 4862582.00 North83: Org CS: N83 UTMRC:

margin of error: 30 m - 100 m UTMRC Desc:

Location Method:

 Mat2:
 28

 Mat2 Desc:
 SAND

Mat3: Mat3 Desc:

Formation Top Depth: 179.0 Formation End Depth: 215.0 Formation End Depth UOM: ft

Overburden and Bedrock Materials Interval

Formation ID: 932815194

 Layer:
 6

 Color:
 3

 General Color:
 BLUE

 Mat1:
 28

 Most Common Material:
 SAND

Mat2: Mat2 Desc: Mat3: Mat3 Desc:

Formation Top Depth: 215.0 Formation End Depth: 230.0 Formation End Depth UOM: ft

Overburden and Bedrock

Materials Interval

Formation ID: 932815191

 Layer:
 3

 Color:
 6

 General Color:
 BROWN

 Mat1:
 05

 Most Common Material:
 CLAY

 Mat2:
 11

 Mat2 Desc:
 GRAVEL

Mat2 Desc: Mat3: Mat3 Desc:

Formation Top Depth: 19.0
Formation End Depth: 22.0
Formation End Depth UOM: ft

Overburden and Bedrock

Materials Interval

Formation ID: 932815190

Layer: 2 **Color:** 6

 General Color:
 BROWN

 Mat1:
 05

 Most Common Material:
 CLAY

 Mat2:
 28

 Mat2 Desc:
 SAND

Mat3: Mat3 Desc:

Formation Top Depth: 3.0
Formation End Depth: 19.0
Formation End Depth UOM: ft

Annular Space/Abandonment

Sealing Record

Plug ID: 933215234

 Layer:
 1

 Plug From:
 0.0

 Plug To:
 20.0

 Plug Depth UOM:
 ft

Annular Space/Abandonment

Sealing Record

 Plug ID:
 933215235

 Layer:
 2

 Plug From:
 20.0

 Plug To:
 219.0

 Plug Depth UOM:
 ft

Method of Construction & Well

<u>Use</u>

Method Construction ID: 966922583

Method Construction Code:

Method Construction: Rotary (Convent.)

Other Method Construction:

Pipe Information

Pipe ID: 11061456

Casing No:

Comment: Alt Name:

Construction Record - Casing

Casing ID: 930827147

Layer: 1
Material: 1
Open Hole or Material: STEEL

Depth From:

Depth To: 219.0
Casing Diameter: 6.0
Casing Diameter UOM: inch
Casing Depth UOM: ft

Construction Record - Screen

Screen ID: 933398592

 Layer:
 1

 Slot:
 008

 Screen Top Depth:
 221.0

 Screen End Depth:
 228.0

Screen Material:

Screen Depth UOM: ft Screen Diameter UOM: inch Screen Diameter: 6.0

Results of Well Yield Testing

Pump Test ID: 996922583

Pump Set At:

Static Level:43.0Final Level After Pumping:150.0Recommended Pump Depth:150.0

Order No: 21101500438

Map Key Numbe Record		Elev/Diff (m)	Site	DB
Pumping Rate: Flowing Rate: Recommended Pump R Levels UOM: Rate UOM: Water State After Test: Water State After Test: Pumping Test Method: Pumping Duration HR: Pumping Duration MIN: Flowing:	ft GPM Code: 1 CLEAR 1 1			
Draw Down & Recovery	!			
Pump Test Detail ID: Test Type: Test Duration: Test Level: Test Level UOM:	934635158 Recovery 30 47.0 ft			
Draw Down & Recovery	!			
Pump Test Detail ID: Test Type: Test Duration: Test Level: Test Level UOM:	934884201 Recovery 45 43.0 ft			
Draw Down & Recovery	<u>'</u>			
Pump Test Detail ID: Test Type: Test Duration: Test Level: Test Level UOM:	935149008 Recovery 60 43.0 ft			
Water Details				
Water ID: Layer: Kind Code: Kind: Water Found Depth: Water Found Depth UO	934005301 1 1 FRESH 215.0 M : ft			
<u>7</u> 1 of 1	NNW/0.0	223.8 / 3.97	ELGIN MILLS RD. E / MARKHAM ON	WARDEN AVE WWIS
Well ID: Construction Date: Primary Water Use: Sec. Water Use: Final Well Status: Water Type: Casing Material: Audit No: Tag: Construction Method:	7224878 Monitoring Observation Wells Z189521 A163651		Data Entry Status: Data Src: Date Received: Selected Flag: Abandonment Rec: Contractor: Form Version: Owner: Street Name: County:	7/31/2014 TRUE 7472 7 ELGIN MILLS RD. E / WARDEN AVE YORK AND TORONTO

Municipality: Site Info:

MARKHAM TOWN (MARKHAM TWP)

Order No: 21101500438

Method:

Elevation (m): Elevation Reliability:

Depth to Bedrock: Well Depth:

Overburden/Bedrock: Pump Rate: Static Water Level:

Flowing (Y/N): Flow Rate: Clear/Cloudy:

PDF URL (Map):

Lot:

Concession: Concession Name: Easting NAD83: Northing NAD83:

Zone:

UTM Reliability:

Additional Detail(s) (Map)

Well Completed Date: 2014/05/20 Year Completed: 2014 Depth (m): 10.6

Latitude: 43.9048144180442 -79.3475632537038 Longitude:

Path:

Bore Hole Information

Bore Hole ID: 1005005038

DP2BR: Spatial Status: Code OB: Code OB Desc: Open Hole: Cluster Kind:

Date Completed: 20-May-2014 00:00:00

Remarks:

Elevrc Desc:

Location Source Date:

Improvement Location Source: Improvement Location Method: Source Revision Comment:

Supplier Comment:

Overburden and Bedrock

Materials Interval

Formation ID: 1005266327

Layer: 6 Color: General Color: **BROWN** Mat1: 02 **TOPSOIL** Most Common Material: Mat2: 06

Mat2 Desc: SILT Mat3: 77 LOOSE Mat3 Desc: Formation Top Depth: 0.0 Formation End Depth: 1.5 Formation End Depth UOM: m

Overburden and Bedrock

Materials Interval

Formation ID: 1005266329

Layer: 3 Color: General Color: **BROWN** Elevation: Elevrc:

Zone: 17 632695.00 East83:

North83: 4862628.00 UTM83 Org CS: **UTMRC**:

UTMRC Desc: margin of error: 30 m - 100 m

Order No: 21101500438

Location Method: wwr

Mat1: 08

 Most Common Material:
 FINE SAND

 Mat2:
 11

 Mat2 Desc:
 GRAVEL

 Mat3:
 79

 Mat3 Desc:
 PACKED

 Formation Top Depth:
 4.599999904632568

 Formation End Depth:
 10.600000381469727

Formation End Depth UOM:

Overburden and Bedrock

Materials Interval

Formation ID: 1005266328

 Layer:
 2

 Color:
 6

 General Color:
 BROWN

 Mat1:
 06

 Most Common Material:
 SILT

 Mat2:
 08

 Mat2 Desc:
 FINE SAND

 Mat3:
 79

 Mat3 Desc:
 PACKED

 Formation Top Depth:
 1.5

Formation End Depth: 4.599999904632568

Formation End Depth UOM: m

Annular Space/Abandonment

Sealing Record

Plug ID: 1005266337

Layer: 2

Plug From: 6.699999809265137

Plug To: 10.0 Plug Depth UOM: m

Annular Space/Abandonment

Sealing Record

Plug ID: 1005266336

Plug To: 6.699999809265137

Plug Depth UOM: m

Method of Construction & Well

<u>Use</u>

Method Construction ID: 1005266335

Method Construction Code:6Method Construction:Boring

Other Method Construction:

Pipe Information

Pipe ID: 1005266326

Casing No:

Comment: Alt Name:

Construction Record - Casing

Casing ID: 1005266332

 Layer:
 1

 Material:
 5

 Open Hole or Material:
 PLASTIC

 Depth From:
 0.0

 Depth To:
 7.0

Casing Diameter: 5.199999809265137

Casing Diameter UOM: cm
Casing Depth UOM: m

Construction Record - Screen

Screen ID: 1005266333

 Layer:
 1

 Slot:
 10

 Screen Top Depth:
 7.0

 Screen End Depth:
 10.0

 Screen Material:
 5

 Screen Depth UOM:
 m

 Screen Diameter UOM:
 cm

Screen Diameter: 6.400000095367432

Water Details

Water ID: 1005266331

Layer: Kind Code: Kind:

Water Found Depth:
Water Found Depth UOM:

Hole Diameter

 Hole ID:
 1005266330

 Diameter:
 21.0

 Depth From:
 0.0

 Depth To:
 10.0

 Hole Depth UOM:
 m

 Hole Diameter UOM:
 cm

8 1 of 1 NNW/0.0 223.8 / 3.94 lot 24 con 5 ON WWIS

Well ID: 6919168 Data Entry Status:
Construction Date: Data Src:

 Primary Water Use:
 Livestock
 Date Received:
 12/23/1987

 Sec. Water Use:
 Selected Flag:
 TRUE

Final Well Status: Water Supply

Abandonment Rec:

Water Type: 5459

Water Type: Contractor: 5459
Casing Material: Form Version: 1

 Casing Material:
 Form Version:
 1

 Audit No:
 09826
 Owner:

 Tag:
 Street Name:

Construction County: YORK AND TORONTO Method:

Elevation (m):Municipality:MARKHAM TOWN (MARKHAM TWP)Elevation Reliability:Site Info:

 Depth to Bedrock:
 Lot:
 024

 Well Depth:
 Concession:
 05

 Overburden/Bedrock:
 Concession Name:
 CON

Overburden/Bedrock: Concession Name: COI
Pump Rate: Easting NAD83:
Static Water Level: Northing NAD83:

Flowing (Y/N): Zone:

Flow Rate: UTM Reliability:

Clear/Cloudy: PDF URL (Map):

https://d2khazk8e83rdv.cloudfront.net/moe_mapping/downloads/2Water/Wells_pdfs/691\6919168.pdf

3

Additional Detail(s) (Map)

 Well Completed Date:
 1987/07/20

 Year Completed:
 1987

 Depth (m):
 54.864

 Latitude:
 43.9052399243479

 Longitude:
 -79.3464805353908

 Path:
 691\6919168.pdf

Bore Hole Information

Bore Hole ID: 10509492 Elevation: DP2BR: Elevrc:

 Spatial Status:
 Zone:
 17

 Code OB:
 East83:
 632781.00

 Code OB Desc:
 North83:
 4862677.00

Open Hole: Org CS: Cluster Kind: UTMRC:

 Date Completed:
 20-Jul-1987 00:00:00
 UTMRC Desc:
 margin of error : 10 - 30 m

Remarks: Location Method: 9

Lievrc Desc:

Location Source Date:

Improvement Location Source: Improvement Location Method: Source Revision Comment:

Supplier Comment:

Overburden and Bedrock

Materials Interval

Formation ID: 932794841

 Layer:
 1

 Color:
 6

 General Color:
 BROWN

 Mat1:
 05

 Most Common Material:
 CLAY

 Mat2:
 81

 Mat2 Desc:
 SANDY

Mat3: Mat3 Desc:

Formation Top Depth: 0.0 Formation End Depth: 7.0 Formation End Depth UOM: ft

Overburden and Bedrock

Materials Interval

 Formation ID:
 932794842

 Layer:
 2

 Color:
 2

 General Color:
 GREY

 Mat1:
 05

Mat1:05Most Common Material:CLAYMat2:18

Mat2 Desc: SANDSTONE

Mat3:

Mat3 Desc:

Formation Top Depth: 7.0
Formation End Depth: 28.0
Formation End Depth UOM: ft

Overburden and Bedrock

Materials Interval

Formation ID: 932794844

 Layer:
 4

 Color:
 2

 General Color:
 GREY

 Mat1:
 05

 Most Common Material:
 CLAY

 Mat2:
 18

Mat2 Desc: SANDSTONE

Mat3:

Mat3 Desc:

Formation Top Depth: 132.0 Formation End Depth: 146.0 Formation End Depth UOM: ft

Overburden and Bedrock

Materials Interval

Formation ID: 932794845

 Layer:
 5

 Color:
 2

 General Color:
 GREY

 Mat1:
 28

 Most Common Material:
 SAND

 Mat2:
 62

 Mat2 Desc:
 CLEAN

Mat3: Mat3 Desc:

Formation Top Depth: 146.0 Formation End Depth: 180.0 Formation End Depth UOM: ft

Overburden and Bedrock

Materials Interval

Formation ID: 932794843

 Layer:
 3

 Color:
 2

 General Color:
 GREY

 Mat1:
 05

 Most Common Material:
 CLAY

 Mat2:
 06

 Mat2 Desc:
 SILT

Mat3: Mat3 Desc:

Formation Top Depth: 28.0 Formation End Depth: 132.0 Formation End Depth UOM: ft

Method of Construction & Well

<u>Use</u>

Method Construction ID: 966919168

Method Construction Code: 2

Method Construction: Rotary (Convent.)

Order No: 21101500438

Other Method Construction:

Pipe Information

 Pipe ID:
 11058062

 Casing No:
 1

Comment: Alt Name:

Construction Record - Casing

Casing ID:930823182Layer:1Material:1Open Hole or Material:STEELDepth From:30823182

Depth To: 154.0
Casing Diameter: 8.0
Casing Diameter UOM: inch
Casing Depth UOM: ft

Construction Record - Screen

Screen ID: 933396210 **Layer:** 1

 Slot:
 016

 Screen Top Depth:
 154.0

 Screen End Depth:
 179.0

Screen Material:

Screen Depth UOM: ft Screen Diameter UOM: inch Screen Diameter: 8.0

Results of Well Yield Testing

Pump Test ID: 996919168

Pump Set At: Static Level:

Final Level After Pumping: 154.0
Recommended Pump Depth: 300.0
Pumping Rate: 300.0

Flowing Rate:

Flowing:

Recommended Pump Rate: 150.0
Levels UOM: ft
Rate UOM: GPM
Water State After Test Code: 1
Water State After Test: CLEAR
Pumping Test Method: 1
Pumping Duration HR: 4
Pumping Duration MIN: 0

Draw Down & Recovery

 Pump Test Detail ID:
 934360041

 Test Type:
 Draw Down

 Test Duration:
 15

 Test Level:
 154.0

 Test Level UOM:
 ft

Draw Down & Recovery

Order No: 21101500438

No

 Pump Test Detail ID:
 934626701

 Test Type:
 Draw Down

 Test Duration:
 30

 Test Level:
 154.0

 Test Level UOM:
 ft

Draw Down & Recovery

 Pump Test Detail ID:
 935149337

 Test Type:
 Draw Down

 Test Duration:
 60

 Test Level:
 154.0

 Test Level UOM:
 ft

Draw Down & Recovery

 Pump Test Detail ID:
 934876480

 Test Type:
 Draw Down

 Test Duration:
 45

 Test Level:
 154.0

 Test Level UOM:
 ft

Water Details

Water ID: 934002119

 Layer:
 1

 Kind Code:
 1

 Kind:
 FRESH

 Water Found Depth:
 154.0

 Water Found Depth UOM:
 ft

9 1 of 1 SSE/0.0 216.8 / -3.12 ANGUS GLEN 10231 WARDEN AVE.
MARKHAM ON WWIS

Well ID: 7260026

Construction Date:

Primary Water Use: Monitoring

Sec. Water Use:
Final Well Status: 0

Water Type: Casing Material:

Audit No: Z175910 **Tag:** A177537

Construction
Method:
Elevation (m):
Elevation Reliability:
Depth to Bedrock:
Well Depth:

Overburden/Bedrock: Pump Rate: Static Water Level: Flowing (Y/N): Flow Rate: Clear/Cloudy:

PDF URL (Map):

Data Freima Otation

Data Entry Status: Data Src:

Date Received:3/30/2016Selected Flag:TRUE

Abandonment Rec:

Contractor: 6809 Form Version: 7

Owner:

Street Name: ANGUS GLEN 10231 WARDEN AVE.

County: YORK AND TORONTO

Municipality: MARKHAM TOWN (MARKHAM TWP)

Order No: 21101500438

Site Info: Lot: Concession: Concession Name: Easting NAD83: Northing NAD83:

Zone:

UTM Reliability:

Additional Detail(s) (Map)

Elevation:

17

633555.00

UTM83

4861911.00

margin of error: 30 m - 100 m

Elevrc:

North83:

Org CS:

UTMRC:

UTMRC Desc:

Location Method:

Zone: East83:

 Well Completed Date:
 2015/05/26

 Year Completed:
 2015

 Depth (m):
 20.8788

 Latitude:
 43.8982061728084

 Longitude:
 -79.3370378846942

Path:

Bore Hole Information

Bore Hole ID: 1005915292 **DP2BR:**

Spatial Status:
Code OB:
Code OB Desc:
Open Hole:
Cluster Kind:
Date Completed: 26-May-2015 00:00:00

Remarks: Elevrc Desc:

Location Source Date:

Improvement Location Source: Improvement Location Method: Source Revision Comment:

Supplier Comment:

Overburden and Bedrock

Materials Interval

Formation ID: 1006066655

 Layer:
 4

 Color:
 2

 General Color:
 GREY

 Mat1:
 28

 Most Common Material:
 SAND

Mat2: Mat2 Desc:

Mat3: 91

Mat3 Desc: WATER-BEARING

Formation Top Depth: 35.0
Formation End Depth: 39.0
Formation End Depth UOM: ft

Overburden and Bedrock

Materials Interval

Formation ID: 1006066653

 Layer:
 2

 Color:
 8

 General Color:
 BLACK

 Mat1:
 01

 Most Common Material:
 FILL

Mat2: Mat2 Desc: Mat3: Mat3 Desc:

Formation Top Depth: 5.0
Formation End Depth: 10.0
Formation End Depth UOM: ft

Overburden and Bedrock

Materials Interval

Formation ID: 1006066657

 Layer:
 6

 Color:
 2

 General Color:
 GREY

 Mat1:
 28

 Most Common Material:
 SAND

Mat2:

Mat2 Desc:

Mat3:28Mat3 Desc:SANDFormation Top Depth:58.0Formation End Depth:68.5Formation End Depth UOM:ft

Overburden and Bedrock

Materials Interval

Formation ID: 1006066654

 Layer:
 3

 Color:
 2

 General Color:
 GREY

 Mat1:
 34

 Most Common Material:
 TILL

 Mat2:
 13

 Mat2 Desc:
 BOULI

Mat2 Desc:BOULDERSMat3:66Mat3 Desc:DENSEFormation Top Depth:10.0Formation End Depth:35.0Formation End Depth UOM:ft

Overburden and Bedrock

Materials Interval

Formation ID: 1006066656

 Layer:
 5

 Color:
 2

 General Color:
 GREY

 Mat1:
 06

 Most Common Material:
 SILT

Mat2: Mat2 Desc:

Mat3:66Mat3 Desc:DENSEFormation Top Depth:39.0Formation End Depth:58.0Formation End Depth UOM:ft

Overburden and Bedrock

Materials Interval

Formation ID: 1006066652

 Layer:
 1

 Color:
 8

 General Color:
 BLACK

 Mat1:
 02

 Most Common Material:
 TOPSOIL

Mat2: Mat2 Desc: Mat3: Mat3 Desc:

Formation Top Depth: 0.0 Formation End Depth: 5.0

Formation End Depth UOM:

Annular Space/Abandonment

Sealing Record

Plug ID: 1006066667

Layer: 2

 Plug From:
 68.33300018310547

 Plug To:
 55.66699981689453

Plug Depth UOM: ft

Annular Space/Abandonment

Sealing Record

Plug ID: 1006066668

Layer:

Plug From: 55.66699981689453

Plug To: 49.5 Plug Depth UOM: ft

Annular Space/Abandonment

Sealing Record

Plug ID: 1006066669

 Layer:
 4

 Plug From:
 49.5

 Plug To:
 0.0

 Plug Depth UOM:
 ft

Annular Space/Abandonment

Sealing Record

Plug ID: 1006066666

Layer: 1

 Plug From:
 0.0

 Plug To:
 20.0

 Plug Depth UOM:
 ft

Method of Construction & Well

<u>Use</u>

Method Construction ID: 1006066665

Method Construction Code:

Method Construction: Diamond

Other Method Construction:

Pipe Information

Pipe ID: 1006066651

Casing No:

Comment: Alt Name:

Construction Record - Casing

Casing ID: 1006066662

Layer: 2 Material: 5

Open Hole or Material:PLASTICDepth From:0.0

58.33300018310547 Depth To:

Casing Diameter: Casing Diameter UOM: inch Casing Depth UOM: ft

Construction Record - Casing

1006066661 Casing ID:

Layer: 1 Material: Open Hole or Material: STEEL Depth From: 0.0 Depth To: 20.0 Casing Diameter: 5.0 Casing Diameter UOM: inch Casing Depth UOM: ft

Construction Record - Screen

Screen ID: 1006066663

Layer: 1 10 Slot:

68.33300018310547 Screen Top Depth: Screen End Depth: 58.33300018310547

Screen Material: 5 Screen Depth UOM: ft Screen Diameter UOM: inch Screen Diameter: 2.0

Water Details

1006066660 Water ID:

Layer: Kind Code:

Kind:

Water Found Depth: Water Found Depth UOM: ft

Hole Diameter

1006066659 Hole ID: Diameter: 4.5 Depth From: 20.0 68.5 Depth To: Hole Depth UOM: ft Hole Diameter UOM: inch

Hole Diameter

Hole ID: 1006066658

Diameter: 9.0 0.0 Depth From: Depth To: 20.0 Hole Depth UOM: ft Hole Diameter UOM: inch

10 1 of 1 S/0.0 217.8 / -2.12 lot 22 con 4 **WWIS** ON

6903369 Well ID: Data Entry Status:

Construction Date: Data Src: 1

DΒ Number of Direction/ Elev/Diff Site Map Key Records Distance (m) (m)

11/21/1961

Order No: 21101500438

Primary Water Use: Domestic Date Received:

Sec. Water Use: Selected Flag: TRUE Final Well Status: Water Supply Abandonment Rec:

4813 Water Type: Contractor: Casing Material: Form Version: 1

Audit No: Owner: Tag: Street Name:

YORK AND TORONTO Construction County: Method:

Elevation (m): Municipality: MARKHAM TOWN (MARKHAM TWP) Elevation Reliability: Site Info:

Depth to Bedrock: Lot: 022 Well Depth: 04 Concession: CON Overburden/Bedrock: Concession Name:

Pump Rate: Easting NAD83: Static Water Level: Northing NAD83:

Flowing (Y/N): Zone: Flow Rate: UTM Reliability:

https://d2khazk8e83rdv.cloudfront.net/moe_mapping/downloads/2Water/Wells_pdfs/690\6903369.pdf PDF URL (Map):

Additional Detail(s) (Map)

Clear/Cloudy:

Well Completed Date: 1961/11/09 Year Completed: 1961 31.3944 Depth (m):

43.8970865923219 Latitude: Longitude: -79.346124768388 Path: 690\6903369.pdf

Bore Hole Information

Bore Hole ID: 10494097 Elevation: DP2BR: Elevrc:

Spatial Status: Zone: 17

Code OB: East83: 632827.70 Code OB Desc: North83: 4861772.00 Open Hole: Org CS:

Cluster Kind: **UTMRC**:

09-Nov-1961 00:00:00 **UTMRC Desc:** margin of error: 100 m - 300 m Date Completed:

Location Method: Remarks:

Elevrc Desc: Location Source Date:

Overburden and Bedrock

Materials Interval

Improvement Location Source: Improvement Location Method: Source Revision Comment: **Supplier Comment:**

Formation ID: 932719405

Layer: Color:

General Color: Mat1:

Most Common Material: **GRAVEL** Mat2:

Mat2 Desc: Mat3: Mat3 Desc:

27.0 Formation Top Depth:

Formation End Depth: 72.0 Formation End Depth UOM: ft

Overburden and Bedrock

Materials Interval

Formation ID: 932719403

Layer: Color: 8 General Color: **BLACK** 02 Mat1: Most Common Material: **TOPSOIL**

Mat2: Mat2 Desc: Mat3: Mat3 Desc:

Formation Top Depth: 0.0 3.0 Formation End Depth: Formation End Depth UOM: ft

Overburden and Bedrock

Materials Interval

932719407 Formation ID:

Layer:

Color:

General Color:

Mat1: 11

Most Common Material: **GRAVEL**

Mat2: Mat2 Desc: Mat3: Mat3 Desc:

Formation Top Depth: 96.0 Formation End Depth: 103.0 ft Formation End Depth UOM:

Overburden and Bedrock Materials Interval

Formation ID: 932719406

Layer:

Color:

General Color:

12 Mat1:

Most Common Material: **STONES**

Mat2:

MEDIUM SAND Mat2 Desc:

Mat3: Mat3 Desc:

Formation Top Depth: 72.0 Formation End Depth:

96.0 Formation End Depth UOM:

Overburden and Bedrock

Materials Interval

Formation ID: 932719404

Layer: 2 Color: 6 General Color: **BROWN**

Order No: 21101500438

Most Common Material: CLAY

Mat2: Mat2 Desc: Mat3: Mat3 Desc:

Formation Top Depth: 3.0
Formation End Depth: 27.0
Formation End Depth UOM: ft

Method of Construction & Well

<u>Use</u>

Method Construction ID:966903369Method Construction Code:1

Method Construction: Cable Tool

Other Method Construction:

Pipe Information

Pipe ID: 11042667

Casing No: Comment: Alt Name:

Construction Record - Casing

Casing ID: 930806336

Layer: 1
Material: 1
Open Hole or Material: STEEL

Depth From:

Depth To: 103.0
Casing Diameter: 5.0
Casing Diameter UOM: inch
Casing Depth UOM: ft

Results of Well Yield Testing

Pump Test ID: 996903369

Pump Set At:

Static Level: 10.0 Final Level After Pumping: 60.0 Recommended Pump Depth: 40.0 **Pumping Rate:** 6.0 Flowing Rate: Recommended Pump Rate: 4.0 Levels UOM: ft Rate UOM: **GPM** Water State After Test Code: **CLOUDY** Water State After Test: Pumping Test Method:

Water Details

Flowing:

Pumping Duration HR:

Pumping Duration MIN:

Water ID: 933987014

 Layer:
 1

 Kind Code:
 1

 Kind:
 FRESH

 Water Found Depth:
 72.0

3

0

No

Number of Direction/ Elev/Diff Site DΒ Map Key Records Distance (m) (m)

Water Found Depth UOM:

1 of 1 SSE/0.0 218.9 / -0.99 10231 Warden Avenue 11

Markham ON

43.89718521

EHS

Order No: 21101500438

Order No: 21080900034 Nearest Intersection: С Municipality: Status: Report Type: **Custom Report** Client Prov/State: ON

ft

Report Date: 12-AUG-21 Search Radius (km): .25 Date Received: 09-AUG-21 -79.34428142 X:

Previous Site Name: Lot/Building Size:

Fire Insur. Maps and/or Site Plans; City Directory; Aerial Photos Additional Info Ordered:

N/0.0 WARDEN AVE lot 24 con 5 12 1 of 1 225.1 / 5.17 **WWIS**

Y:

Markham ON

Well ID: 7190781 Data Entry Status: Construction Date: Data Src:

Primary Water Use: Date Received: 11/2/2012 TRUE Sec. Water Use: Selected Flag: Final Well Status: Abandoned-Other Abandonment Rec: Yes

Water Type: Contractor: 5459 Casing Material: Form Version: 7

Audit No: Z159430 Owner: Street Name: WARDEN AVE Tag:

Construction YORK AND TORONTO County:

Method: Elevation (m): MARKHAM TOWN (MARKHAM TWP) Municipality:

Elevation Reliability: Site Info: Depth to Bedrock: 024 Lot:

05 Well Depth: Concession: Overburden/Bedrock: Concession Name: CON

Pump Rate: Easting NAD83: Static Water Level: Northing NAD83:

Flowing (Y/N): Zone:

Flow Rate: UTM Reliability: Clear/Cloudy:

PDF URL (Map): https://d2khazk8e83rdv.cloudfront.net/moe_mapping/downloads/2Water/Wells_pdfs/719\7190781.pdf

Additional Detail(s) (Map)

2012/09/18 Well Completed Date: 2012 Year Completed:

Depth (m):

Latitude: 43.9060446621115 Longitude: -79.3448518147495 719\7190781.pdf Path:

Bore Hole Information

Bore Hole ID: 1004192499 Elevation: DP2BR: Elevrc:

Spatial Status: Zone: 17 632910.00 Code OB: East83: 4862769.00 Code OB Desc: North83: Open Hole: Org CS: UTM83

Cluster Kind: UTMRC:

Date Completed: 18-Sep-2012 00:00:00 UTMRC Desc: margin of error: 30 m - 100 m

Remarks: Location Method:

Elevrc Desc:

Location Source Date:

Improvement Location Source: Improvement Location Method: Source Revision Comment: Supplier Comment:

Annular Space/Abandonment

Sealing Record

Plug ID: 1004475857

 Layer:
 4

 Plug From:
 4.0

 Plug To:
 3.0

 Plug Depth UOM:
 ft

Annular Space/Abandonment

Sealing Record

Plug ID: 1004475854

 Layer:
 1

 Plug From:
 27.0

 Plug To:
 19.0

 Plug Depth UOM:
 ft

Annular Space/Abandonment

Sealing Record

Plug ID: 1004475856

 Layer:
 3

 Plug From:
 17.0

 Plug To:
 4.0

 Plug Depth UOM:
 ft

Annular Space/Abandonment

Sealing Record

Plug ID: 1004475858

 Layer:
 5

 Plug From:
 3.0

 Plug To:
 0.0

 Plug Depth UOM:
 ft

Annular Space/Abandonment

Sealing Record

Plug ID: 1004475855

 Layer:
 2

 Plug From:
 19.0

 Plug To:
 17.0

 Plug Depth UOM:
 ft

Method of Construction & Well

Use

Method Construction ID: 1004475853

Method Construction Code: Method Construction: Other Method Construction:

Pipe Information

Pipe ID: 1004475847

Casing No: Comment: Alt Name:

0

Construction Record - Casing

Casing ID: 1004475851

Layer:

Material:

Open Hole or Material:

Depth From: Depth To:

Casing Diameter: 48.0
Casing Diameter UOM: inch
Casing Depth UOM: ft

Construction Record - Screen

Screen ID: 1004475852

Layer: Slot:

Screen Top Depth:
Screen End Depth:
Screen Material:
Screen Depth UOM:
Screen Diameter UOM:
inch

Screen Diameter:

Water Details

Water ID: 1004475850

Layer: Kind Code: Kind:

Water Found Depth:
Water Found Depth UOM: ft

Hole Diameter

Hole ID: 1004475849

Diameter: Depth From: Depth To:

Hole Depth UOM: ft
Hole Diameter UOM: inch

1 of 1 SSE/0.0 219.9 / -0.03 WWIS

Well ID: 7373834 Data Entry Status:

Construction Date:
Primary Water Use:
Sec. Water Use:
Final Well Status:
Water Type:

 Casing Material:

 Audit No:
 Z346429

 Tag:
 A295134

Abandonment Rec:
Contractor: 7215
Form Version: 7

Yes

12/1/2020

TRUE

Owner: Street Name:

Data Src:

Date Received:

Selected Flag:

Number of Direction/ Elev/Diff Site DΒ Map Key

Records Distance (m) (m)

YORK AND TORONTO Construction County: Method:

Elevation (m): Municipality: MARKHAM TOWN (MARKHAM TWP) Site Info: Elevation Reliability: Depth to Bedrock: Lot:

Well Depth: Concession: Overburden/Bedrock: Concession Name: Easting NAD83: Pump Rate: Static Water Level: Northing NAD83: Flowing (Y/N): Zone: UTM Reliability:

Flow Rate: Clear/Cloudy:

Bore Hole Information

1008514273

Bore Hole ID:

Supplier Comment:

DP2BR: Elevrc: Spatial Status: Zone: 17 Code OB: East83: 633092.00 Code OB Desc: North83: 4861739.00 Open Hole: Org CS: UTM83 Cluster Kind: UTMRC:

Date Completed: 07-Jul-2020 00:00:00 **UTMRC Desc:** margin of error: 30 m - 100 m

Remarks: Location Method: wwr

Elevrc Desc:

Location Source Date: Improvement Location Source: Improvement Location Method: Source Revision Comment:

NNW/0.0 **Brock & Sons Construction Ltd.** 14 1 of 11 228.1 / 8.26

GEN

Order No: 21101500438

Elevation:

10620 Warden Ave. Markham ON L6C 1N3

Generator No: ON5010852 Status:

238910 SIC Code: Co Admin: SIC Description: Site Preparation Contractors Choice of Contact:

Phone No Admin: Approval Years: 2010 PO Box No: Contam. Facility: Country: MHSW Facility:

Detail(s)

Waste Class: 252

Waste Class Desc: WASTE OILS & LUBRICANTS

2 of 11 NNW/0.0 228.1 / 8.26 **Brock & Sons Construction Ltd.** 14 **GEN** 10620 Warden Ave.

Markham ON L6C 1N3

Generator No: ON5010852 Status:

238910 Co Admin: SIC Code: SIC Description: Site Preparation Contractors Choice of Contact: Approval Years: Phone No Admin: 2011

PO Box No: Contam. Facility: Country: MHSW Facility:

Detail(s)

Waste Class: 252

Мар Кеу	Numbe Record		Elev/Diff) (m)	Site		DB
Waste Class	Desc:	WASTE OILS & L	UBRICANTS			
<u>14</u>	3 of 11	NNW/0.0	228.1 / 8.26	Brock & Sons Constr 10620 Warden Ave. Markham ON L6C 1N		GEN
SIC Code: SIC Description:		ON5010852 238910 Site Preparation Contractors 2012	s	Status: Co Admin: Choice of Contact: Phone No Admin: Contam. Facility: MHSW Facility:		
<u>Detail(s)</u>						
Waste Class: 252 Waste Class Desc: WASTE OILS & LUBRICANTS						
<u>14</u>	4 of 11	NNW/0.0	228.1 / 8.26	Brock & Sons Constr 10620 Warden Ave. Markham ON	ruction Ltd.	GEN
Generator N SIC Code: SIC Descript Approval Ye PO Box No: Country:	tion:	ON5010852 238910 SITE PREPARATION CONTRACTORS 2013		Status: Co Admin: Choice of Contact: Phone No Admin: Contam. Facility: MHSW Facility:		
Detail(s)						
Waste Class Waste Class		252 WASTE OILS & L	UBRICANTS			
<u>14</u>	5 of 11	NNW/0.0	228.1 / 8.26	Brock & Sons Constr 10620 Warden Ave. Markham ON L6C 1N		GEN
Generator N SIC Code: SIC Descript Approval Ye PO Box No: Country:	tion:	ON5010852 238910 SITE PREPARATION CONTRACTORS 2015 Canada		Status: Co Admin: Choice of Contact: Phone No Admin: Contam. Facility: MHSW Facility:	Ruth E. Brock CO_ADMIN 905-887-1650 Ext. No	
<u>Detail(s)</u>						
Waste Class: 252 Waste Class Desc: WASTE OILS & LUBRICANTS						
14	6 of 11	NNW/0.0	228.1 / 8.26	Brock & Sons Constr 10620 Warden Ave. Markham ON L6C 1N		GEN
Generator N SIC Code: SIC Descript Approval Ye PO Box No: Country:	tion:	ON5010852 238910 SITE PREPARATION CON 2016 Canada	TRACTORS	Status: Co Admin: Choice of Contact: Phone No Admin: Contam. Facility: MHSW Facility:	Ruth E. Brock CO_ADMIN 905-887-1650 Ext. No No	

Order No: 21101500438

Detail(s)

Waste Class: 252

Waste Class Desc: WASTE OILS & LUBRICANTS

14 7 of 11 NNW/0.0 228.1 / 8.26 **Brock & Sons Construction Ltd. GEN** 10620 Warden Ave.

Markham ON L6C 1N3

ON5010852 Generator No: SIC Code: 238910

SIC Description: SITE PREPARATION CONTRACTORS

Approval Years: 2014

PO Box No:

Country: Canada Status: Co Admin: Ruth E. Brock Choice of Contact: CO_ADMIN Phone No Admin: 905-887-1650 Ext.

Contam. Facility: No MHSW Facility: No

Detail(s)

Waste Class:

Waste Class Desc: WASTE OILS & LUBRICANTS

228.1 / 8.26 14 8 of 11 NNW/0.0 **Brock & Sons Construction Ltd. GEN** 10620 Warden Ave.

Markham ON L6C 1N3

Generator No: ON5010852 Status: Registered

SIC Code: SIC Description:

Approval Years: As of Dec 2018

PO Box No:

Canada Country:

Co Admin:

Choice of Contact: Phone No Admin: Contam. Facility: MHSW Facility:

Detail(s)

Waste Class: 252 L

Waste Class Desc: Waste crankcase oils and lubricants

14 9 of 11 NNW/0.0 228.1 / 8.26 **Brock & Sons Construction Ltd. GEN** 10620 Warden Ave.

Markham ON L6C 1N3

Generator No: ON5010852

SIC Code:

SIC Description:

Approval Years: As of Jul 2020

PO Box No:

Canada Country:

Status: Registered

Co Admin: Choice of Contact: Phone No Admin: Contam. Facility:

MHSW Facility:

Detail(s)

Waste Class:

Waste Class Desc: Waste crankcase oils and lubricants

14 10 of 11 NNW/0.0 228.1 / 8.26 **Brock & Sons Construction Ltd. GEN** 10620 Warden Ave.

Markham ON L6C 1N3

Generator No: ON5010852 Status: Registered

Number of Direction/ Elev/Diff Site DΒ Map Key

SIC Code: SIC Description:

As of Nov 2021 Approval Years:

Records

PO Box No:

Country: Canada Co Admin:

Choice of Contact: Phone No Admin: Contam. Facility: MHSW Facility:

Detail(s)

14

Waste Class: 252 L

11 of 11

Waste Class Desc: Waste crankcase oils and lubricants

Distance (m)

NNW/0.0 228.1 / 8.26 **Brock & Sons Construction Ltd.**

10620 Warden Ave. Markham ON L6C 1N3

Generator No: ON5010852 Status: Registered

(m)

SIC Code:

SIC Description:

As of Feb 2022 Approval Years:

PO Box No:

Country: Canada

GEN

Order No: 21101500438

Co Admin: Choice of Contact: Phone No Admin:

Contam. Facility: MHSW Facility:

Detail(s)

Waste Class: 252 L

Waste Class Desc: Waste crankcase oils and lubricants

15 1 of 1 NNW/0.0 227.9 / 8.02 lot 23 con 4 **WWIS** ON

Well ID: 6923540

Construction Date:

Primary Water Use: **Domestic** Sec. Water Use: Final Well Status: Water Supply

Water Type:

Casing Material:

Audit No: 166535

Tag:

Construction Method: Elevation (m):

Elevation Reliability: Depth to Bedrock:

Well Depth: Overburden/Bedrock:

Pump Rate: Static Water Level: Flowing (Y/N): Flow Rate:

Clear/Cloudy:

Data Entry Status: Data Src:

4/12/1996 Date Received: Selected Flag: TRUE Abandonment Rec:

1413 Contractor: Form Version: 1

Owner: Street Name:

YORK AND TORONTO County:

Municipality: MARKHAM TOWN (MARKHAM TWP)

Site Info:

023 Lot: Concession: 04 CON Concession Name:

Easting NAD83: Northing NAD83:

Zone:

UTM Reliability:

PDF URL (Map): https://d2khazk8e83rdv.cloudfront.net/moe_mapping/downloads/2Water/Wells_pdfs/692\6923540.pdf

Additional Detail(s) (Map)

Well Completed Date: 1996/02/22 Year Completed: 1996 Depth (m): 47.5488

43.9071567351978 Latitude: Longitude: -79.3482829937058

692\6923540.pdf Path:

Bore Hole Information

Bore Hole ID: 10513842 Elevation: DP2BR: Elevrc:

Spatial Status: Zone: 17 632632.00 Code OB: East83: Code OB Desc: North83: 4862887.00 Open Hole: Org CS: N83 Cluster Kind: **UTMRC**:

Date Completed: 22-Feb-1996 00:00:00 UTMRC Desc: margin of error: 30 m - 100 m

Remarks: Location Method:

Elevrc Desc:

Location Source Date:

Improvement Location Source: Improvement Location Method: Source Revision Comment: Supplier Comment:

Overburden and Bedrock

Materials Interval

Formation ID: 932819896

Layer: Color: 6 General Color: **BROWN** Mat1: 28 Most Common Material: SAND Mat2: 85 SOFT

Mat2 Desc: Mat3: Mat3 Desc:

Formation Top Depth: 2.0 Formation End Depth: 10.0 Formation End Depth UOM: ft

Overburden and Bedrock

Materials Interval

Formation ID: 932819895

Layer: Color: 8 General Color: **BLACK** Mat1: 02 Most Common Material: **TOPSOIL** Mat2: 85

Mat2 Desc: **SOFT**

Mat3: Mat3 Desc:

Formation Top Depth: 0.0 2.0 Formation End Depth: Formation End Depth UOM:

Overburden and Bedrock

Materials Interval

Formation ID: 932819897 Layer: 3

Color: 6 General Color: **BROWN** 05 Mat1:

Order No: 21101500438

Most Common Material: CLAY Mat2: 12 **STONES** Mat2 Desc: Mat3: 73 Mat3 Desc: **HARD** 10.0 Formation Top Depth: Formation End Depth: 37.0 Formation End Depth UOM: ft

Overburden and Bedrock Materials Interval

Formation ID: 932819899

 Layer:
 5

 Color:
 2

 General Color:
 GREY

 Mat1:
 05

 Most Common Material:
 CLAY

 Mat2:
 66

 Mat2 Desc:
 DENSE

 Mat3:

Mat3 Desc:

Formation Top Depth: 117.0 Formation End Depth: 146.0 Formation End Depth UOM: ft

Overburden and Bedrock Materials Interval

Formation ID: 932819900 **Layer:** 6

Color: 2 **GREY** General Color: Mat1: 28 Most Common Material: SAND Mat2: 12 **STONES** Mat2 Desc: Mat3: 62 **CLEAN** Mat3 Desc: Formation Top Depth: 146.0 Formation End Depth: 156.0 Formation End Depth UOM: ft

Overburden and Bedrock Materials Interval

Formation ID: 932819898

Layer: 2 Color: **GREY** General Color: Mat1: 05 CLAY Most Common Material: Mat2: 12 Mat2 Desc: **STONES** Mat3: 73 Mat3 Desc: **HARD** 37.0 Formation Top Depth: Formation End Depth: 117.0 Formation End Depth UOM: ft

Annular Space/Abandonment

Sealing Record

 Plug ID:
 933216679

 Layer:
 2

 Plug From:
 147.0

 Plug To:
 149.0

 Plug Depth UOM:
 ft

Annular Space/Abandonment

Sealing Record

 Plug ID:
 933216678

 Layer:
 1

 Plug From:
 10.0

 Plug To:
 147.0

 Plug Depth UOM:
 ft

Method of Construction & Well

<u>Use</u>

Method Construction ID: 966923540

Method Construction Code: 4

Method Construction: Rotary (Air)

Other Method Construction:

Pipe Information

 Pipe ID:
 11062412

 Casing No:
 1

Comment: Alt Name:

Construction Record - Casing

Casing ID: 930828152

Layer: 1
Material: 1
Open Hole or Material: STEEL

Depth From:

Depth To: 149.0
Casing Diameter: 6.0
Casing Diameter UOM: inch
Casing Depth UOM: ft

Construction Record - Screen

 Screen ID:
 933399252

 Layer:
 1

 Slot:
 014

 Consent Ten Ponth:
 140.0

Screen Top Depth: 149.0 **Screen End Depth:** 156.0

Screen Material:

Screen Depth UOM: ft
Screen Diameter UOM: inch
Screen Diameter: 6.0

Results of Well Yield Testing

Pump Test ID: 996923540

Pump Set At:

Static Level: 12.0 Final Level After Pumping: 140.0

DΒ Map Key Number of Direction/ Elev/Diff Site Records Distance (m) (m) Recommended Pump Depth: 49.0 Pumping Rate: 50.0 Flowing Rate: Recommended Pump Rate: 10.0 Levels UOM: GPM Rate UOM: Water State After Test Code: **CLEAR** Water State After Test: Pumping Test Method: 2 **Pumping Duration HR:** 0 **Pumping Duration MIN:** Flowing: No **Draw Down & Recovery** Pump Test Detail ID: 934362419 Test Type: Draw Down Test Duration: 15 Test Level: 140.0 Test Level UOM: ft **Draw Down & Recovery** 934637371 Pump Test Detail ID: Test Type: Draw Down Test Duration: 30 Test Level: 140.0 Test Level UOM: ft Draw Down & Recovery 935150507 Pump Test Detail ID: Test Type: Draw Down Test Duration: 60 Test Level: 140.0 Test Level UOM: ft **Draw Down & Recovery** Pump Test Detail ID: 934877625 Test Type: Draw Down Test Duration: 45 Test Level: 140.0 Test Level UOM: ft Water Details Water ID: 934006046 Layer: 1 Kind Code: 1 **FRESH** Water Found Depth: 156.0

16 1 of 1 NNW/0.0 227.9 / 8.00 ELGIN MILLS RD. E / WARDEN AVE. WWIS

Well ID: 7224871

Construction Date: Primary Water Use:

Sec. Water Use:

Water Found Depth UOM:

Monitoring

ft

Data Entry Status: Data Src:

Date Received: 7/31/2014 Selected Flag: TRUE

Order No: 21101500438

Final Well Status: Observation Wells

Water Type:

Casing Material:

Audit No: Z189533 **Tag:** A163625

Construction Method:

Elevation (m): Elevation Reliability: Depth to Bedrock:

Well Depth: Overburden/Bedrock: Pump Rate: Static Water Level: Flowing (Y/N): Flow Rate: Clear/Cloudy: hservation Wells

Abandonment Rec:
Contractor: 7472
Form Version: 7

Owner:

Street Name: ELGIN MILLS RD. E / WARDEN AVE.

MARKHAM TOWN (MARKHAM TWP)

County: YORK AND TORONTO

Municipality: Site Info:

Lot: Concession: Concession Name: Easting NAD83: Northing NAD83:

Zone:

UTM Reliability:

PDF URL (Map):

Additional Detail(s) (Map)

 Well Completed Date:
 2014/05/20

 Year Completed:
 2014

 Depth (m):
 10.1

Latitude: 43.9072812940671 **Longitude:** -79.3481799222736

Path:

Bore Hole Information

Bore Hole ID: 1005004907

DP2BR: Spatial Status: Code OB: Code OB Desc: Open Hole: Cluster Kind:

Date Completed: 20-May-2014 00:00:00

Remarks: Elevrc Desc:

Location Source Date:

Improvement Location Source: Improvement Location Method: Source Revision Comment:

Supplier Comment:

Overburden and Bedrock

Materials Interval

 Formation ID:
 1005266242

 Layer:
 3

 Color:
 6

 General Color:
 BROWN

 Mat1:
 08

 Most Common Material:
 FINE SAND

 Mat2:
 11

 Mat2 Desc:
 GRAVEL

 Mat3:
 79

 Mat3 Desc:
 PACKED

 Formation Top Depth:
 4.599999904632568

 Formation End Depth:
 10.100000381469727

Formation End Depth UOM: m

Elevation: Elevrc:

Zone: 17

 East83:
 632640.00

 North83:
 4862901.00

 Org CS:
 UTM83

UTMRC: 4

UTMRC Desc: margin of error : 30 m - 100 m

Order No: 21101500438

Location Method: wwr

Overburden and Bedrock

Materials Interval

Formation ID: 1005266241

Layer: 2
Color: 6

General Color: BROWN

BROWN

BROWN

BROWN

BROWN

66

BROWN

66

66

66

BROWN

66

66

66

66

66

BROWN

66

66

66

66

66

66

66

66

66

66

66

66

66

66

66

66

66

66

66

66

66

66

66

66

66

66

66

66

66

66

66

66

66

66

66

66

66

66

66

66

66

66

66

66

66

66

66

66

66

66

66

66

66

66

66

66

66

66

66

66

66

66

66

66

66

66

66

66

66

66

66

66

66

66

66

66

66

66

66

66

66

66

66

66

66

66

66

66

66

66

66

66

66

66

66

66

66

66

66

66

66

66

66

66

66

66

66

66

66

66

66

66

66

66

66

66

66

66

66

66

66

66

66

66

66

66

66

66

66

66

66

66

66

66

66

66

66

66

66

66

66

66

66

66

66

66

66

66

66

66

66

66

66

66

66

66

66

66

66

66

66

66

66

66

66

66

66

66

66

66

66

66

66

66

66

66

66

66

66

66

66

66

66

66

66

66

66

66

66

66

66

66

66

66

66

66

66

66

66

66

66

66

66

66

66

66

66

66

66

66

66

66

66

66

66

66

66

66

66

66

###

Mat3 Desc: PACKED
Formation Top Depth: 1.5

Formation End Depth: 4.599999904632568

Formation End Depth UOM: m

Overburden and Bedrock Materials Interval

Formation ID: 1005266240

Layer: 1 **Color:** 6

 General Color:
 BROWN

 Mat1:
 02

 Most Common Material:
 TOPSOIL

 Mat2:
 06

 Mat2 Desc:
 SILT

 Mat3:
 77

Mat3 Desc: LOOSE
Formation Top Depth: 0.0
Formation End Depth: 1.5
Formation End Depth UOM: m

Annular Space/Abandonment

Sealing Record

Plug ID: 1005266249

Layer: 1
Plug From: 0.0

Plug To: 6.800000190734863

Plug Depth UOM: m

Annular Space/Abandonment

Sealing Record

Plug ID: 1005266250

Layer:

 Plug From:
 6.800000190734863

 Plug To:
 10.10000381469727

Plug Depth UOM: m

Method of Construction & Well

<u>Use</u>

Method Construction ID: 1005266248

Method Construction Code:6Method Construction:Boring

Other Method Construction:

Pipe Information

Pipe ID: 1005266239

Casing No: Comment:

Alt Name:

Construction Record - Casing

Casing ID: 1005266245

Layer:1Material:5Open Hole or Material:PLASTICDepth From:0.0

 Depth To:
 7.099999904632568

 Casing Diameter:
 5.199999809265137

Casing Diameter UOM: cm
Casing Depth UOM: m

Construction Record - Screen

Screen ID: 1005266246

Layer: 1 **Slot:** 10

 Screen Top Depth:
 7.099999904632568

 Screen End Depth:
 10.100000381469727

Screen Material: 5
Screen Depth UOM: m
Screen Diameter UOM: cm

Screen Diameter: 6.400000095367432

Water Details

Water ID: 1005266244

Layer: Kind Code: Kind:

Water Found Depth:
Water Found Depth UOM:

Hole Diameter

 Hole ID:
 1005266243

 Diameter:
 21.0

 Depth From:
 0.0

Depth To: 10.100000381469727

Hole Depth UOM: m
Hole Diameter UOM: cm

1 of 1 SSE/0.0 219.9 / -0.03 lot 21 con 4 WWIS

Order No: 21101500438

Well ID: 6923597 Data Entry Status:

Construction Date:Data Src:1Primary Water Use:DomesticDate Received:6/12/1996Sec. Water Use:Selected Flag:TRUE

Final Well Status: Water Supply

Water Type:
Contractor: 3108

Casing Material: Form Version: 1

Audit No: 156509 Owner:

156509 Owner: Street Name:

Tag:

YORK AND TORONTO Construction County:

Method: Elevation (m): MARKHAM TOWN (MARKHAM TWP) Municipality: Site Info:

Elevation Reliability: Depth to Bedrock: Lot: 021 04 Well Depth: Concession:

Overburden/Bedrock: Concession Name: CON Easting NAD83: Pump Rate: Static Water Level: Northing NAD83:

Flowing (Y/N): Zone: UTM Reliability: Flow Rate: Clear/Cloudy:

PDF URL (Map):

Additional Detail(s) (Map)

1996/05/28 Well Completed Date: 1996 Year Completed: Depth (m): 60.0456

43.8953865955738 Latitude: -79.3443751835301 Longitude: Path: 692\6923597.pdf

Bore Hole Information

Bore Hole ID: 10513899 Elevation:

DP2BR: Elevrc: Spatial Status: Zone: 17 Code OB: East83: 632972.00

Code OB Desc: North83: 4861586.00 Open Hole: Org CS: N83 Cluster Kind: UTMRC:

UTMRC Desc: Date Completed: 28-May-1996 00:00:00 margin of error: 30 m - 100 m

Order No: 21101500438

Location Method: Remarks: Elevrc Desc:

Location Source Date:

Improvement Location Source: Improvement Location Method: Source Revision Comment: Supplier Comment:

Overburden and Bedrock

Materials Interval

932820222 Formation ID:

Layer: Color:

BROWN General Color: Mat1: 05 Most Common Material: CLAY Mat2: 11 Mat2 Desc: **GRAVEL**

Mat3: Mat3 Desc:

0.0 Formation Top Depth: Formation End Depth:

25.0 Formation End Depth UOM:

Overburden and Bedrock

Materials Interval

Formation ID: 932820228

Layer:

Color: General Color:

Mat1: 80

FINE SAND Most Common Material:

Mat2: Mat2 Desc: Mat3: Mat3 Desc:

Formation Top Depth: 188.0 Formation End Depth: 197.0 Formation End Depth UOM: ft

Overburden and Bedrock

Materials Interval

932820224 Formation ID:

3 Layer: Color: **BLUE** General Color: Mat1: 05 Most Common Material: CLAY 73 Mat2: Mat2 Desc: HARD

Mat3: Mat3 Desc:

79.0 Formation Top Depth: Formation End Depth: 115.0 Formation End Depth UOM:

Overburden and Bedrock

Materials Interval

Formation ID: 932820227

Layer: 6 Color: 4 General Color: **GREEN** Mat1: 05 Most Common Material: CLAY

Mat2: Mat2 Desc: Mat3: Mat3 Desc:

Formation Top Depth: 163.0 188.0 Formation End Depth: Formation End Depth UOM: ft

Overburden and Bedrock

Materials Interval

932820226 Formation ID:

Layer: 5 Color: 3 General Color: **BLUE** Mat1: 05 Most Common Material: CLAY Mat2: 73 Mat2 Desc: HARD

Mat3: Mat3 Desc:

Formation Top Depth: 118.0

Formation End Depth: 163.0

Formation End Depth UOM:

Overburden and Bedrock

Materials Interval

Formation ID: 932820223

 Layer:
 2

 Color:
 3

 General Color:
 BLUE

 Mat1:
 05

 Most Common Material:
 CLAY

 Mat2:
 11

 Mat2 Desc:
 GRAVEL

Mat3:

Mat3 Desc:

Formation Top Depth: 25.0 Formation End Depth: 79.0 Formation End Depth UOM: ft

Overburden and Bedrock

Materials Interval

Formation ID: 932820225

 Layer:
 4

 Color:
 3

 General Color:
 BLUE

 Mat1:
 05

 Most Common Material:
 CLAY

 Mat2:
 85

 Mat2 Desc:
 SOFT

Mat3: Mat3 Desc:

Formation Top Depth: 115.0 Formation End Depth: 118.0 Formation End Depth UOM: ft

Annular Space/Abandonment

Sealing Record

 Plug ID:
 933216755

 Layer:
 2

 Plug From:
 18.0

 Plug To:
 188.0

 Plug Depth UOM:
 ft

Annular Space/Abandonment

Sealing Record

 Plug ID:
 933216754

 Layer:
 1

 Plug From:
 0.0

 Plug To:
 18.0

 Plug Depth UOM:
 ft

Method of Construction & Well

<u>Use</u>

Method Construction ID: 966923597

Method Construction Code:

Method Construction: Rotary (Convent.)

Other Method Construction:

Pipe Information

Pipe ID: 11062469 Casing No:

Comment: Alt Name:

Construction Record - Casing

930828225 Casing ID: 1

Layer: Material: Open Hole or Material: STEEL

Depth From:

Depth To: 188.0 Casing Diameter: 6.0 Casing Diameter UOM: inch Casing Depth UOM: ft

Construction Record - Casing

930828226 Casing ID: Layer: 2 Material: Open Hole or Material: STEEL Depth From: Depth To: 191.0 Casing Diameter: 5.0 Casing Diameter UOM: inch Casing Depth UOM:

Construction Record - Screen

Screen ID: 933399296

Layer: 006 Slot: Screen Top Depth: 191.0 Screen End Depth: 197.0

Screen Material:

Screen Depth UOM: ft Screen Diameter UOM: inch Screen Diameter: 6.0

Results of Well Yield Testing

Pump Test ID: 996923597

Pump Set At:

Static Level: 35.0 195.0 Final Level After Pumping: Recommended Pump Depth: 193.0 Pumping Rate: 12.0 Flowing Rate:

Recommended Pump Rate: 10.0 Levels UOM: ft Rate UOM: **GPM** Water State After Test Code: **CLEAR** Water State After Test: Pumping Test Method: 1 **Pumping Duration HR:** 4 **Pumping Duration MIN:** 0 Flowing: No

Order No: 21101500438

Мар Кеу	Number of Records	Direction/ Distance (m)	Elev/Diff (m)	Site	DB
Draw Down &	Recovery				_
Pump Test De Test Type: Test Duration Test Level: Test Level UC	:	934362465 Recovery 15 92.0 ft			
Draw Down &	Recovery				
Pump Test De Test Type: Test Duration Test Level: Test Level UC	:	934877666 Recovery 45 43.0 ft			
<u>Draw Down &</u>	Recovery				
Pump Test De Test Type: Test Duration Test Level: Test Level UC	:	935150548 Recovery 60 40.0 ft			
Draw Down &	Recovery				
Pump Test De Test Type: Test Duration Test Level: Test Level UC	:	934637412 Recovery 30 51.0 ft			
Water Details					
Water ID: Layer: Kind Code: Kind: Water Found Water Found		934006106 1 1 FRESH 188.0 ft			
<u>18</u>	1 of 3	S/0.0	219.9 / -0.03	COMMERCIAL BURNER MAINTENANCE LTD 10148 WARDEN AV MARKHAM ON L6C 1N3	PRT
Location ID: Type: Expiry Date: Capacity (L): Licence #:		25078 retail 1994-05-31 1885 0076390236			
<u>18</u>	2 of 3	S/0.0	219.9 / -0.03	COMMERCIAL BURNER SERVICE A DIVISION OF COMMERCIAL BURNER MAINTENANCE LIMITED 10148 WARDEN AVE MARKHAM ON	TNK

Order No: 21101500438

Delisted Expired Fuel Safety

Facilities

 Instance No:
 9993905

 Status:
 EXPIRED

 Instance ID:
 399424

 Instance Type:
 FS Facility

Instance Creation Dt: Instance Install Dt: Item Description: Manufacturer: Model: Serial No: **ULC Standard:** Quantity: Unit of Measure: Overfill Prot Type: Creation Date: Next Periodic Str DT: TSSA Base Sched Cycle 2: TSSAMax Hazard Rank 1: TSSA Risk Based Periodic Yn: TSSA Volume of Directives: TSSA Periodic Exempt: TSSA Statutory Interval: TSSA Recd Insp Interva: TSSA Recd Tolerance:

TSSA Program Area:

Expired Date:
Max Hazard Rank:
Facility Location:
Facility Type:
Fuel Type 2:
Fuel Type 3:
Panam Related:
Panam Venue Nm:
External Identifier:

Item:
Piping Steel:
Piping Galvanized:
Tank Single Wall St:
Piping Underground:
Tank Underground:
Source:

004,00

TSSA Program Area 2:
Description: FS Propane Refill Cntr - Cylr Fill

Original Source: EXP

Record Date: Up to Mar 2012

18 3 of 3 S/0.0 219.9 / -0.03

COMMERCIAL BURNER SERVICE A DIVISION OF COMMERCIAL BURNER MAINTENANCE

LIMITED

10148 WARDEN AVE MARKHAM ON

Delisted Expired Fuel Safety

Facilities

 Instance No:
 11144912

 Status:
 EXPIRED

 Instance ID:
 71707

Instance Type: FS Propane Tank

Instance Creation Dt: Instance Install Dt: Item Description: Manufacturer: Model: Serial No: **ULC Standard:** Quantity: Unit of Measure: Overfill Prot Type: Creation Date: Next Periodic Str DT: TSSA Base Sched Cycle 2: TSSAMax Hazard Rank 1: TSSA Risk Based Periodic Yn: TSSA Volume of Directives: TSSA Periodic Exempt:

Expired Date:
Max Hazard Rank:
Facility Location:
Facility Type:
Fuel Type 2:
Fuel Type 3:
Panam Related:
Panam Venue Nm:
External Identifier:
Item:

External Identiner. Item: Piping Steel: Piping Galvanized: Tank Single Wall St: Piping Underground: Tank Underground:

Source:

DTNK

TSSA Statutory Interval: TSSA Recd Insp Interva: TSSA Recd Tolerance: TSSA Program Area: TSSA Program Area 2:

Description: FS Propane Tank

Original Source: EXP

Record Date: Up to Mar 2012

19 1 of 1 NNW/0.0 227.8 / 7.97 WWIS

Well ID: 7260112

Construction Date: Primary Water Use: Sec. Water Use: Final Well Status: Water Type: Casing Material:

Audit No: C29950 **Tag:** A177532

Construction
Method:
Elevation (m):
Elevation Reliability:
Depth to Bedrock:
Well Depth:

Overburden/Bedrock: Pump Rate: Static Water Level: Flowing (Y/N): Flow Rate: Clear/Cloudy:

PDF URL (Map):

Additional Detail(s) (Map)

Well Completed Date: 2015/03/02 Year Completed: 2015

 Depth (m):

 Latitude:
 43.9077584633202

 Longitude:
 -79.3469338392079

Path:

Bore Hole Information

Bore Hole ID: 1005916121

DP2BR: Spatial Status: Code OB: Code OB Desc: Open Hole: Cluster Kind:

Date Completed: 02-Mar-2015 00:00:00

Remarks: Elevrc Desc:

Location Source Date:

Improvement Location Source: Improvement Location Method: Source Revision Comment: Supplier Comment: Data Entry Status: Yes

Data Src:

Date Received: 3/30/2016 Selected Flag: TRUE Abandonment Rec:

Contractor: 6809 Form Version: 8 Owner:

Street Name:

County: YORK AND TORONTO

MARKHAM TOWN (MARKHAM TWP)

Order No: 21101500438

Municipality:
Site Info:
Lot:
Concession:
Concession Name:
Easting NAD83:
Northing NAD83:

Zone: UTM Reliability:

Elevation:

Elevrc: Zone: 17 **East83:** 632

East83: 632739.00
North83: 4862956.00
Org CS: UTM83
UTMRC: 4

UTMRC Desc: margin of error : 30 m - 100 m

Location Method: www

20 1 of 1 S/0.0 219.9 / -0.03 lot 21 con 4 WWIS

Well ID: 6924955

Construction Date:

Primary Water Use: Domestic
Sec. Water Use:
Final Well Status: Water Sup

Final Well Status: Water Supply Water Type:

Casing Material:

Audit No: 188976

Tag: Construction

Method:
Elevation (m):
Elevation Reliability:
Depth to Bedrock:
Well Depth:

Overburden/Bedrock:

Pump Rate: Static Water Level: Flowing (Y/N): Flow Rate: Clear/Cloudy: Data Entry Status:

Data Src:

Date Received: 8/16/1999
Selected Flag: TRUE

Abandonment Rec: Contractor:

Contractor: 3108 Form Version: 1

Owner: Street Name:

County: YORK AND TORONTO

MARKHAM TOWN (MARKHAM TWP)

Order No: 21101500438

Municipality:

 Site Info:
 021

 Concession:
 04

 Concession Name:
 CON

Easting NAD83: Northing NAD83: Zone: UTM Reliability:

PDF URL (Map): https://d2khazk8e83rdv.cloudfront.net/moe_mapping/downloads/2Water/Wells_pdfs/692\6924955.pdf

Additional Detail(s) (Map)

 Well Completed Date:
 1999/07/10

 Year Completed:
 1999

 Depth (m):
 35.9664

 Latitude:
 43.8944871455871

 Longitude:
 -79.3444374618022

 Path:
 692\6924955.pdf

Bore Hole Information

Bore Hole ID: 10515233

DP2BR: Spatial Status: Code OB: Code OB Desc: Open Hole: Cluster Kind:

Date Completed: 10-Jul-1999 00:00:00

Remarks: Elevrc Desc:

Location Source Date:

Improvement Location Source: Improvement Location Method: Source Revision Comment: Supplier Comment:

Overburden and Bedrock

Materials Interval

Formation ID: 932826056

 Layer:
 4

 Color:
 3

 General Color:
 BLUE

 Mat1:
 05

Elevation: Elevrc:

Zone: 17

East83: 632969.00
North83: 4861486.00
Org CS: N83
UTMRC: 4

UTMRC Desc: margin of error : 30 m - 100 m

Location Method:

 Most Common Material:
 CLAY

 Mat2:
 28

 Mat2 Desc:
 SAND

Mat3: Mat3 Desc:

Formation Top Depth: 96.0 Formation End Depth: 102.0 Formation End Depth UOM: ft

Overburden and Bedrock Materials Interval

Formation ID: 932826057

 Layer:
 5

 Color:
 3

 General Color:
 BLUE

 Mat1:
 28

 Most Common Material:
 SAND

Mat2: Mat2 Desc: Mat3: Mat3 Desc:

Formation Top Depth: 102.0 Formation End Depth: 118.0 Formation End Depth UOM: ft

Overburden and Bedrock Materials Interval

Formation ID: 932826054

2 Layer: Color: 3 **BLUE** General Color: Mat1: 05 Most Common Material: CLAY Mat2: 11 **GRAVEL** Mat2 Desc: Mat3: 12 **STONES** Mat3 Desc: Formation Top Depth: 18.0 Formation End Depth: 55.0 Formation End Depth UOM: ft

Overburden and Bedrock

Materials Interval

Formation ID: 932826055

 Layer:
 3

 Color:
 3

 General Color:
 BLUE

 Mat1:
 05

 Most Common Material:
 CLAY

 Mat2:
 11

 Mat2 Desc:
 GRAVEL

Mat3: Mat3 Desc:

Formation Top Depth: 55.0
Formation End Depth: 96.0
Formation End Depth UOM: ft

Overburden and Bedrock

Materials Interval

Formation ID: 932826053

 Layer:
 1

 Color:
 6

 General Color:
 BROWN

 Mat1:
 05

 Most Common Material:
 CLAY

 Mat2:
 12

 Mat2 Desc:
 STONES

Mat3: Mat3 Desc:

Formation Top Depth: 0.0
Formation End Depth: 18.0
Formation End Depth UOM: ft

Annular Space/Abandonment

Sealing Record

 Plug ID:
 933218306

 Layer:
 1

 Plug From:
 0.0

 Plug To:
 15.0

 Plug Depth UOM:
 ft

Annular Space/Abandonment

Sealing Record

 Plug ID:
 933218307

 Layer:
 2

 Plug From:
 15.0

 Plug To:
 105.0

 Plug Depth UOM:
 ft

Method of Construction & Well

<u>Use</u>

Method Construction ID:966924955Method Construction Code:2

Method Construction: Rotary (Convent.)

Other Method Construction:

Pipe Information

 Pipe ID:
 11063803

 Casing No:
 1

Comment: Alt Name:

Construction Record - Casing

Casing ID: 930829598 Layer: 1 Material: Open Hole or Material: STEEL Depth From: Depth To: 105.0 Casing Diameter: 6.0 Casing Diameter UOM: inch ft Casing Depth UOM:

Construction Record - Casing

Casing ID: 930829599

Layer: 2
Material: 1
Open Hole or Material: STEEL

Depth From:

Depth To: 108.0
Casing Diameter: 5.0
Casing Diameter UOM: inch
Casing Depth UOM: ft

Construction Record - Screen

Screen ID: 933400041

 Layer:
 1

 Slot:
 008

 Screen Top Depth:
 108.0

 Screen End Depth:
 117.0

 Screen Material:

Screen Depth UOM: ft Screen Diameter UOM: inch Screen Diameter: 6.0

Results of Well Yield Testing

 Pump Test ID:
 996924955

 Pump Set At:
 996924955

Static Level:44.0Final Level After Pumping:108.0Recommended Pump Depth:110.0Pumping Rate:30.0

Flowing Rate:

Flowing:

Recommended Pump Rate: 20.0
Levels UOM: ft
Rate UOM: GPM
Water State After Test Code: 1
Water State After Test: CLEAR
Pumping Test Method: 1
Pumping Duration HR: 1
Pumping Duration MIN: 30

Draw Down & Recovery

 Pump Test Detail ID:
 934365242

 Test Type:
 Recovery

 Test Duration:
 15

 Test Level:
 46.0

 Test Level UOM:
 ft

No

Draw Down & Recovery

 Pump Test Detail ID:
 935151894

 Test Type:
 Recovery

 Test Duration:
 60

 Test Level:
 44.0

 Test Level UOM:
 ft

Draw Down & Recovery

Pump Test Detail ID: 934630767
Test Type: 934630767

Number of Direction/ Elev/Diff Site DΒ Map Key Records Distance (m) (m)

30 Test Duration: Test Level: 44.0 Test Level UOM: ft

Draw Down & Recovery

Pump Test Detail ID: 934888501 Test Type: Recovery Test Duration: 45 Test Level: 44.0 Test Level UOM: ft

Water Details

Water ID: 934007131

Layer: 1 Kind Code:

FRESH Kind: Water Found Depth: 108.0 Water Found Depth UOM:

21 1 of 1 S/0.0 218.9 / -1.00 HERITAGE HILL lot 3 con 4 **WWIS** RICHMOND HILL ON

Well ID: 6929528 Data Entry Status:

Construction Date: Data Src: Domestic 11/1/2005 Date Received: Primary Water Use:

Sec. Water Use: Selected Flag: TRUE Final Well Status: Water Supply Abandonment Rec:

Water Type: Contractor: 1663 3

Casing Material: Form Version: Audit No: Z36748 Owner:

A023460 Street Name: HERITAGE HILL Tag: Construction YORK AND TORONTO County:

Method: Elevation (m): Municipality: MARKHAM TOWN (MARKHAM TWP) Elevation Reliability: LOT 3 Site Info:

Depth to Bedrock: Lot: 003 04 Well Depth: Concession: Concession Name:

Overburden/Bedrock: Pump Rate: Easting NAD83: Static Water Level: Northing NAD83: Flowing (Y/N): Zone:

Flow Rate: UTM Reliability: Clear/Cloudy:

PDF URL (Map): https://d2khazk8e83rdv.cloudfront.net/moe_mapping/downloads/2Water/Wells_pdfs/692\6929528.pdf

Order No: 21101500438

Additional Detail(s) (Map)

Well Completed Date: 2005/09/30 Year Completed: 2005 Depth (m): 12.07008

Latitude: 43.8943807697679 -79.3445524648676 Longitude: Path: 692\6929528.pdf

Bore Hole Information

11328497 Bore Hole ID: Elevation: DP2BR: Elevrc:

DB Map Key Number of Direction/ Elev/Diff Site

Zone:

East83:

North83:

Org CS:

UTMRC:

UTMRC Desc:

Location Method:

17

632960.00

UTM83

wwr

4861474.00

margin of error: 30 m - 100 m

Order No: 21101500438

Records Distance (m) (m)

Spatial Status: Code OB: Code OB Desc: Open Hole: Cluster Kind:

30-Sep-2005 00:00:00 Date Completed:

Remarks: Elevrc Desc:

Location Source Date:

Improvement Location Source: Improvement Location Method: Source Revision Comment: Supplier Comment:

Overburden and Bedrock

Materials Interval

933039446 Formation ID:

Layer: 3 Color: **GREY** General Color: Mat1: 05 Most Common Material: CLAY Mat2: 11 Mat2 Desc: **GRAVEL** Mat3: 12 Mat3 Desc: **STONES**

2.430000066757202 Formation Top Depth: Formation End Depth: 25.299999237060547

Formation End Depth UOM:

Overburden and Bedrock

Materials Interval

Formation ID: 933039449

Layer: 6 Color: 2 General Color: **GREY** Mat1: 08 Most Common Material: **FINE SAND** Mat2: 06 Mat2 Desc: SILT

Mat3: Mat3 Desc:

Formation Top Depth: 31.399999618530273

37.5 Formation End Depth: Formation End Depth UOM: ft

Overburden and Bedrock

Materials Interval

Formation ID: 933039445

Layer: 2 Color: 6 General Color: **BROWN** Mat1: 28 Most Common Material: SAND Mat2: 11 Mat2 Desc: **GRAVEL** Mat3: 12

Mat3 Desc: **STONES** Formation Top Depth: 1.2100000381469727 2.430000066757202 Formation End Depth:

Formation End Depth UOM:

Overburden and Bedrock

Materials Interval

Formation ID: 933039447

 Layer:
 4

 Color:
 3

 General Color:
 BLUE

 Mat1:
 05

 Most Common Material:
 CLAY

Mat2: Mat2 Desc: Mat3: Mat3 Desc:

 Formation Top Depth:
 25.299999237060547

 Formation End Depth:
 29.8700008392334

Formation End Depth UOM: ft

Overburden and Bedrock

Materials Interval

Formation ID: 933039450

 Layer:
 7

 Color:
 3

 General Color:
 BLUE

 Mat1:
 05

 Most Common Material:
 CLAY

Mat2: Mat2 Desc: Mat3: Mat3 Desc:

Formation Top Depth: 37.5

Formation End Depth: 39.599998474121094

Formation End Depth UOM: ft

Overburden and Bedrock

Materials Interval

Formation ID: 933039448

 Layer:
 5

 Color:
 2

 General Color:
 GREY

 Mat1:
 09

Most Common Material: MEDIUM SAND

Mat2: Mat2 Desc: Mat3: Mat3 Desc:

 Formation Top Depth:
 29.8700008392334

 Formation End Depth:
 31.399999618530273

Formation End Depth UOM: ft

Overburden and Bedrock

Materials Interval

Formation ID: 933039444

 Layer:
 1

 Color:
 6

 General Color:
 BROWN

 Mat1:
 05

 Most Common Material:
 CLAY

Mat2: Mat2 Desc: Mat3: Mat3 Desc:

Formation Top Depth: 0.0

Formation End Depth: 1.2100000381469727

Formation End Depth UOM: ft

Annular Space/Abandonment

Sealing Record

Plug ID: 933280173

 Layer:
 1

 Plug From:
 0.0

 Plug To:
 6.0

 Plug Depth UOM:
 ft

Method of Construction & Well

<u>Use</u>

Method Construction ID: 966929528

Method Construction Code: 2

Method Construction: Rotary (Convent.)

Other Method Construction:

Pipe Information

Pipe ID: 11343352

Casing No:

Comment: Alt Name:

Construction Record - Casing

Casing ID: 930873496

 Layer:
 1

 Material:
 1

 Open Hole or Material:
 STEEL

 Depth From:
 0.0

Depth To: 29.8700008392334

Casing Diameter: 6.25
Casing Diameter UOM: inch
Casing Depth UOM: ft

Construction Record - Screen

Screen ID: 933415326

Layer: 1 **Slot:** 12

 Screen Top Depth:
 29.8700008392334

 Screen End Depth:
 31.399999618530273

Screen Material: 1
Screen Depth UOM: ft
Screen Diameter UOM: inch
Screen Diameter: 5.5

Results of Well Yield Testing

Pump Test ID: 11353458

Pump Set At:

Static Level: 14.75

Final Level After Pumping: 21.899999618530273

Recommended Pump Depth: 25.0 **Pumping Rate:** 54.0

Flowing Rate:

Recommended Pump Rate: 60.0

Levels UOM: ft
Rate UOM: GPM

Water State After Test Code: 1

Water State After Test: CLEAR

Pumping Test Method: 1

Pumping Duration HR: 1

Pumping Duration MIN: 20

Flowing:

Draw Down & Recovery

Pump Test Detail ID:11483555Test Type:Draw Down

Test Duration: 40

Test Level: 21.399999618530273

Test Level UOM: ft

Draw Down & Recovery

Pump Test Detail ID:11483564Test Type:Draw Down

Test Duration: 20

Test Level: 20.299999237060547

Test Level UOM: ft

Draw Down & Recovery

Pump Test Detail ID:11483556Test Type:Draw Down

Test Duration: 15

Test Level: 19.100000381469727

Test Level UOM: ft

Draw Down & Recovery

Pump Test Detail ID:11483562Test Type:Draw Down

Test Duration: 4

Test Level: 19.200000762939453

Test Level UOM: ft

Draw Down & Recovery

Pump Test Detail ID:11483573Test Type:Recovery

Test Duration: 5

Test Level: 16.899999618530273

Test Level UOM: ft

Draw Down & Recovery

Pump Test Detail ID:11483574Test Type:Draw Down

Test Duration: 5

Test Level: 19.299999237060547

Test Level UOM: ft

Draw Down & Recovery

Pump Test Detail ID:11483559Test Type:Draw Down

Test Duration: 3

Test Level: 18.899999618530273

Test Level UOM: ft

Draw Down & Recovery

Pump Test Detail ID:11483572Test Type:Recovery

Test Duration: 10

Test Level: 16.100000381469727

Test Level UOM: ft

Draw Down & Recovery

Pump Test Detail ID:11483566Test Type:Recovery

Test Duration:

Test Level: 19.399999618530273

Test Level UOM: ft

Draw Down & Recovery

Pump Test Detail ID:11483567Test Type:Recovery

Test Duration: 4

Test Level: 17.200000762939453

Test Level UOM: ft

Draw Down & Recovery

Pump Test Detail ID:11483571Test Type:Draw Down

Test Duration: 10

Test Level: 19.100000381469727

Test Level UOM: ft

Draw Down & Recovery

Pump Test Detail ID:11483575Test Type:Recovery

Test Duration: 20

Test Level: 15.600000381469727

Test Level UOM: ft

Draw Down & Recovery

Pump Test Detail ID:11483558Test Type:Draw Down

 Test Duration:
 1

 Test Level:
 18.5

 Test Level UOM:
 ft

Draw Down & Recovery

Order No: 21101500438

Pump Test Detail ID: 11483560
Test Type: Recovery

Test Duration: 2

Test Level: 18.43000030517578

Test Level UOM: ft

Draw Down & Recovery

Pump Test Detail ID:11483565Test Type:Draw Down

Test Duration: 25

Test Level: 20.799999237060547

Test Level UOM: ft

Draw Down & Recovery

Pump Test Detail ID:11483553Test Type:Draw Down

Test Duration: 50

Test Level: 21.600000381469727

Test Level UOM: ft

Draw Down & Recovery

Pump Test Detail ID:11483554Test Type:RecoveryTest Duration:40

Test Level: 15.399999618530273

Test Level UOM: ft

Draw Down & Recovery

Pump Test Detail ID: 11483557
Test Type: Recovery

Test Duration: 3

Test Level: 17.760000228881836

Test Level UOM: ft

Draw Down & Recovery

Pump Test Detail ID:11483561Test Type:Draw Down

Test Duration: 2

Test Level: 18.799999237060547

Test Level UOM: ft

Draw Down & Recovery

Pump Test Detail ID:11483563Test Type:RecoveryTest Duration:15Test Level:16.0Test Level UOM:ft

Draw Down & Recovery

Pump Test Detail ID:11483568Test Type:Draw Down

Test Duration: 60

Test Level: 21.700000762939453

Order No: 21101500438

Test Level UOM:

Draw Down & Recovery

Pump Test Detail ID: 11483569 Draw Down Test Type:

Test Duration:

21.100000381469727 Test Level:

ft

Test Level UOM: ft

Draw Down & Recovery

Pump Test Detail ID: 11483570 Test Type: Recovery

Test Duration:

15.300000190734863 Test Level:

Test Level UOM:

Water Details

Water ID: 934066988

Layer: 1 Kind Code:

FRESH Kind:

Water Found Depth: 29.799999237060547

Water Found Depth UOM:

lot 25 con 4 22 1 of 1 NNW/0.0 229.9 / 9.97 **WWIS** ON

6915049 Well ID:

Construction Date:

Primary Water Use: Domestic Sec. Water Use:

Water Supply Final Well Status: Water Type:

Casing Material: Audit No: Tag: Construction Method: Elevation (m): Elevation Reliability: Depth to Bedrock: Well Depth:

Overburden/Bedrock:

Pump Rate: Static Water Level: Flowing (Y/N): Flow Rate: Clear/Cloudy:

PDF URL (Map):

Additional Detail(s) (Map)

Well Completed Date: 1978/07/31 Year Completed: 1978 Depth (m): 50.292

43.9089238306135 Latitude: Longitude: -79.3484495618137 Data Entry Status:

Data Src: 6/25/1979 Date Received:

Selected Flag: TRUE Abandonment Rec:

Contractor: 5459 Form Version: 1

Owner: Street Name:

YORK AND TORONTO County:

MARKHAM TOWN (MARKHAM TWP) Municipality:

Site Info:

025 Lot: Concession: 04 Concession Name: CON

Easting NAD83: Northing NAD83:

Zone:

UTM Reliability:

DB Map Key Number of Direction/ Elev/Diff Site (m)

Records Distance (m)

Path:

Bore Hole Information

Bore Hole ID: 10505618 Elevation:

DP2BR: Elevrc: Spatial Status: Zone: 17 632614.70 Code OB: East83: Code OB Desc: North83: 4863083.00

Open Hole: Org CS: Cluster Kind: **UTMRC**:

Date Completed: 31-Jul-1978 00:00:00 UTMRC Desc: margin of error: 30 m - 100 m

Remarks: Location Method:

Elevrc Desc: Location Source Date:

Improvement Location Source: Improvement Location Method: Source Revision Comment: Supplier Comment:

Overburden and Bedrock **Materials Interval**

932773584 Formation ID:

Layer: 6 Color: General Color: **BROWN** Mat1: 05 Most Common Material: CLAY

Mat2: 12 **STONES** Mat2 Desc:

Mat3: Mat3 Desc:

Formation Top Depth: 12.0 Formation End Depth: 23.0

Formation End Depth UOM:

Overburden and Bedrock

Materials Interval

Formation ID: 932773586

6 Layer: Color: General Color: **GREY** Mat1: 28 Most Common Material: SAND Mat2: 62 Mat2 Desc: **CLEAN** 63 Mat3:

COARSE-GRAINED Mat3 Desc:

Formation Top Depth: 156.0 165.0 Formation End Depth: Formation End Depth UOM: ft

Overburden and Bedrock

Materials Interval

Formation ID: 932773583

Layer: 3 Color: 2 General Color: **GREY** Mat1: 12

Order No: 21101500438

Most Common Material: STONES
Mat2: 28
Mat2 Desc: SAND

Mat3: Mat3 Desc:

Formation Top Depth: 6.0 Formation End Depth: 12.0 Formation End Depth UOM: ft

Overburden and Bedrock Materials Interval

Formation ID: 932773581 Layer: Color: 6 **BROWN** General Color: Mat1: 05 CLAY Most Common Material: Mat2: 12 Mat2 Desc: **STONES** Mat3: 01 Mat3 Desc: FILL Formation Top Depth: 0.0

3.0

Overburden and Bedrock Materials Interval

Formation End Depth: Formation End Depth UOM:

Formation ID: 932773582 2 Layer: Color: 6 **BROWN** General Color: Mat1: 05 Most Common Material: CLAY Mat2: 12 Mat2 Desc: **STONES** Mat3:

Mat3 Desc:

Formation Top Depth: 3.0
Formation End Depth: 6.0
Formation End Depth UOM: ft

Overburden and Bedrock Materials Interval

Formation ID: 932773585

 Layer:
 5

 Color:
 3

 General Color:
 BLUE

 Mat1:
 05

 Most Common Material:
 CLAY

 Mat2:
 12

 Mat2 Desc:
 STONES

 Mat3:

Mat3 Desc:

Formation Top Depth: 23.0 Formation End Depth: 156.0 Formation End Depth UOM: ft

Method of Construction & Well

<u>Use</u>

Method Construction ID:966915049Method Construction Code:2

Method Construction: Rotary (Convent.)

Other Method Construction:

Pipe Information

Alt Name:

Pipe ID: 11054188

Casing No: Comment:

Construction Record - Casing

Casing ID: 930818726

Layer: 1
Material: 1
Open Hole or Material: STEEL

Depth From:

Depth To: 158.0
Casing Diameter: 6.0
Casing Diameter UOM: inch
Casing Depth UOM: ft

Construction Record - Screen

Screen ID: 933393581

 Layer:
 1

 Slot:
 018

 Screen Top Depth:
 158.0

 Screen End Depth:
 161.0

Screen Material:

Screen Depth UOM: ft Screen Diameter UOM: inch Screen Diameter: 6.0

Results of Well Yield Testing

Pump Test ID: 996915049

26.0

Pump Set At: Static Level:

Final Level After Pumping: 158.0 150.0 Recommended Pump Depth: Pumping Rate: 40.0 Flowing Rate: Recommended Pump Rate: 30.0 Levels UOM: ft GPM Rate UOM: Water State After Test Code: Water State After Test: **CLEAR** Pumping Test Method: 1 **Pumping Duration HR:** 1 **Pumping Duration MIN:** 0 Flowing: No

Draw Down & Recovery

 Pump Test Detail ID:
 934627109

 Test Type:
 Draw Down

 Test Duration:
 30

 Test Level:
 158.0

Test Level UOM:

Draw Down & Recovery

Pump Test Detail ID: 935141302 Draw Down Test Type: Test Duration: 158.0 Test Level: Test Level UOM: ft

ft

Draw Down & Recovery

Pump Test Detail ID: 934358763 Test Type: Draw Down Test Duration: 15 Test Level: 158.0 Test Level UOM: ft

Draw Down & Recovery

Pump Test Detail ID: 934877340 Draw Down Test Type: Test Duration: 45 158.0 Test Level: Test Level UOM: ft

Water Details

23

24

Water ID: 933998239 Layer: Kind Code: Kind: **FRESH** Water Found Depth: 158.0 ft Water Found Depth UOM:

Order No: 21101400441

1 of 1

Status: С

Report Type: **Custom Report** 19-OCT-21 Report Date: Date Received: 14-OCT-21

Previous Site Name: Lot/Building Size: Additional Info Ordered: 229.9 / 9.97

217.8 / -2.07

10726 Warden Avenue Markham ON L6C 1N3

Nearest Intersection:

Municipality: Client Prov/State: ON

Search Radius (km): .25

X: -79.3484309 43.9089378 Y:

EHS

WWIS

Order No: 21101500438

6917614 Well ID:

1 of 1

Construction Date:

Primary Water Use: Domestic

Sec. Water Use:

Final Well Status:

Water Type: Casing Material: Audit No: Tag:

Construction

Water Supply

Owner: Street Name:

County:

Date Received: Selected Flag:

lot 21 con 4

Data Entry Status:

ON

Data Src:

TRUE Abandonment Rec:

Contractor: 3108 Form Version: 1

YORK AND TORONTO

9/3/1985

NNW/0.0

SSE/0.0

Method:

Elevation (m): Municipality: MARKHAM TOWN (MARKHAM TWP) Site Info:

Elevation Reliability:

Depth to Bedrock: Lot: 021 Well Depth: Concession: 04 CON Overburden/Bedrock: Concession Name: Easting NAD83:

Pump Rate: Static Water Level: Flowing (Y/N): Flow Rate:

Northing NAD83: Zone:

UTM Reliability:

UTMRC:

Order No: 21101500438

Clear/Cloudy:

https://d2khazk8e83rdv.cloudfront.net/moe_mapping/downloads/2Water/Wells_pdfs/691\6917614.pdf PDF URL (Map):

Additional Detail(s) (Map)

Well Completed Date: 1985/04/23 Year Completed: 1985 Depth (m): 35.9664

Latitude: 43.8937070205105 Longitude: -79.3440357650681 Path: 691\6917614.pdf

Bore Hole Information

Bore Hole ID: Elevation: 10507958 DP2BR: Elevrc:

Spatial Status: Zone: 17 Code OB: East83: 633003.00 Code OB Desc: North83: 4861400.00 Org CS: N83 Open Hole:

Date Completed: 23-Apr-1985 00:00:00 UTMRC Desc: margin of error: 30 m - 100 m

Location Method: Remarks:

Elevrc Desc:

Cluster Kind:

Location Source Date:

Improvement Location Source: Improvement Location Method: Source Revision Comment: Supplier Comment:

Overburden and Bedrock

Materials Interval

932786185 Formation ID:

Layer: Color: 6

BROWN General Color: Mat1: 05 CLAY Most Common Material:

Mat2: Mat2 Desc: Mat3: Mat3 Desc:

0.0 Formation Top Depth: Formation End Depth: 5.0 Formation End Depth UOM: ft

Overburden and Bedrock **Materials Interval**

Formation ID: 932786189

Map Key	Number of	Direction/	Elev/Diff	Site	DB
	Records	Distance (m)	(m)		

 Layer:
 5

 Color:
 3

 General Color:
 BLUE

 Mat1:
 28

 Most Common Material:
 SAND

Mat2: Mat2 Desc: Mat3: Mat3 Desc:

Formation Top Depth: 89.0 Formation End Depth: 118.0 Formation End Depth UOM: ft

Overburden and Bedrock

Materials Interval

Formation ID: 932786188

 Layer:
 4

 Color:
 3

 General Color:
 BLUE

 Mat1:
 05

 Most Common Material:
 CLAY

 Mat2:
 81

 Mat2 Desc:
 SANDY

Mat3: Mat3 Desc:

Formation Top Depth: 38.0 Formation End Depth: 89.0 Formation End Depth UOM: ft

Overburden and Bedrock

Materials Interval

Formation ID: 932786186

 Layer:
 2

 Color:
 6

 General Color:
 BROWN

 Mat1:
 28

 Most Common Material:
 SAND

 Mat2:
 11

 Mat2 Desc:
 GRAVEL

Mat3: Mat3 Desc:

Formation Top Depth: 5.0
Formation End Depth: 18.0
Formation End Depth UOM: ft

Overburden and Bedrock

Materials Interval

Formation ID: 932786187

3 Layer: Color: General Color: **BLUE** Mat1: 05 Most Common Material: CLAY Mat2: 11 Mat2 Desc: **GRAVEL** Mat3: 12 **STONES** Mat3 Desc: Formation Top Depth: 18.0 Formation End Depth: 38.0 Formation End Depth UOM: ft

Method of Construction & Well

<u>Use</u>

Method Construction ID: 966917614

Method Construction Code: 2

Method Construction: Rotary (Convent.)

Other Method Construction:

Pipe Information

Pipe ID: 11056528

Casing No:

Comment: Alt Name:

Construction Record - Casing

Casing ID: 930821464

Layer: 1
Material: 1

Open Hole or Material: STEEL

Depth From:

Depth To: 115.0
Casing Diameter: 6.0
Casing Diameter UOM: inch
Casing Depth UOM: ft

Construction Record - Screen

Screen ID: 933395156

Screen Top Depth: 115.0 Screen End Depth: 118.0

Screen Material: Screen Depth UOM: ft

Screen Diameter UOM: inch Screen Diameter: 6.0

Results of Well Yield Testing

Pump Test ID: 996917614

Pump Set At:
Static Level: 55.0
Final Level After Pumping: 115.0
Recommended Pump Depth: 117.0
Pumping Rate: 10.0

Flowing Rate:

Recommended Pump Rate: 7.0 **Levels UOM:** ft

Rate UOM: GPM
Water State After Test Code: 1

Water State After Test: CLEAR
Pumping Test Method: 1
Pumping Duration HR: 3
Pumping Duration MIN: 0

Flowing: No

Water Details

Number of Direction/ Elev/Diff Site DΒ Map Key Records Distance (m) (m)

934000554 Water ID:

Layer: Kind Code: **FRESH** Kind: Water Found Depth: 100.0 Water Found Depth UOM: ft

NNW/0.0 25 1 of 1 229.5 / 9.59 WARDEN AVE. **WWIS** Markham ON

Well ID: 7208224

Construction Date:

Primary Water Use: Not Used

Sec. Water Use:

Final Well Status: Abandoned-Other

Water Type: Casing Material:

Audit No: Z168219

Tag: Method:

Construction

Elevation (m): Elevation Reliability:

Depth to Bedrock: Well Depth:

Overburden/Bedrock: Pump Rate: Static Water Level: Flowing (Y/N):

Flow Rate: Clear/Cloudy: Data Entry Status:

Data Src:

Date Received: 9/20/2013 Selected Flag: TRUE Abandonment Rec: Yes 5459 Contractor: Form Version: 7

Owner:

Street Name: WARDEN AVE. YORK AND TORONTO County:

632687.00

4863134.00

Order No: 21101500438

MARKHAM TOWN (MARKHAM TWP)

Municipality: Site Info: Lot:

Concession: Concession Name: Easting NAD83: Northing NAD83: Zone: UTM Reliability:

https://d2khazk8e83rdv.cloudfront.net/moe_mapping/downloads/2Water/Wells_pdfs/720\7208224.pdf PDF URL (Map):

Additional Detail(s) (Map)

2013/08/29 Well Completed Date: Year Completed: 2013

Depth (m):

Latitude: 43.9093698107622 Longitude: -79.3475368234892 720\7208224.pdf Path:

Bore Hole Information

Bore Hole ID: 1004574808 Elevation:

DP2BR: Elevrc: Spatial Status: Zone: Code OB: East83: Code OB Desc: North83:

Open Hole: Org CS: UTM83 Cluster Kind: UTMRC: Date Completed: 29-Aug-2013 00:00:00 UTMRC Desc: margin of error: 30 m - 100 m

Remarks:

Elevrc Desc:

Location Source Date:

Improvement Location Source: Improvement Location Method: Source Revision Comment: Supplier Comment:

Location Method:

Annular Space/Abandonment

Sealing Record

Plug ID: 1004609798

 Layer:
 2

 Plug From:
 40.0

 Plug To:
 0.0

 Plug Depth UOM:
 ft

Annular Space/Abandonment

Sealing Record

Plug ID: 1004609797

Layer: 1
Plug From: 0.0
Plug To:

Plug Depth UOM: ft

Annular Space/Abandonment

Sealing Record

Plug ID: 1004609799

Layer: 3
Plug From: 40.0

Plug To:

Plug Depth UOM: ft

Method of Construction & Well

<u>Use</u>

Method Construction ID: 1004609796

Method Construction Code: Method Construction: Other Method Construction:

Pipe Information

Pipe ID: 1004609789

Casing No: 0

Comment: Alt Name:

Construction Record - Casing

Casing ID: 1004609793

Layer: Material:

Open Hole or Material:

Depth From:
Depth To:
Casing Diameter:

Casing Diameter UOM: inch Casing Depth UOM: ft

Construction Record - Screen

Screen ID: 1004609794

Layer: Slot:

Screen Top Depth: Screen End Depth: Screen Material:

Order No: 21101500438

Screen Depth UOM: ft Screen Diameter UOM: inch

Screen Diameter:

Water Details

Water ID: 1004609792

Layer: Kind Code: Kind:

Water Found Depth:
Water Found Depth UOM: ft

Hole Diameter

 Hole ID:
 1004609791

 Diameter:
 2.0

 Depth From:
 0.0

 Depth To:
 40.0

 Hole Depth UOM:
 ft

 Hole Diameter UOM:
 inch

26 1 of 1 NNW/0.0 229.9 / 9.97 lot 25 con 5 ON WWIS

Well ID: 6919926 Data Entry Status:

Construction Date: Data Src:

Primary Water Use:DomesticDate Received:11/17/1988Sec. Water Use:Selected Flag:TRUE

Sec. Water Use: Selected Flag: Final Well Status: Water Supply Abandonment Rec:

Water Type: Contractor: 3108

Casing Material: Form Version: 1
Audit No: 26217 Owner:

Tag:Street Name:ConstructionCounty:YORK AND TORONTO

Method:

 Elevation (m):
 Municipality:
 MARKHAM TOWN (MARKHAM TWP)

 Elevation Reliability:
 Site Info:

 Depth to Bedrock:
 Lot:
 025

 Well Depth:
 Concession:
 05

 Overburden/Bedrock:
 Concession Name:
 CON

Overburden/Bedrock:Concession Name:Concession Name:Pump Rate:Easting NAD83:Static Water Level:Northing NAD83:

Flowing (Y/N): Zone:
Flow Rate: UTM Reliability:
Clear/Cloudy:

PDF URL (Map): https://d2khazk8e83rdv.cloudfront.net/moe_mapping/downloads/2Water/Wells_pdfs/691\6919926.pdf

Order No: 21101500438

Additional Detail(s) (Map)

 Well Completed Date:
 1988/10/05

 Year Completed:
 1988

 Depth (m):
 50.9016

 Latitude:
 43.9096599607533

 Longitude:
 -79.3495463041233

 Path:
 691\6919926.pdf

Bore Hole Information

Bore Hole ID: 10510249 Elevation:

DP2BR: Spatial Status: Code OB: Code OB Desc: Open Hole: Cluster Kind:

Date Completed: 05-Oct-1988 00:00:00

Remarks:

Elevrc Desc:

Location Source Date:

Improvement Location Source: Improvement Location Method: Source Revision Comment: Supplier Comment:

Overburden and Bedrock

Materials Interval

Formation ID: 932799283

Layer: Color: 6 General Color: **BROWN** Mat1: 05 CLAY Most Common Material:

Mat2: Mat2 Desc: Mat3: Mat3 Desc:

Formation Top Depth: 3.0 Formation End Depth: 7.0 Formation End Depth UOM: ft

Overburden and Bedrock

Materials Interval

932799287 Formation ID:

6 Layer:

Color:

General Color:

Mat1: 05 Most Common Material: CLAY Mat2: 14

HARDPAN Mat2 Desc:

Mat3: Mat3 Desc:

Formation Top Depth:

104.0 Formation End Depth: 157.0 Formation End Depth UOM:

Overburden and Bedrock

Materials Interval

Formation ID: 932799289

Layer: 8

Color:

General Color:

28 Mat1:

Most Common Material: SAND

Mat2: Mat2 Desc: Mat3: Mat3 Desc:

164.0 Formation Top Depth:

Elevrc: Zone: 632525.00 East83: North83: 4863163.00

Org CS: N83 UTMRC:

UTMRC Desc: margin of error: 30 m - 100 m

Location Method:

Formation End Depth: 167.0 Formation End Depth UOM: ft

Overburden and Bedrock

Materials Interval

Formation ID: 932799286

5 Layer: Color: 3 General Color: **BLUE** 05 Mat1: Most Common Material: CLAY

Mat2: Mat2 Desc: Mat3: Mat3 Desc:

Formation Top Depth: 89.0 104.0 Formation End Depth: Formation End Depth UOM: ft

Overburden and Bedrock

Materials Interval

932799285 Formation ID:

Layer:

Color:

General Color:

Mat1:

Most Common Material: **GRAVEL** Mat2: 05 Mat2 Desc: CLAY

Mat3: Mat3 Desc:

Formation Top Depth: 42.0 Formation End Depth: 89.0

Formation End Depth UOM: ft

Overburden and Bedrock

Materials Interval

Formation ID: 932799288

Layer:

Color:

General Color:

05 Mat1: Most Common Material: CLAY

Mat2: Mat2 Desc: Mat3: Mat3 Desc:

Formation Top Depth: 157.0 164.0

Formation End Depth: Formation End Depth UOM:

Overburden and Bedrock

Materials Interval

Formation ID: 932799282

Layer: Color:

General Color:

02 Mat1:

Order No: 21101500438

Most Common Material: TOPSOIL

Mat2: Mat2 Desc: Mat3: Mat3 Desc:

Formation Top Depth: 0.0 Formation End Depth: 3.0 Formation End Depth UOM: ft

Overburden and Bedrock

Materials Interval

Formation ID: 932799284

Layer:

Color:

General Color:

 Mat1:
 28

 Most Common Material:
 SAND

 Mat2:
 11

 Mat2 Desc:
 GRAVEL

Mat3: Mat3 Desc:

Formation Top Depth: 7.0
Formation End Depth: 42.0
Formation End Depth UOM: ft

Method of Construction & Well

<u>Use</u>

Method Construction ID: 966919926

Method Construction Code: 2

Method Construction: Rotary (Convent.)

Other Method Construction:

Pipe Information

Pipe ID: 11058819

Casing No:

Comment: Alt Name:

Construction Record - Casing

Casing ID: 930824014

Layer: 1
Material: 1

Open Hole or Material: STEEL

Depth From:

Depth To: 164.0
Casing Diameter: 6.0
Casing Diameter UOM: inch
Casing Depth UOM: ft

Construction Record - Screen

Screen ID: 933396744

 Layer:
 1

 Slot:
 014

 Screen Top Depth:
 164.0

 Screen End Depth:
 167.0

Screen Material:

Screen Depth UOM: ft

Order No: 21101500438

Screen Diameter UOM: inch Screen Diameter: 6.0

Results of Well Yield Testing

 Pump Test ID:
 996919926

 Pump Set At:
 996919926

Static Level: 35.0
Final Level After Pumping:
Recommended Pump Depth: 135.0
Pumping Rate: 12.0

Pumping Rate: 1
Flowing Rate:

Recommended Pump Rate: 15.0
Levels UOM: ft
Rate UOM: GPM
Water State After Test Code: 1

Water State After Test: CLEAR
Pumping Test Method: 1
Pumping Duration HR: 48
Pumping Duration MIN: 0
Flowing: No

Water Details

 Water ID:
 934002861

 Layer:
 1

Kind Code: 1
Kind: FRESH

Water Found Depth: 164.0
Water Found Depth UOM: ft

27 1 of 1 S/0.0 210.7 / -9.23 lot 21 con 4 WWIS

Well ID: 6903368 Data Entry Status:

Construction Date:Data Src:1Primary Water Use:DomesticDate Received:8/4/1966Sec. Water Use:0Selected Flag:TRUE

Final Well Status:Water SupplyAbandonment Rec:Water Type:Contractor:5420Casing Material:Form Version:1

Casing Material: Form Version: 1
Audit No: Owner:
Tag: Street Name:

Construction County: YORK AND TORONTO Method:

Elevation (m):Municipality:MARKHAM TOWN (MARKHAM TWP)Elevation Reliability:Site Info:

UTM Reliability:

Order No: 21101500438

 Depth to Bedrock:
 Lot:
 021

 Well Depth:
 Concession:
 04

 Overburden/Bedrock:
 Concession Name:
 CON

Overburden/Bedrock:Concession Name:CONPump Rate:Easting NAD83:Static Water Level:Northing NAD83:Flowing (Y/N):Zone:

Clear/Cloudy:

PDF URL (Map): https://d2khazk8e83rdv.cloudfront.net/moe_mapping/downloads/2Water/Wells_pdfs/690\6903368.pdf

Additional Detail(s) (Map)

Well Completed Date: 1966/03/17 Year Completed: 1966

Flow Rate:

Depth (m): 53.9496

 Latitude:
 43.8924719219574

 Longitude:
 -79.3439243309555

 Path:
 690\6903368.pdf

Bore Hole Information

 Bore Hole ID:
 10494096
 Elevation:

 DP2BR:
 Elevrc:

 DP2BR:
 Elevro:

 Spatial Status:
 Zone:
 17

 Code OB:
 East83:
 633014.70

 Code OB Desc:
 North83:
 4861263.00

 Open Hole:
 Org CS:

Cluster Kind: UTMRC:

 Date Completed:
 17-Mar-1966 00:00:00
 UTMRC Desc:
 margin of error : 30 m - 100 m

 Remarks:
 Location Method:
 p4

Location Source Date: Improvement Location Source: Improvement Location Method: Source Revision Comment: Supplier Comment:

Overburden and Bedrock

Materials Interval

Formation ID: 932719399

 Layer:
 2

 Color:
 3

 General Color:
 BLUE

 Mat1:
 05

 Most Common Material:
 CLAY

 Mat2:
 12

 Mat2 Desc:
 STONES

Mat3: Mat3 Desc:

Formation Top Depth: 30.0 Formation End Depth: 80.0 Formation End Depth UOM: ft

Overburden and Bedrock

Materials Interval

Formation ID: 932719398

Layer: 1

Color: General Color:

Mat1:

//at1: 23

Most Common Material: PREVIOUSLY DUG

Mat2: Mat2 Desc: Mat3: Mat3 Desc:

Formation Top Depth: 0.0 Formation End Depth: 30.0 Formation End Depth UOM: ft

Overburden and Bedrock

Materials Interval

Formation ID: 932719400

Layer: 3

Order No: 21101500438

 Color:
 3

 General Color:
 BLUE

 Mat1:
 05

 Most Common Material:
 CLAY

Mat2: Mat2 Desc: Mat3: Mat3 Desc:

Formation Top Depth: 80.0 Formation End Depth: 120.0 Formation End Depth UOM: ft

Overburden and Bedrock Materials Interval

Formation ID: 932719402

Layer: 5

Color:

General Color:

lat1: 10

Most Common Material: COARSE SAND

Mat2: 11
Mat2 Desc: GRAVEL

Mat3: Mat3 Desc:

Formation Top Depth: 174.0 Formation End Depth: 177.0 Formation End Depth UOM: ft

Overburden and Bedrock Materials Interval

Formation ID: 932719401

Layer: 4
Color: 3
General Color: BLUE
Mat1: 05
Most Common Material: CLAY
Mat2: 12

Mat2: 12
Mat2 Desc: STONES

Mat3: Mat3 Desc:

Formation Top Depth: 120.0 Formation End Depth: 174.0 Formation End Depth UOM: ft

Method of Construction & Well

<u>Use</u>

Method Construction ID: 966903368

Method Construction Code: 1

Method Construction: Cable Tool

Other Method Construction:

Pipe Information

Pipe ID: 11042666

Casing No:

Comment: Alt Name:

Construction Record - Casing

Casing ID: 930806335

Layer: 1
Material: 1
Open Hole or Material: STEEL

Depth From:

Depth To: 173.0
Casing Diameter: 5.0
Casing Diameter UOM: inch
Casing Depth UOM: ft

Construction Record - Screen

Screen ID: 933387540

 Layer:
 1

 Slot:
 030

 Screen Top Depth:
 173.0

 Screen End Depth:
 177.0

 Screen Material:

Screen Depth UOM: ft Screen Diameter UOM: inch Screen Diameter: 5.0

Results of Well Yield Testing

Pump Test ID: 996903368

Pump Set At:

Static Level:50.0Final Level After Pumping:160.0Recommended Pump Depth:160.0Pumping Rate:4.0

Flowing Rate:

Recommended Pump Rate: 3.0

Levels UOM: ft

Rate UOM: GPM

Water State After Test Code: 1

Water State After Test: CLEAR

Water State After Test: CLI
Pumping Test Method: 1
Pumping Duration HR: 20
Pumping Duration MIN: 0
Flowing: No

Water Details

 Water ID:
 933987013

 Layer:
 1

 Kind Code:
 1

Water Found Depth: 174.0

Water Found Depth UOM: ft

28 1 of 3 SSE/0.0 211.7 / -8.14 UNKNOWN

WARDEN RD AND MAJOR MACKENZIE

MARKHAM TOWN ON

 Ref No:
 111262
 Discharger Report:

 Site No:
 Material Group:

 Incident Dt:
 3/24/1995
 Health/Env Conseq:

 Year:
 Client Type:

 Incident Cause:
 UNKNOWN
 Sector Type:

 Incident Event:
 Agency Involved:

Contaminant Code: Agency involved.

Nearest Watercourse:

SPL

Direction/ Elev/Diff Site DΒ Map Key Number of

Contaminant Name: Site Address: Contaminant Limit 1: Site District Office:

(m)

Contam Limit Freq 1: Site Postal Code: Contaminant UN No Site Region:

Distance (m)

POSSIBLE Environment Impact: Site Municipality: Nature of Impact: Water course or lake Site Lot: WATER Site Conc: Receiving Medium:

Receiving Env: Northing:

MOE Response: Easting: MARKHAM FD, YORK WORKS, MARKHAM

WOR Site Geo Ref Accu:

Dt MOE Arvl on Scn: 3/23/1995 Site Map Datum: MOE Reported Dt:

SAC Action Class: **Dt Document Closed: UNKNOWN** Incident Reason: Source Type:

Site Name: Site County/District: Site Geo Ref Meth:

Records

Incident Summary: UNKNOWN SOURCE: 25L GASO-LINE TO SEWER. YORK SPILLUNIT HAVE RESPONDED.

Contaminant Qty:

2 of 3 SSE/0.0 211.7/ -8.14 **MOTOR VEHICLE** 28 **SPL**

WARDEN AVE. & MAJOR MACKENZIE MOTOR

27402

27402

VEHICLE (OPERATING FLUID) MARKHAM TOWN ON

Ref No: 35944 Discharger Report: Site No: Material Group: Incident Dt: 6/8/1990 Health/Env Conseq:

Client Type: Year: Incident Cause: OTHER TRANSPORTATION ACCIDENT Sector Type: Incident Event: Agency Involved: Contaminant Code: Nearest Watercourse: Contaminant Name: Site Address:

Contaminant Limit 1: Site District Office: Contam Limit Freg 1: Site Postal Code: Contaminant UN No Site Region:

1:

Environment Impact: NOT ANTICIPATED Site Municipality:

Nature of Impact: Site Lot: Receiving Medium: LAND Site Conc: Receiving Env: Northing: MOE Response: Easting:

Dt MOE Arvl on Scn: Site Geo Ref Accu: MOE Reported Dt: 6/8/1990 Site Map Datum: **Dt Document Closed:** SAC Action Class: Source Type:

Incident Reason: **ERROR**

Site Name:

Site County/District: Site Geo Ref Meth:

FIRE DEPT. -LESS THAN 1 L. HYDRAULIC FLUID TO ROADSIDE. Incident Summary:

Contaminant Qty:

3 of 3 SSE/0.0 211.7/ -8.14 The Regional Municipality of York 28 **ECA**

Southwest Corner of Major Mackenzie and

Order No: 21101500438

Warden Avenue Markham ON L3Y 6Z1

Approval No: 8194-8NTK4P **MOE District:** Approval Date: 2011-11-25 City: Longitude: Status: Approved Record Type: **FCA** Latitude:

Map Key Number of Direction/ Elev/Diff Site DB

Records Distance (m) (m)

Link Source: IDS Geometry X: SWP Area Name: Geometry Y:

Approval Type: ECA-MUNICIPAL AND PRIVATE SEWAGE WORKS
Project Type: MUNICIPAL AND PRIVATE SEWAGE WORKS

Business Name: The Regional Municipality of York

Address: Southwest Corner of Major Mackenzie and Warden Avenue

Full Address:

Full PDF Link: https://www.accessenvironment.ene.gov.on.ca/instruments/3083-8NGRCK-14.pdf

PDF Site Location:

29 1 of 1 SSE/0.0 210.8 / -9.04 lot 20 con 5 ON WWIS

Well ID: 6911860 Data Entry Status:

Construction Date: Data Src:

 Primary Water Use:
 Domestic
 Date Received:
 1/14/1974

 Sec. Water Use:
 0
 Selected Flag:
 TRUE

 Final Well Status:
 Water Supply
 Abandonment Rec:

Water Type:Contractor:5459Casing Material:Form Version:1Audit No:Owner:

Tag:Street Name:ConstructionCounty:YORK AND TORONTO

Method:

Elevation (m): Municipality: MARKHAM TOWN (MARKHAM TWP)

Elevation Reliability:

Depth to Bedrock:

Site Info:
Lot:

020

Well Depth:Concession:05Overburden/Bedrock:Concession Name:CON

 Pump Rate:
 Easting NAD83:

 Static Water Level:
 Northing NAD83:

 Flowing (VAN):
 Zone:

Flowing (Y/N):
Flow Rate:
Clear/Cloudy:

Zone:
UTM Reliability:

PDF URL (Map): https://d2khazk8e83rdv.cloudfront.net/moe_mapping/downloads/2Water/Wells_pdfs/691\6911860.pdf

Additional Detail(s) (Map)

 Well Completed Date:
 1973/09/30

 Year Completed:
 1973

 Depth (m):
 23.4696

 Latitude:
 43.8920794314183

 Longitude:
 -79.341694192206

 Path:
 691\6911860.pdf

Bore Hole Information

Bore Hole ID: 10502487 Elevation: DP2BR: Elevrc:

 Spatial Status:
 Zone:
 17

 Code OB:
 East83:
 633194.70

 Code OB Desc:
 North83:
 4861223.00

Open Hole: Org CS: Cluster Kind: UTMRC:

Date Completed: 30-Sep-1973 00:00:00 UTMRC Desc: margin of error : 300 m - 1 km

Order No: 21101500438

Remarks: Location Method: p6

Location Source Date:

Elevrc Desc:

Improvement Location Source: Improvement Location Method: Source Revision Comment:

Supplier Comment:

Overburden and Bedrock

Materials Interval

Formation ID: 932757411

 Layer:
 4

 Color:
 3

 General Color:
 BLUE

 Mat1:
 05

 Most Common Material:
 CLAY

Mat2: Mat2 Desc: Mat3: Mat3 Desc:

Formation Top Depth: 35.0 Formation End Depth: 70.0 Formation End Depth UOM: ft

Overburden and Bedrock

Materials Interval

Formation ID: 932757412

Layer: 5

Color:

General Color:

Mat1: 05
Most Common Material: CLAY

Mat2: Mat2 Desc: Mat3: Mat3 Desc:

Formation Top Depth: 70.0 Formation End Depth: 77.0 Formation End Depth UOM: ft

Overburden and Bedrock

Materials Interval

Formation ID: 932757408

Layer: 1

Color:

General Color:

 Mat1:
 05

 Most Common Material:
 CLAY

 Mat2:
 28

 Mat2 Desc:
 SAND

Mat3:

Mat3 Desc:

Formation Top Depth: 0.0 Formation End Depth: 20.0 Formation End Depth UOM: ft

Overburden and Bedrock

Materials Interval

Formation ID: 932757409

Layer: 2

Color:

General Color:

Mat1: 05
Most Common Material: CLAY

Mat2: 12

Mat2 Desc: STONES

Mat3: Mat3 Desc:

Formation Top Depth: 20.0 Formation End Depth: 28.0 Formation End Depth UOM: ft

Overburden and Bedrock

Materials Interval

Formation ID: 932757410

Layer: 3

Color:

General Color:

Mat1: 11

Most Common Material: GRAVEL

Mat2: Mat2 Desc: Mat3: Mat3 Desc:

Formation Top Depth: 28.0 Formation End Depth: 35.0

Formation End Depth UOM: ft

Method of Construction & Well

<u>Use</u>

Method Construction ID: 966911860

Method Construction Code:

Method Construction: Cable Tool

Other Method Construction:

Pipe Information

Pipe ID: 11051057

Casing No:

Comment: Alt Name:

Construction Record - Casing

Casing ID: 930815323

Layer: 1
Material: 1

Open Hole or Material: STEEL
Depth From: 77.0
Casing Diameter: 6.0
Casing Diameter UOM: inch
Casing Depth UOM: ft

Results of Well Yield Testing

Pump Test ID: 996911860

Pump Set At: Static Level: 15.0 Final Level After Pumping: 70.0

Recommended Pump Depth: 65.0
Pumping Rate: 8.0
Flowing Rate:

Recommended Pump Rate: 8.0

Levels UOM: ft Rate UOM: **GPM** Water State After Test Code: Water State After Test: **CLEAR** Pumping Test Method: Pumping Duration HR: 4 Pumping Duration MIN: 0 Flowing: No

Draw Down & Recovery

934621512 Pump Test Detail ID: Draw Down Test Type: Test Duration: 30 70.0 Test Level: Test Level UOM: ft

Draw Down & Recovery

Pump Test Detail ID: 935142839 Test Type: Draw Down Test Duration: 60 Test Level: 70.0 ft Test Level UOM:

Draw Down & Recovery

Pump Test Detail ID: 934351146 Draw Down Test Type: Test Duration: 15 45.0 Test Level: Test Level UOM: ft

Draw Down & Recovery

934881191 Pump Test Detail ID: Draw Down Test Type: Test Duration: 45 70.0 Test Level: Test Level UOM: ft

Water Details

Water ID: 933995101 Layer: 1 Kind Code: **FRESH** Kind: Water Found Depth: 74.0 Water Found Depth UOM: ft

30 1 of 1 SSE/0.0 210.9 / -9.01 lot 20 con 5 **WWIS** ON

Well ID: 6911440

Construction Date:

Primary Water Use: Domestic

Sec. Water Use: Final Well Status: Water Supply

Water Type: Casing Material: Audit No:

Data Src: Date Received:

7/3/1973 Selected Flag: TRUE

Abandonment Rec:

Data Entry Status:

Contractor: 5459 Form Version: 1

Owner:

Map Key Number of Direction/ Elev/Diff Site DΒ Records Distance (m) (m)

Tag: Street Name:

Construction County: YORK AND TORONTO Method:

Elevation (m): Municipality: MARKHAM TOWN (MARKHAM TWP) Elevation Reliability: Site Info:

020 Depth to Bedrock: Lot: Well Depth: Concession: 05

Overburden/Bedrock: Concession Name: CON Pump Rate: Easting NAD83:

Static Water Level: Northing NAD83: Flowing (Y/N): Zone: Flow Rate: UTM Reliability: Clear/Cloudy:

PDF URL (Map): https://d2khazk8e83rdv.cloudfront.net/moe_mapping/downloads/2Water/Wells_pdfs/691\6911440.pdf

Additional Detail(s) (Map)

Well Completed Date: 1973/05/18 Year Completed: 1973 Depth (m): 5.1816

Latitude: 43.8920776249072 Longitude: -79.341569741362 691\6911440.pdf Path:

Bore Hole Information

Bore Hole ID: 10502071 Elevation: DP2BR: Elevrc:

Spatial Status: Zone: 633204.70 Code OB: East83: Code OB Desc: North83: 4861223.00

Open Hole: Org CS:

Cluster Kind: **UTMRC:** Date Completed: 18-May-1973 00:00:00 UTMRC Desc: margin of error: 300 m - 1 km

Order No: 21101500438

Remarks: Location Method: p6 Elevrc Desc:

Location Source Date: Improvement Location Source: Improvement Location Method:

Source Revision Comment: Supplier Comment:

Overburden and Bedrock **Materials Interval**

Formation ID: 932755527 Layer:

Color: General Color:

Mat1:

COARSE SAND Most Common Material:

Mat2: Mat2 Desc: Mat3: Mat3 Desc:

15.0 Formation Top Depth: Formation End Depth: 17.0 Formation End Depth UOM: ft

Overburden and Bedrock

Materials Interval

DΒ Map Key Number of Direction/ Elev/Diff Site Records Distance (m) (m)

Formation ID: 932755525

Layer:

Color: General Color:

11 Mat1:

Most Common Material: **GRAVEL**

Mat2: Mat2 Desc: Mat3: Mat3 Desc:

Formation Top Depth: 0.0 Formation End Depth: 10.0

Formation End Depth UOM: ft

Overburden and Bedrock

Materials Interval

Formation ID: 932755526

Layer:

Color:

General Color:

Mat1: **GRAVEL** Most Common Material:

Mat2: Mat2 Desc: Mat3: Mat3 Desc:

Formation Top Depth: 10.0 Formation End Depth: 15.0 Formation End Depth UOM: ft

Method of Construction & Well

<u>Use</u>

966911440 **Method Construction ID:**

Method Construction Code: 6 **Method Construction: Boring**

Other Method Construction:

Pipe Information

Pipe ID: 11050641

Casing No: Comment: Alt Name:

Construction Record - Casing

930814825 Casing ID:

Layer: Material:

Open Hole or Material: CONCRETE

Depth From:

17.0 Depth To: Casing Diameter: 30.0 Casing Diameter UOM: inch Casing Depth UOM:

Results of Well Yield Testing

Pump Test ID: 996911440

umber of ecords	Direction/ Distance (m)	Elev/Diff (m)	Site		DB
	5.0				
Pumping: ump Depth:	15.0				
ımp Rate:	3.0 ft				
Test Code: Test: thod:	1 CLEAR				
n HR: n MIN:	No				
covery					
ID:	935141693 Recovery 60 5.0 ft				
th: th UOM:	933994684 1 5 Not stated 10.0 ft				
of 1	SSE/0.0	204.1 / -15.79			EHS
C Custom 22-MAF	Report R-22		Nearest Intersection: Municipality: Client Prov/State: Search Radius (km): X: Y:	ON .25 -79.34312216 43.89178938	
of 1	S/0.0	203.6 / -16.28	lot 20 con 4 ON		wwis
e: Domest : Water S 37773	tic		Data Entry Status: Data Src: Date Received: Selected Flag: Abandonment Rec: Contractor: Form Version: Owner: Street Name: County: Municipality:	1 9/27/1988 TRUE 5459 1 YORK AND TORONTO MARKHAM TOWN (MARKHAM TWP))
	cords Pumping: Imp Depth: Imp Rate: Test Code: Test: thod: In HR: In MIN: Covery ID: Test: T	Seconds Distance (m)	Scords Distance (m) (m) Source (m) (m) (m) (m) Source (m) (m) (m) (m) Source (m) (m) (m) (m) (m) Source (m)	Second Distance (m) (m) Second Second	Solution Solution

DΒ Number of Direction/ Elev/Diff Site Map Key Records Distance (m) (m)

Depth to Bedrock:

Well Depth: Overburden/Bedrock:

Pump Rate: Static Water Level: Flowing (Y/N):

Flow Rate: Clear/Cloudy:

020 Lot: 04 Concession: CON Concession Name:

Easting NAD83: Northing NAD83:

Zone: UTM Reliability:

Elevation:

17 633010.00

N83

4861168.00

margin of error: 30 m - 100 m

Order No: 21101500438

Elevrc:

East83:

North83:

Org CS:

UTMRC:

UTMRC Desc:

Location Method:

Zone:

PDF URL (Map): https://d2khazk8e83rdv.cloudfront.net/moe_mapping/downloads/2Water/Wells_pdfs/691\6919813.pdf

Additional Detail(s) (Map)

Well Completed Date: 1988/09/22 Year Completed: 1988 65.8368 Depth (m):

Latitude: 43.8916177780705 -79.3440065209279 Longitude: Path: 691\6919813.pdf

Bore Hole Information

Bore Hole ID: 10510136

DP2BR: Spatial Status: Code OB: Code OB Desc:

Open Hole: Cluster Kind:

Date Completed: 22-Sep-1988 00:00:00

Remarks: Elevrc Desc:

Location Source Date:

Improvement Location Source: Improvement Location Method: Source Revision Comment:

Supplier Comment:

Overburden and Bedrock

Materials Interval

932798653 Formation ID:

Layer:

Color:

General Color:

Mat1:

Most Common Material: **GRAVEL**

Mat2: Mat2 Desc: Mat3: Mat3 Desc:

24.0 Formation Top Depth: Formation End Depth: 35.0 Formation End Depth UOM: ft

Overburden and Bedrock

Materials Interval

Formation ID: 932798652

Layer: Color: General Color: **BROWN** Map Key Number of Direction/ Elev/Diff Site DB Records Distance (m) (m)

 Mat1:
 05

 Most Common Material:
 CLAY

 Mat2:
 12

 Mat2 Desc:
 STONES

Mat3: Mat3 Desc:

Formation Top Depth: 0.0 Formation End Depth: 24.0 Formation End Depth UOM: ft

Overburden and Bedrock

Materials Interval

Formation ID: 932798656

 Layer:
 5

 Color:
 3

 General Color:
 BLUE

 Mat1:
 05

 Most Common Material:
 CLAY

 Mat2:
 12

 Mat2 Desc:
 STONES

Mat3: Mat3 Desc:

Formation Top Depth: 180.0 Formation End Depth: 210.0 Formation End Depth UOM: ft

Overburden and Bedrock

Materials Interval

Formation ID: 932798657

Layer: 6
Color:

General Color:

Mat1:28Most Common Material:SANDMat2:10

Mat2 Desc: COARSE SAND

Mat3:

Mat3 Desc:

Formation Top Depth: 210.0 Formation End Depth: 216.0 Formation End Depth UOM: ft

Overburden and Bedrock

Materials Interval

Formation ID: 932798654

 Layer:
 3

 Color:
 3

 General Color:
 BLUE

 Mat1:
 05

 Most Common Material:
 CLAY

 Mat2:
 12

 Mat2 Desc:
 STONES

Mat3: Mat3 Desc:

Formation Top Depth: 35.0
Formation End Depth: 68.0
Formation End Depth UOM: ft

Overburden and Bedrock

Map Key Number of Direction/ Elev/Diff Site DB
Records Distance (m) (m)

Materials Interval

Formation ID: 932798655

 Layer:
 4

 Color:
 3

 General Color:
 BLUE

 Mat1:
 05

 Most Common Material:
 CLAY

 Mat2:
 85

 Mat2 Desc:
 SOFT

Mat3: Mat3 Desc:

Formation Top Depth: 68.0 Formation End Depth: 180.0 Formation End Depth UOM: ft

Method of Construction & Well

<u>Use</u>

Method Construction ID: 966919813

Method Construction Code:

Method Construction: Cable Tool

Other Method Construction:

Pipe Information

Pipe ID: 11058706

Casing No:

Comment: Alt Name:

Construction Record - Casing

Casing ID: 930823889

 Layer:
 1

 Material:
 1

 Open Hole or Material:
 STEEL

 Depth From:
 210.0

 Casing Diameter:
 6.0

Casing Diameter UOM: inch Casing Depth UOM: ft

Construction Record - Screen

Screen ID: 933396680

 Layer:
 1

 Slot:
 018

 Screen Top Depth:
 210.0

 Screen End Depth:
 216.0

Screen Material:

Screen Depth UOM: ft Screen Diameter UOM: inch Screen Diameter: 6.0

Results of Well Yield Testing

Pump Test ID: 996919813

Pump Set At:

Static Level:30.0Final Level After Pumping:216.0Recommended Pump Depth:15.0

Map Key Number of Direction/ Elev/Diff Site DB Records Distance (m) (m)

Pumping Rate: 15.0

 Flowing Rate:
 15.0

 Recommended Pump Rate:
 15.0

 Levels UOM:
 ft

 Rate UOM:
 GPM

 Water State After Test Code:
 1

 Water State After Test:
 CLEAR

Pumping Test Method: 1
Pumping Duration HR: 4
Pumping Duration MIN: 0
Flowing: No

Draw Down & Recovery

 Pump Test Detail ID:
 935150742

 Test Type:
 Draw Down

 Test Duration:
 60

 Test Level:
 216.0

 Test Level UOM:
 ft

Water Details

 Water ID:
 934002751

 Layer:
 1

 Kind Code:
 1

 Kind:
 FRESH

 Water Found Depth:
 210.0

 Water Found Depth UOM:
 ft

33 1 of 1 SSE/0.0 210.0 / -9.84 3803 MAJOR MACKENZIE DR WWIS

Well ID: 7230120

Construction Date:
Primary Water Use: Monitoring

Sec. Water Use:
Final Well Status:
Observation Wells

Water Type:

Casing Material:

Audit No: Z187267 **Tag:** A167940

Construction
Method:

Elevation (m):

Elevation Reliability: Depth to Bedrock: Well Depth:

Overburden/Bedrock: Pump Rate:

Static Water Level: Flowing (Y/N): Flow Rate: Clear/Cloudy: Markham ON

Data Entry Status:

Data Src:

Date Received: 10/27/2014
Selected Flag: TRUE
Abandonment Rec:
Contractor: 7360

Form Version:

Owner:

Street Name: 3803 MAJOR MACKENZIE DR

7

County: YORK AND TORONTO

MARKHAM TOWN (MARKHAM TWP)

Order No: 21101500438

Municipality: Site Info:

Lot:

Concession: Concession Name: Easting NAD83: Northing NAD83:

Zone:

UTM Reliability:

PDF URL (Map): https://d2khazk8e83rdv.cloudfront.net/moe_mapping/downloads/2Water/Wells_pdfs/723\7230120.pdf

Additional Detail(s) (Map)

 Well Completed Date:
 2014/09/19

 Year Completed:
 2014

 Depth (m):
 12.192

Latitude: 43.8919755004085

Map Key Number of Direction/ Elev/Diff Site DB
Records Distance (m) (m)

Longitude: -79.3413571897337 **Path:** 723\7230120.pdf

Bore Hole Information

Bore Hole ID: 1005178760 Elevation:

DP2BR: Elevrc: Spatial Status: 17 Zone: Code OB: East83: 633222.00 Code OB Desc: North83: 4861212.00 Open Hole: UTM83 Org CS: Cluster Kind: UTMRC:

Date Completed: 19-Sep-2014 00:00:00 **UTMRC Desc:** margin of error : 30 m - 100 m

Remarks: Location Method: v
Elevrc Desc:

Location Source Date: Improvement Location Source: Improvement Location Method: Source Revision Comment: Supplier Comment:

<u>Overburden and Bedrock</u> <u>Materials Interval</u>

Formation ID: 1005363312

 Layer:
 2

 Color:
 2

 General Color:
 GREY

 Mat1:
 28

 Most Common Material:
 SAND

 Mat2:
 06

 Mat2 Desc:
 SILT

Mat3: Mat3 Desc:

Formation Top Depth: 20.0 Formation End Depth: 40.0 Formation End Depth UOM: ft

Overburden and Bedrock

Materials Interval

Formation ID: 1005363311

 Layer:
 1

 Color:
 6

 General Color:
 BROWN

 Mat1:
 28

 Most Common Material:
 SAND

Mat2:

Mat2 Desc: 75

Mat3 Desc: LIGHT-COLOURED

Formation Top Depth: 0.0 Formation End Depth: 20.0 Formation End Depth UOM: ft

Annular Space/Abandonment

Sealing Record

Plug ID: 1005363319

 Layer:
 1

 Plug From:
 32.0

 Plug To:
 0.0

DΒ Map Key Number of Direction/ Elev/Diff Site Records Distance (m) (m)

Plug Depth UOM:

Method of Construction & Well

<u>Use</u>

Method Construction ID: 1005363318

ft

Method Construction Code: Boring **Method Construction:**

Other Method Construction:

Pipe Information

Pipe ID: 1005363310

Casing No:

Comment: Alt Name:

Construction Record - Casing

Casing ID: 1005363315

Layer: Material: 5

Open Hole or Material: **PLASTIC** Depth From: 0.0 Depth To: 35.0 Casing Diameter: 0.75 Casing Diameter UOM: inch

Casing Depth UOM:

Construction Record - Screen

1005363316 Screen ID:

Layer: .10

Slot: Screen Top Depth: 35.0 Screen End Depth: 40.0 Screen Material: 5 Screen Depth UOM: ft Screen Diameter UOM: inch Screen Diameter: 0.75

Water Details

Water ID: 1005363314

Layer: Kind Code: 8 Untested Kind: Water Found Depth: 11.0 ft Water Found Depth UOM:

Hole Diameter

Hole ID: 1005363313

Diameter: 6.0 Depth From: 0.0 Depth To: 40.0 Hole Depth UOM: ft Hole Diameter UOM: inch

Unplottable Summary

Total: 31 Unplottable sites

DB	Company Name/Site Name	Address	City	Postal
CA	The Corporation of the Town of Markham	from Major Mackenzie Drive to Elgin Mills Road Rd Lots 21-25, Concession 3	Markham ON	
CA	MARKHAM TOWN TOWN CENTRE BLVD.	WARDEN AVE.	MARKHAM TOWN ON	
CA	IPCF PROPERTIES INC.	WARDEN AVE., PLAN 65R-7822	MARKHAM TOWN ON	
CA		Part of Lot 22, Plan 65M-2230	Markham ON	
CA		Part Lot 20, Conc. 5	Markham ON	
CA		Part Lot 20, Conc. 5	Markham ON	
CA	Warden Avenue Watermain	Warden Avenue	Markham ON	
CA	MATTAMY (UNIONVILLE) INC.	MAJOR MACKENZIE DRIVE	MARKHAM TOWN ON	
CA	MARKHAM TOWN	WARDEN AVE.	MARKHAM TOWN ON	
CA	SIXTEENTH WARDEN LIMITED- ARMADALE CENTRE	STREET 'A'/WARDEN AVE PHASE 5	MARKHAM TOWN ON	
CA	URI SAKS INVESTMENTS	NORTHEAST CORNER OF WARDEN AVE	MARKHAM TOWN ON	
CA	MARKHAM TOWN TOWN CENTRE BLVD.	WARDEN AVE.	MARKHAM TOWN ON	
CA	SIXTEENTH WARDEN LIMITED- ARMADALE CENTRE	STREET'A'/WARDEN AVE. PH. 5	MARKHAM TOWN ON	
CA	The Corporation of the Town of Markham	from Major Mackenzie Drive to Elgin Mills Road Rd Lots 21-25, Concession 3	Markham ON	
CA	The Corporation of the Town of Markham	from Major Mackenzie Drive to Elgin Mills Road Rd Lots 21-25, Concession 3	Markham ON	
ECA	Berczy Warden Holdings Inc.		Markham ON	L4K 4R1
ECA	Neamsby Investments Inc.	Part of Lot 22, Plan 65M-2230	Markham ON	L6T 1T1

ECA	The Corporation of the Town of Markham	South of Major Mackenzie Drive, east of Warden Avenue	Markham ON	L3R 9W3
ECA	The Corporation of the Town of Markham	Warden Avenue	Markham ON	L3R 9W3
PTTW	Angus Glen Development Ltd.	Lot 24, Concession 5 TOWN OF MARKHAM	ON	
PTTW	Angus Glen Development Ltd.	Lot 21, Lot 24, Concession 5 TOWN OF MARKHAM	ON	
PTTW	Meadowbrook Golf and Country Club	Lot 23, Concession 5 Markham	ON	
PTTW	Angus Glen Golf Club Ltd.	Lot 21, Concession 5 and Lot 24, Concession 5, Markham TOWN OF MARKHAM	ON	
SPL	Kapp Construction Ltd.	Major Mackenzie Drive	Markham ON	
SPL	Kapp Construction Ltd.	Major MacKenzie Drive (general)	Markham ON	
SPL	Miller Waste Systems Inc.	ON ELGIN MILLS RD., BETWEEN KENNEDY RD AND WARDEN RD. <unofficial></unofficial>	Markham ON	
SPL	Powerstream Inc.	Major MacKenzie Drive (general)	Markham ON	
SPL		Major MacKenzie Drive (general)	Markham ON	
SPL	Kapp Construction Ltd.	Major MacKenzie Drive (general)	Markham ON	
SPL	Toronto Transit Commission	Major Mackenzie Drive	Markham ON	
SPL	Enbridge Gas Distribution Inc.	East Side of Warden Ave	Markham ON	

Unplottable Report

Site: The Corporation of the Town of Markham

from Major Mackenzie Drive to Elgin Mills Road Rd Lots 21-25, Concession 3 Markham ON

Revoked and/or Replaced

Database: CA

Certificate #: 3935-7J6N7U Application Year: 2008 9/4/2008 Issue Date:

Municipal and Private Sewage Works Approval Type:

Status:

Application Type: Client Name: Client Address: Client City: Client Postal Code: Project Description: Contaminants:

Emission Control:

MARKHAM TOWN TOWN CENTRE BLVD. Site: WARDEN AVE. MARKHAM TOWN ON

Database:

Certificate #: 3-0677-88-Application Year: 88 8/3/1990 Issue Date:

Municipal sewage Approval Type: Status: Approved in 1990

Application Type: Client Name: Client Address: Client City: Client Postal Code:

Project Description: Contaminants: **Emission Control:**

Site: IPCF PROPERTIES INC.

WARDEN AVE., PLAN 65R-7822 MARKHAM TOWN ON

Database:

Certificate #: 8-3296-94-Application Year: 94 Issue Date: 9/9/1994 Industrial air Approval Type: Approved Status:

Application Type: Client Name: Client Address: Client City: Client Postal Code:

Project Description: SPACE & WATER HEATERS, ON-SITE BAKERY

Contaminants: Nitrogen Oxides, Odour/Fumes

Emission Control: No Controls

Site:

Part of Lot 22, Plan 65M-2230 Markham ON

Certificate #: 4712-4VNRB7 Database:

Application Year: 01
Issue Date: 5/1/01

Approval Type: Municipal & Private sewage

Status: Approved

Application Type: New Certificate of Approval Client Name: Neamsby Investments Inc.

Client Address: 7501 Keele Street, Suite 100, Concord

Client City: Vaughan Client Postal Code: Vaughan L6T 1T1

Project Description: Construction of an on-site SWM system to attenuate major storm peak run-off to an allowable design discharge of

184.4 L/s and to provide spill and sediment control

Contaminants: Emission Control:

Site:
Part Lot 20, Conc. 5 Markham ON

Database:
CA

Certificate #: 0741-4MLKN7

Application Year: 00
Issue Date: 7/31/00

Approval Type: Municipal & Private water

Status: Approved

Application Type:New Certificate of ApprovalClient Name:Angus Glen Developments Ltd.

Client Address: 10060 Kennedy Road

Client City: Markham Client Postal Code: Markham L6C 1N9

Project Description: Construction of watermains on Pinehurst Road (Street 'A'), The Mews (Street 'B'), Schoolhouse Way (Street 'C'),

Prospector's Drive, Block 56/Lane 'BB', and Block 60. Project 19T-95026, Regional Municipality of York.

Contaminants: Emission Control:

Site:
Part Lot 20, Conc. 5 Markham ON
Database:
CA

Certificate #: 1850-4MLKD2

Application Year:00Issue Date:7/31/00

Approval Type: Municipal & Private sewage

Status: Approved

Application Type: New Certificate of Approval Client Name: Angus Glen Developments Ltd.

Client Address: 10060 Kennedy Road

Client City: Markham Client Postal Code: Markham L6C 1N9

Project Description: Construction of storm and sanitary sewers on Pinehurst Road (Street 'A'), The Mews (Street 'B'), Schoolhouse Way

(Street 'C'), and Prospector's Drive. Construction of only storm sewers on Lane 'BB'. Construction of foundation drain collectors on The Mews (Street 'B') and Schoolhouse Way (Street 'C). Project 19T-95026, Regional

Order No: 21101500438

Municipality of York.

Contaminants: Emission Control:

<u>Site:</u> Warden Avenue Watermain
Warden Avenue Markham ON
Database:
CA

Certificate #: 3026-5EDSAX

Application Year:02Issue Date:9/30/02

Approval Type: Municipal & Private water

Status: Approved

Application Type: New Certificate of Approval

Client Name: The Corporation of the Town of Markham

Client Address: 101 Town Centre Boulevard

Client City: Markham

Client Postal Code: L3R 9W3

Project Description: Watermain construction on Warden Avenue

Contaminants: Emission Control:

Site: MATTAMY (UNIONVILLE) INC.

MAJOR MACKENZIE DRÍVE MARKHAM TOWN ON

Database:

Certificate #:3-1240-97-Application Year:97Issue Date:9/16/1997Approval Type:Municipal sewageStatus:Approved

Application Type: Client Name: Client Address: Client City: Client Postal Code: Project Description: Contaminants: Emission Control:

Site: MARKHAM TOWN

WARDEN AVE. MARKHAM TOWN ON

Database:

Database:

CA

Certificate #:7-0461-87-Application Year:87Issue Date:6/8/1987Approval Type:Municipal waterStatus:Approved

Application Type: Client Name: Client Address: Client City: Client Postal Code: Project Description: Contaminants: Emission Control:

<u>Site:</u> SIXTEENTH WARDEN LIMITED-ARMADALE CENTRE STREET 'A'/WARDEN AVE PHASE 5 MARKHAM TOWN ON

481--4- H

 Certificate #:
 7-1770-89

 Application Year:
 89

 Issue Date:
 11/10/1989

 Approval Type:
 Municipal water

 Status:
 Approved

Client Name: Client Address: Client City: Client Postal Code: Project Description: Contaminants: Emission Control:

Application Type:

Site: URI SAKS INVESTMENTS

NORTHEAST CORNER OF WARDEN AVE MARKHAM TOWN ON

Database:

Order No: 21101500438

 Certificate #:
 7-0138-89

 Application Year:
 89

 Issue Date:
 2/7/1989

Approval Type: Municipal water Status: Approved

Application Type: Client Name: Client Address: Client City: Client Postal Code: Project Description: Contaminants: Emission Control:

<u>Site:</u> MARKHAM TOWN TOWN CENTRE BLVD. WARDEN AVE. MARKHAM TOWN ON Database:

 Certificate #:
 7-0596-88

 Application Year:
 88

 Issue Date:
 8/3/1990

 Approval Type:
 Municipal water

 Status:
 Approved in 1990

Application Type:
Client Name:
Client Address:
Client City:
Client Postal Code:
Project Description:
Contaminants:

Emission Control:

<u>Site:</u> SIXTEENTH WARDEN LIMITED-ARMADALE CENTRE STREET'A'/WARDEN AVE. PH. 5 MARKHAM TOWN ON Database:

 Certificate #:
 3-2131-89

 Application Year:
 89

 Issue Date:
 11/10/1989

 Approval Type:
 Municipal sewage

 Status:
 Approved

Application Type: Client Name: Client Address: Client City: Client Postal Code: Project Description: Contaminants:

Emission Control:

Site: The Corporation of the Town of Markham

from Major Mackenzie Drive to Elgin Mills Road Rd Lots 21-25, Concession 3 Markham ON

Database:

Order No: 21101500438

 Certificate #:
 7707-7QMM3Q

 Application Year:
 2009

 Issue Date:
 3/31/2009

Approval Type: Municipal and Private Sewage Works

Status: Approved

Application Type: Client Name: Client Address: Client City: Client Postal Code: Project Description: Contaminants: Emission Control:

The Corporation of the Town of Markham Site:

from Major Mackenzie Drive to Elgin Mills Road Rd Lots 21-25, Concession 3 Markham ON

Database:

CA

ECA

Order No: 21101500438

Certificate #: 2588-7GNGNG

Application Year: 2008 Issue Date: 7/21/2008

Approval Type: Municipal and Private Sewage Works

Status:

Application Type: Client Name: Client Address: Client City: Client Postal Code: Project Description:

Approved

Contaminants: **Emission Control:**

Site: Berczy Warden Holdings Inc. Database: Markham ON L4K 4R1 **ECA**

2662-C8VHE4 Approval No: **MOE District:** York-Durham

December, 3 2021 Approval Date: City: Status: Approved Longitude: Record Type: **ECA** Latitude:

IDS Link Source: Geometry X: -8832501.3948 SWP Area Name: Toronto Geometry Y: 5448975.209600002

ECA-MUNICIPAL AND PRIVATE SEWAGE WORKS Approval Type: Project Type: MUNICIPAL AND PRIVATE SEWAGE WORKS

Business Name: Berczy Warden Holdings Inc.

Address: Full Address:

Full PDF Link: https://www.accessenvironment.ene.gov.on.ca/instruments/4709-C8LJU5-14.pdf

PDF Site Location:

Database: Site: Neamsby Investments Inc. Part of Lot 22, Plan 65M-2230 Markham ON L6T 1T1 **ECA**

Approval No: 4712-4VNRB7 **MOE District:** 2001-05-01 Approval Date: City: Status: Approved Longitude: **ECA** Record Type: Latitude: **IDS** Link Source: Geometry X: SWP Area Name: Geometry Y:

ECA-MUNICIPAL AND PRIVATE SEWAGE WORKS Approval Type: Project Type: MUNICIPAL AND PRIVATE SEWAGE WORKS

Neamsby Investments Inc. **Business Name:** Part of Lot 22, Plan 65M-2230 Address:

Full Address: Full PDF Link: https://www.accessenvironment.ene.gov.on.ca/instruments/7743-4V7MFU-14.pdf

PDF Site Location:

The Corporation of the Town of Markham Database: Site:

South of Major Mackenzie Drive, east of Warden Avenue Markham ON L3R 9W3

Approval No: 5046-7PZK5K **MOE District:** York-Durham

Approval Date: 2009-03-11 City:

Status: Approved Longitude: -79.3315 **ECA** Record Type: Latitude: 43.8967

Link Source: **IDS** Geometry X: SWP Area Name: Toronto Geometry Y:

Approval Type: ECA-MUNICIPAL AND PRIVATE SEWAGE WORKS Project Type: MUNICIPAL AND PRIVATE SEWAGE WORKS The Corporation of the Town of Markham **Business Name:**

Address: South of Major Mackenzie Drive, east of Warden Avenue Full Address: Full PDF Link: PDF Site Location:

https://www.accessenvironment.ene.gov.on.ca/instruments/9009-7PUNA8-14.pdf

<u>Site:</u> The Corporation of the Town of Markham

Warden Avenue Markham ON L3R 9W3

Database: ECA

3026-5EDSAX Approval No: **MOE District:** Approval Date: 2002-09-30 City: Status: Approved Longitude: Record Type: **ECA** Latitude: Link Source: **IDS** Geometry X: SWP Area Name: Geometry Y:

Approval Type:ECA-Municipal and Private Water WorksProject Type:Municipal and Private Water WorksBusiness Name:The Corporation of the Town of Markham

Address: Warden Avenue

Full Address: Full PDF Link: PDF Site Location:

<u>Site:</u> Angus Glen Development Ltd.

Lot 24, Concession 5 TOWN OF MARKHAM ON

Database: PTTW

EBR Registry No: IA9E0719 Decision Posted:
Ministry Ref No: 99P3016 Exception Posted:

Notice Type:Instrument\sDecisionSection:Notice Stage:Act 1:

Notice Date: December\s10,\s2002 Act 2:

Proposal Date: June\s18,\s1999 Site Location Map:

Year: 1999

Instrument Type: (OWRA\ss.\s34)\s-\sPermit\sto\sTake\sWater

Off Instrument Name:

Posted By:

Company Name: Angus\sGlen\sDevelopment\sLtd.

Site Address: Location Other: Proponent Name:

Proponent Address: 10060\sKennedy\sRoad,\sMarkham\sOntario,\sL6C\s1N9

Comment Period:

URL:

Site Location Details:

Lot 24, Concession 5 TOWN OF MARKHAM

Site: Angus Glen Development Ltd.

Lot 21, Lot 24, Concession 5 TOWN OF MARKHAM ON

Database: PTTW

Order No: 21101500438

EBR Registry No: IA02E1525 Decision Posted:
Ministry Ref No: 94-P-3064 Exception Posted:
No: IA02E1525 Decision Posted:

Notice Type:Instrument\sDecisionSection:Notice Stage:Act 1:Notice Date:January\s31,\s2003Act 2:

Proposal Date: December\s03,\s2002 Site Location Map:

Year: 2002

Instrument Type: (OWRA\ss.\s34)\s-\sPermit\sto\sTake\sWater

Off Instrument Name:

Posted By:

Company Name: Angus\sGlen\sDevelopment\sLtd.

Site Address: Location Other: Proponent Name: Proponent Address: 10060\sKennedy\sRoad,\sMarkham\sOntario,\sL6C\s1N9

Comment Period:

URL:

Site Location Details:

Lot 21, Lot 24, Concession 5 TOWN OF MARKHAM

Meadowbrook Golf and Country Club Database: Site: PTTW Lot 23, Concession 5 Markham ON

IA01E0886 EBR Registry No: Decision Posted: Ministry Ref No: 01-P-3008 Exception Posted:

Section: Notice Type: Instrument\sDecision Notice Stage: Act 1: Notice Date: June\s23,\s2005 Act 2:

Proposal Date: June\s21,\s2001 Site Location Map:

2001 Year:

Instrument Type: (OWRA\ss.\s34)\s-\sPermit\sto\sTake\sWater

Off Instrument Name:

Posted By:

Company Name: Meadowbrook\sGolf\sand\sCountry\sClub

Site Address: Location Other: Proponent Name:

Proponent Address: P.O.\sBox\s670,\sGormley\sOntario,\sL0H\s1G0

Comment Period:

URL:

Site Location Details:

Lot 23, Concession 5 Markham

Site: Angus Glen Golf Club Ltd. Database: Lot 21, Concession 5 and Lot 24, Concession 5, Markham TOWN OF MARKHAM ON

010-2445 EBR Registry No: Decision Posted: Ministry Ref No: 0844-7ABQF2 Exception Posted:

Notice Type: Instrument\sDecision Section: Notice Stage: Act 1: Notice Date: April\s29,\s2008 Act 2:

Proposal Date: January\s03,\s2008 Site Location Map:

Year: 2008

Instrument Type: (OWRA\ss.\s34)\s-\sPermit\sto\sTake\sWater

Off Instrument Name:

Posted By: Company Name: Angus\sGlen\sGolf\sClub\sLtd.

Site Address: Location Other: Proponent Name:

Proponent Address: 10060\sKennedy\sRoad,\sMarkham\sOntario,\sCanada\sL6C\s1N9

Comment Period:

URL:

Site Location Details:

Lot 21, Concession 5 and Lot 24, Concession 5, Markham TOWN OF MARKHAM

Site: Kapp Construction Ltd. Database: SPL

Major Mackenzie Drive Markham ON

Ref No: 3848-7DKTVY Discharger Report: Site No: Material Group: Incident Dt:

Health/Env Conseq: Client Type:

Incident Cause: Sector Type: Other Motor Vehicle

Incident Event: Agency Involved: Contaminant Code: Nearest Watercourse:

HYDRAULIC OIL Contaminant Name: Site Address:

Site District Office: York-Durham Contaminant Limit 1: Contam Limit Freq 1:

Site Postal Code: Site Region:

Environment Impact: Possible Site Municipality: Markham

Nature of Impact: Surface Water Pollution Site Lot: Receiving Medium: Site Conc:

Northing: NA NA

Database:

Order No: 21101500438

MOE Response: No Field Response Easting: Dt MOE Arvl on Scn: Site Geo Ref Accu:

MOE Reported Dt: 4/10/2008 Site Map Datum:

Dt Document Closed: 4/26/2008 SAC Action Class: Watercourse Spills

Incident Reason: Source Type:

Site Name: Major Mackenzie Drive

Site County/District: Site Geo Ref Meth:

Kapp Construction Ltd.

Year:

Contaminant UN No 1:

Receiving Env:

Site:

York Region/Kapp Const - oil from overturn crane near creek Incident Summary:

Contaminant Qty:

Major MacKenzie Drive (general) Markham ON

SPL

7685-7DB4QQ Ref No: Discharger Report: Site No: Material Group: Incident Dt: Health/Env Conseq: Year:

Client Type:

Sector Type: Discharge Or Bypass To A Watercourse Incident Cause: Other

Incident Event: Agency Involved: Contaminant Code: Nearest Watercourse: Contaminant Name: Site Address:

York-Durham Contaminant Limit 1: Site District Office:

Contam Limit Freg 1: Site Postal Code: Contaminant UN No 1: Site Region:

Site Municipality: Markham Environment Impact: Possible

Surface Water Pollution Nature of Impact: Site Lot: Receiving Medium: Site Conc:

Receiving Env: NA Northing: MOE Response: Priority Field Response Easting: NA

Site Geo Ref Accu: Dt MOE Arvl on Scn: 3/25/2008 4/1/2008 **MOE** Reported Dt: Site Map Datum:

Dt Document Closed: 5/25/2008 SAC Action Class: Watercourse Spills

Incident Reason: Spill Source Type:

Site Name: Major MacKenzie Drive (general)

Site County/District: Site Geo Ref Meth:

Incident Summary: York Region/Kapp Const - oil from overturn crane near creek

Contaminant Qty:

Site: Miller Waste Systems Inc. Database: ON ELGIN MILLS RD., BETWEEN KENNEDY RD AND WARDEN RD.<UNOFFICIAL> Markham ON

3481-5UCRQJ Ref No: Discharger Report: Oil Site No: Material Group: Incident Dt: 12/18/2003 Health/Env Conseq:

Year: Client Type:

Incident Cause: Other Transport Accident Sector Type: Transport Truck Incident Event: Agency Involved:

Contaminant Code: 13 Nearest Watercourse:

Contaminant Name: **DIESEL FUEL** Site Address:

York-Durham Contaminant Limit 1: Site District Office:

Contam Limit Freg 1: Site Postal Code: Contaminant UN No 1: Site Region: Central Environment Impact: Possible Site Municipality: Markham

Nature of Impact: Soil Contamination Site Lot: Site Conc: Receiving Medium: I and Receiving Env: Northina:

MOE Response: Easting: Dt MOE Arvl on Scn: Site Geo Ref Accu:

MOE Reported Dt:

12/18/2003 **Dt Document Closed:**

Incident Reason: Error-Operator error

Source Type: ON ELGIN MILLS RD., BETWEEN KENNEDY RD AND WARDEN RD. <UNOFFICIAL>

Site Name: Site County/District: Site Geo Ref Meth:

Miller Waste Sys.,90 L diesel to ditch/rd,clning Incident Summary:

Contaminant Qty: 90 L

Site: Powerstream Inc. Major MacKenzie Drive (general) Markham ON **SPL**

Ref No: 6737-74DS7M Discharger Report: Oil Site No: Material Group:

Major MacKenzie Drive (general)

Incident Dt: Year:

Incident Cause: Sector Type: Discharge Or Bypass To A Watercourse

No Field Response

Error-Operator error

6/21/2007

11/3/2007

Incident Event:

Contaminant Code:

TRANSFORMER OIL (N.O.S.) Contaminant Name:

Contaminant Limit 1: Contam Limit Freq 1: Contaminant UN No 1:

Environment Impact: Confirmed Nature of Impact: Other Impact(s); Soil Contamination; Surface

Water Pollution

Receiving Medium: Land & Water

Receiving Env: MOE Response:

Dt MOE Arvl on Scn: **MOE** Reported Dt:

Dt Document Closed: Incident Reason: Site Name:

Site County/District:

Site Geo Ref Meth: Incident Summary:

Contaminant Qty:

Powerstream - 90L of mineral oil to CB & ditch 90 L

7486-75HJV8 Ref No:

Major MacKenzie Drive (general) Markham ON

HYDRAULIC OIL

Site No: Incident Dt: Year:

Site:

Incident Cause: Other Discharges Incident Event:

Contaminant Code:

Contaminant Name: Contaminant Limit 1: Contam Limit Freq 1: Contaminant UN No 1:

Environment Impact:

Nature of Impact: Receiving Medium:

Land Receiving Env:

Confirmed Soil Contamination

Site Conc:

Northing: NA Database:

Health/Env Conseq:

Client Type:

Site Map Datum:

SAC Action Class:

Spill to Land

Transformer

Markham

Agency Involved: Nearest Watercourse:

Site Address: Site District Office: Site Postal Code: Site Region:

Site Municipality:

Site Lot:

Site Conc: Northing: NA NA Easting:

Site Geo Ref Accu: Site Map Datum: SAC Action Class: Source Type:

Database: SPL

Oil

Markham

Order No: 21101500438

Discharger Report: Material Group:

Health/Env Conseq:

Client Type: Sector Type:

Other Motor Vehicle Agency Involved:

Nearest Watercourse: Site Address: Site District Office: Site Postal Code:

Site Region: Site Municipality:

Site Lot:

NA MOE Response: No Field Response Easting:

Dt MOE Arvl on Scn: Site Geo Ref Accu: MOE Reported Dt: 7/27/2007 Site Map Datum: Dt Document Closed: 9/14/2007 SAC Action Class: Incident Reason: Source Type:

Site Name: Major MacKenzie Drive (general)

Site County/District: Site Geo Ref Meth:

Incident Event:

Incident Summary: MVA: Car and Dump truck, 20-30 L Hyd. Oil to RD.

Contaminant Qty:

Site: Kapp Construction Ltd. Database: Major MacKenzie Drive (general) Markham ON SPL

Agency Involved:

Order No: 21101500438

0243-7D3L8Q Ref No: Discharger Report: Site No: Material Group:

Incident Dt: Health/Env Conseq: Year: Client Type:

Incident Cause: Discharge Or Bypass To A Watercourse Sector Type: Other

Contaminant Code: Nearest Watercourse:

Contaminant Name: OIL (PETROLEUM BASED, NOT SPECIFIED) Site Address:

Contaminant Limit 1: Site District Office: York-Durham Contam Limit Freq 1: Site Postal Code:

Contaminant UN No 1: Site Region:

Environment Impact: Markham Confirmed Site Municipality:

Nature of Impact: Site Lot: Soil Contamination; Surface Water Pollution Receiving Medium: Site Conc:

Receiving Env: Northina: NA

MOE Response: Priority Field Response Easting: NA Site Geo Ref Accu: Dt MOE Arvl on Scn: 3/25/2008

3/25/2008 Site Map Datum: MOE Reported Dt: **Dt Document Closed:** 5/25/2008 SAC Action Class:

Watercourse Spills Spill Incident Reason: Source Type:

Site Name: Major MacKenzie Drive (general)

Site County/District: Site Geo Ref Meth:

York Region/Kapp Const - oil from overturn crane near creek Incident Summary:

other - see incident description Contaminant Qty:

Major Mackenzie Drive Markham ON

Site: **Toronto Transit Commission** Database:

Ref No: 4340-8XPMJJ Discharger Report:

Site No: Material Group: Incident Dt: 31-AUG-12 Health/Env Conseq:

Year: Client Type: Incident Cause: Sector Type: Incident Event: Agency Involved: Contaminant Code: Nearest Watercourse:

Contaminant Name: OIL (PETROLEUM BASED, NOT SPECIFIED) Site Address: Major Mackenzie Drive

Contaminant Limit 1: Site District Office:

Contam Limit Freq 1: Site Postal Code: Contaminant UN No 1: Site Region:

Confirmed Site Municipality: Markham Environment Impact:

Site Lot: Nature of Impact: Receiving Medium: Site Conc:

Receiving Env: Northing: NA NA MOE Response: No Field Response Easting: Dt MOE Arvl on Scn: Site Geo Ref Accu: NA

MOE Reported Dt: 31-AUG-12 Site Map Datum: NA **Dt Document Closed:** 05-JUL-13 SAC Action Class: Land Spills

Incident Reason: Source Type:

Site Name: Major Mackenzie Drive

Site County/District:

Site Geo Ref Meth: NA Incident Summary: TTC: 30 L oil to grnd, cleaned

Contaminant Qty: 30 l

Site: Enbridge Gas Distribution Inc.

East Side of Warden Ave Markham ON

Database: SPL

Order No: 21101500438

Other

Ref No:4084-8KWQWDDischarger Report:Site No:Material Group:

Site No:

Incident Dt: 8/20/2011

Year:

Material Group:

Health/Env Conseq:

Client Type:

Year: Client Type: Incident Cause: Other Discharges Sector Type:

Incident Event: Agency Involved:

Contaminant Code: 99 Nearest Watercourse:

Contaminant Name:DRILL MUD (BENTONITE & WATER)Site Address:East Side of Warden AveContaminant Limit 1:Site District Office:

Contaminant Limit 1: Site District Office Contam Limit Freq 1: Site Postal Code: Contaminant UN No 1: Site Region:

Environment Impact: Not Anticipated Site Municipality: Markham

Nature of Impact:Surface Water PollutionSite Lot:Receiving Medium:Site Conc:Receiving Env:Northing:

MOE Response: No Field Response Easting:

Dt MOE Arvl on Scn:Site Geo Ref Accu:MOE Reported Dt:8/20/2011Site Map Datum:

MOE Reported Dt: 8/20/2011 Site Map Datum:

Dt Document Closed: 8/27/2011 SAC Action Class: Watercourse Spills

Incident Reason: Spill Source Type:

Site Name: Rouge River<UNOFFICIAL> Site County/District:

Site Geo Ref Meth:
Incident Summary: Enbridge: 5L Drilling mud to Rouge River

Contaminant Qty: 5 L

Appendix: Database Descriptions

Environmental Risk Information Services (ERIS) can search the following databases. The extent of historical information varies with each database and current information is determined by what is publicly available to ERIS at the time of update. **Note:** Databases denoted with " * " indicates that the database will no longer be updated. See the individual database description for more information.

Abandoned Aggregate Inventory:

Provincial

AAGR

The MAAP Program maintains a database of abandoned pits and quarries. Please note that the database is only referenced by lot and concession and city/town location. The database provides information regarding the location, type, size, land use, status and general comments.*

Government Publication Date: Sept 2002*

Aggregate Inventory:

Provincial AGR

The Ontario Ministry of Natural Resources maintains a database of all active pits and quarries. The database provides information regarding the registered owner/operator, location name, operation type, approval type, and maximum annual tonnage.

Government Publication Date: Up to Nov 2021

Abandoned Mine Information System:

Provincial

AMIS

The Abandoned Mines Information System contains data on known abandoned and inactive mines located on both Crown and privately held lands. The information was provided by the Ministry of Northern Development and Mines (MNDM), with the following disclaimer: "the database provided has been compiled from various sources, and the Ministry of Northern Development and Mines makes no representation and takes no responsibility that such information is accurate, current or complete". Reported information includes official mine name, status, background information, mine start/end date, primary commodity, mine features, hazards and remediation.

Government Publication Date: 1800-Mar 2022

Anderson's Waste Disposal Sites:

Private

ANDR

The information provided in this database was collected by examining various historical documents which aimed to characterize the likely position of former waste disposal sites from 1860 to present. The research initiative behind the creation of this database was to identify those sites that are missing from the Ontario MOE Waste Disposal Site Inventory, as well as to provide revisions and corrections to the positions and descriptions of sites currently listed in the MOE inventory. In addition to historic waste disposal facilities, the database also identifies certain auto wreckers and scrap yards that have been extrapolated from documentary sources. Please note that the data is not warranted to be complete, exhaustive or authoritative. The information was collected for research purposes only.

Government Publication Date: 1860s-Present

Aboveground Storage Tanks:

Provincial

AST

Historical listing of aboveground storage tanks made available by the Department of Natural Resources and Forestry. Includes tanks used to hold water or petroleum. This dataset has been retired as of September 25, 2014 and will no longer be updated.

Government Publication Date: May 31, 2014

Automobile Wrecking & Supplies:

Private

AUWR

Order No: 21101500438

This database provides an inventory of known locations that are involved in the scrap metal, automobile wrecking/recycling, and automobile parts & supplies industry. Information is provided on the company name, location and business type.

Government Publication Date: 1999-Sep 30, 2021

Borehole: Provincial BORE

A borehole is the generalized term for any narrow shaft drilled in the ground, either vertically or horizontally. The information here includes geotechnical investigations or environmental site assessments, mineral exploration, or as a pilot hole for installing piers or underground utilities. Information is from many sources such as the Ministry of Transportation (MTO) boreholes from engineering reports and projects from the 1950 to 1990's in Southern Ontario. Boreholes from the Ontario Geological Survey (OGS) including The Urban Geology Analysis Information System (UGAIS) and the York Peel Durham Toronto (YPDT) database of the Conservation Authority Moraine Coalition. This database will include fields such as location, stratigraphy, depth, elevation, year drilled, etc. For all water well data or oil and gas well data for Ontario please refer to WWIS and OOGW.

Government Publication Date: 1875-Jul 2018

Certificates of Approval:

Provincial CA

This database contains the following types of approvals: Air & Noise, Industrial Sewage, Municipal & Private Sewage, Waste Management Systems and Renewable Energy Approvals. The MOE in Ontario states that any facility that releases emissions to the atmosphere, discharges contaminants to ground or surface water, provides potable water supplies, or stores, transports or disposes of waste, must have a Certificate of Approval before it can operate lawfully. Fields include approval number, business name, address, approval date, approval type and status. This database will no longer be updated, as CofA's have been replaced by either Environmental Activity and Sector Registry (EASR) or Environmental Compliance Approval (ECA). Please refer to those individual databases for any information after Oct.31, 2011.

Government Publication Date: 1985-Oct 30, 2011*

Dry Cleaning Facilities: Federal CDRY

List of dry cleaning facilities made available by Environment and Climate Change Canada. Environment and Climate Change Canada's Tetrachloroethylene (Use in Dry Cleaning and Reporting Requirements) Regulations (SOR/2003-79) are intended to reduce releases of tetrachloroethylene to the environment from dry cleaning facilities.

Government Publication Date: Jan 2004-Dec 2019

Commercial Fuel Oil Tanks:

Provincial CFOT

Locations of commercial underground fuel oil tanks. This is not a comprehensive or complete inventory of commercial fuel tanks in the province; this listing is a copy of records of registered commercial underground fuel oil tanks obtained under Access to Public Information.

Note that the following types of tanks do not require registration: waste oil tanks in apartments, office buildings, residences, etc.; aboveground gas or diesel tanks. Records are not verified for accuracy or completeness.

Government Publication Date: Feb 28, 2022

Chemical Manufacturers and Distributors:

Private CHEM

This database includes information from both a one time study conducted in 1992 and private source and is a listing of facilities that manufacture or distribute chemicals. The production of these chemical substances may involve one or more chemical reactions and/or chemical separation processes (i.e. fractionation, solvent extraction, crystallization, etc.).

Government Publication Date: 1999-Jan 31, 2020

<u>Chemical Register:</u> Private CHM

This database includes a listing of locations of facilities within the Province or Territory that either manufacture and/or distributes chemicals.

Government Publication Date: 1999-Sep 30, 2021

Compressed Natural Gas Stations:

Private CNC

Canada has a network of public access compressed natural gas (CNG) refuelling stations. These stations dispense natural gas in compressed form at 3,000 pounds per square inch (psi), the pressure which is allowed within the current Canadian codes and standards. The majority of natural gas refuelling is located at existing retail gasoline that have a separate refuelling island for natural gas. This list of stations is made available by the Canadian Natural Gas Vehicle Alliance.

Government Publication Date: Dec 2012 -Apr 2022

Inventory of Coal Gasification Plants and Coal Tar Sites:

Provincial

COAL

Order No: 21101500438

This inventory includes both the "Inventory of Coal Gasification Plant Waste Sites in Ontario-April 1987" and the Inventory of Industrial Sites Producing or Using Coal Tar and Related Tars in Ontario-November 1988) collected by the MOE. It identifies industrial sites that produced and continue to produce or use coal tar and other related tars. Detailed information is available and includes: facility type, size, land use, information on adjoining properties, soil condition, site operators/occupants, site description, potential environmental impacts and historic maps available. This was a one-time inventory.*

Government Publication Date: Apr 1987 and Nov 1988*

Compliance and Convictions:

Provincial CONV

This database summarizes the fines and convictions handed down by the Ontario courts beginning in 1989. Companies and individuals named here have been found guilty of environmental offenses in Ontario courts of law.

Government Publication Date: 1989-Mar 2022

Certificates of Property Use: Provincial CPU

This is a subset taken from Ontario's Environmental Registry (EBR) database. It will include all CPU's on the registry such as (EPA s. 168.6) - Certificate of Property Use.

Government Publication Date: 1994 - Apr 30, 2022

Drill Hole Database:

Provincial DRL

The Ontario Drill Hole Database contains information on more than 113,000 percussion, overburden, sonic and diamond drill holes from assessment files on record with the department of Mines and Minerals. Please note that limited data is available for southern Ontario, as it was the last area to be completed. The database was created when surveys submitted to the Ministry were converted in the Assessment File Research Image Database (AFRI) project. However, the degree of accuracy (coordinates) as to the exact location of drill holes is dependent upon the source document submitted to the MNDM. Levels of accuracy used to locate holes are: centering on the mining claim; a sketch of the mining claim; a 1:50,000 map; a detailed company map; or from submitted a "Report of Work".

Government Publication Date: 1886 - Sep 2020

Delisted Fuel Tanks:

Provincial DTNK

List of fuel storage tank sites that were once found in - and have since been removed from - the list of fuel storage tanks made available by the regulatory agency under Access to Public Information.

Government Publication Date: Feb 28, 2022

Environmental Activity and Sector Registry:

Provincial EASR

On October 31, 2011, a smarter, faster environmental approvals system came into effect in Ontario. The EASR allows businesses to register certain activities with the ministry, rather than apply for an approval. The registry is available for common systems and processes, to which preset rules of operation can be applied. The EASR is currently available for: heating systems, standby power systems and automotive refinishing. Businesses whose activities aren't subject to the EASR may apply for an ECA (Environmental Compliance Approval), Please see our ECA database.

Government Publication Date: Oct 2011- Apr 30, 2022

Environmental Registry:

Provincial EBR

The Environmental Registry lists proposals, decisions and exceptions regarding policies, Acts, instruments, or regulations that could significantly affect the environment. Through the Registry, thirteen provincial ministries notify the public of upcoming proposals and invite their comments. For example, if a local business is requesting a permit, license, or certificate of approval to release substances into the air or water; these are notified on the registry. Data includes: Approval for discharge into the natural environment other than water (i.e. Air) - EPA s. 9, Approval for sewage works - OWRA s. 53(1), and EPA s. 27 - Approval for a waste disposal site. For information regarding Permit to Take Water (PTTW), Certificate of Property Use (CPU) and (ORD) Orders please refer to those individual databases.

Government Publication Date: 1994 - Apr 30, 2022

Environmental Compliance Approval:

Provincial

FCA

On October 31, 2011, a smarter, faster environmental approvals system came into effect in Ontario. In the past, a business had to apply for multiple approvals (known as certificates of approval) for individual processes and pieces of equipment. Today, a business either registers itself, or applies for a single approval, depending on the types of activities it conducts. Businesses whose activities aren't subject to the EASR may apply for an ECA. A single ECA addresses all of a business's emissions, discharges and wastes. Separate approvals for air, noise and waste are no longer required. This database will also include Renewable Energy Approvals. For certificates of approval prior to Nov 1st, 2011, please refer to the CA database. For all Waste Disposal Sites please refer to the WDS database.

Government Publication Date: Oct 2011- Apr 30, 2022

Environmental Effects Monitoring:

Federal

EEM

The Environmental Effects Monitoring program assesses the effects of effluent from industrial or other sources on fish, fish habitat and human usage of fisheries resources. Since 1992, pulp and paper mills have been required to conduct EEM studies under the Pulp and Paper Effluent Regulations. This database provides information on the mill name, geographical location and sub-lethal toxicity data.

Government Publication Date: 1992-2007*

ERIS Historical Searches:

Private EHS

ERIS has compiled a database of all environmental risk reports completed since March 1999. Available fields for this database include: site location, date of report, type of report, and search radius. As per all other databases, the ERIS database can be referenced on both the map and "Statistical Profile" page.

Government Publication Date: 1999-Mar 31, 2022

Environmental Issues Inventory System:

Federal

EIIS

Order No: 21101500438

The Environmental Issues Inventory System was developed through the implementation of the Environmental Issues and Remediation Plan. This plan was established to determine the location and severity of contaminated sites on inhabited First Nation reserves, and where necessary, to remediate those that posed a risk to health and safety; and to prevent future environmental problems. The EIIS provides information on the reserve under investigation, inventory number, name of site, environmental issue, site action (Remediation, Site Assessment), and date investigation completed.

Government Publication Date: 1992-2001*

Emergency Management Historical Event:

Provincial

List of locations of historical occurrences of emergency events, including those assigned to the Ministry of Natural Resources by Order-In-Council (OIC) under the Emergency Management and Civil Protection Act, as well as events where MNR provided requested emergency response assistance. Many of these events will have involved community evacuations, significant structural loss, and/or involvement of MNR emergency response staff. These events fall into one of ten (10) type categories: Dam Failure; Drought / Low Water; Erosion; Flood; Forest Fire; Soil and Bedrock Instability; Petroleum Resource Center Event, EMO Requested Assistance, Continuity of Operations Event, Other Requested Assistance. EMHE record details are reproduced by ERIS under License with the Ontario Ministry of Natural Resources © Queen's Printer for Ontario, 2017.

Government Publication Date: Dec 31, 2016

Environmental Penalty Annual Report:

Provincial

EPAR

This database contains data from Ontario's annual environmental penalty report published by the Ministry of the Environment and Climate Change. These reports provide information on environmental penalties for land or water violations issued to companies in one of the nine industrial sectors covered by the Municipal Industrial Strategy for Abatement (MISA) regulations.

Government Publication Date: Jan 1, 2011 - Dec 31, 2021

List of Expired Fuels Safety Facilities:

Provincial

EXP

List of facilities and tanks for which there was once a fuel registration. This is not a comprehensive or complete inventory of expired tanks/tank facilities in the province; this listing is a copy of previously registered tanks and facilities obtained under Access to Public Information. Includes private fuel outlets, bulk plants, fuel oil tanks, gasoline stations, marinas, propane filling stations, liquid fuel tanks, piping systems, etc; includes tanks which have been removed from the ground.

Notes: registration was not required for private fuel underground/aboveground storage tanks prior to January 1990, nor for furnace oil tanks prior to May 1, 2002; registration is not required for waste oil tanks in apartments, office buildings, residences, etc., or aboveground gas or diesel tanks. Records are not verified for accuracy or completeness.

Government Publication Date: Feb 28, 2022

Federal Convictions: Federal **FCON**

Environment Canada maintains a database referred to as the "Environmental Registry" that details prosecutions under the Canadian Environmental Protection Act (CEPA) and the Fisheries Act (FA). Information is provided on the company name, location, charge date, offence and penalty.

Government Publication Date: 1988-Jun 2007*

Contaminated Sites on Federal Land:

Federal

The Federal Contaminated Sites Inventory includes information on known federal contaminated sites under the custodianship of departments, agencies and consolidated Crown corporations as well as those that are being or have been investigated to determine whether they have contamination arising from past use that could pose a risk to human health or the environment. The inventory also includes non-federal contaminated sites for which the Government of Canada has accepted some or all financial responsibility. It does not include sites where contamination has been caused by, and which are under the control of, enterprise Crown corporations, private individuals, firms or other levels of government. Includes fire training sites and sites at which Per- and Polyfluoroalkyl Substances (PFAS) are a concern.

Government Publication Date: Jun 2000-Apr 2022

Fisheries & Oceans Fuel Tanks:

Federal

FOFT

Fisheries & Oceans Canada maintains an inventory of aboveground & underground fuel storage tanks located on Fisheries & Oceans property or controlled by DFO. Our inventory provides information on the site name, location, tank owner, tank operator, facility type, storage tank location, tank contents & capacity, and date of tank installation.

Government Publication Date: 1964-Sep 2019

Federal Identification Registry for Storage Tank Systems (FIRSTS):

Federal

FRST

Order No: 21101500438

A list of federally regulated Storage tanks from the Federal Identification Registry for Storage Tank Systems (FIRSTS). FIRSTS is Environment and Climate Change Canada's database of storage tank systems subject to the Storage Tank for Petroleum Products and Allied Petroleum Products Regulations. The main objective of the Regulations is to prevent soil and groundwater contamination from storage tank systems located on federal and aboriginal lands. Storage tank systems that do not have a valid identification number displayed in a readily visible location on or near the storage tank system may be refused product delivery.

Government Publication Date: May 31, 2018

Fuel Storage Tank: Provincial **FST**

List of registered private and retail fuel storage tanks. This is not a comprehensive or complete inventory of private and retail fuel storage tanks in the province; this listing is a copy of registered private and retail fuel storage tanks, obtained under Access to Public Information. Notes: registration was not required for private fuel underground/aboveground storage tanks prior to January 1990, nor for furnace oil tanks prior to May 1, 2002; registration is not required for waste oil tanks in apartments, office buildings, residences, etc., or aboveground gas or diesel tanks. Records are

not verified for accuracy or completeness. Government Publication Date: Feb 28, 2022

Fuel Storage Tank - Historic:

Provincial FSTH

The Fuels Safety Branch of the Ontario Ministry of Consumer and Commercial Relations maintained a database of all registered private fuel storage tanks. Public records of private fuel storage tanks are only available since the registration became effective in September 1989. This information is now collected by the Technical Standards and Safety Authority.

Government Publication Date: Pre-Jan 2010*

Ontario Regulation 347 Waste Generators Summary:

Provincial

GEN

Regulation 347 of the Ontario EPA defines a waste generation site as any site, equipment and/or operation involved in the production, collection, handling and/or storage of regulated wastes. A generator of regulated waste is required to register the waste generation site and each waste produced, collected, handled, or stored at the site. This database contains the registration number, company name and address of registered generators including the types of hazardous wastes generated. It includes data on waste generating facilities such as: drycleaners, waste treatment and disposal facilities, machine shops, electric power distribution etc. This information is a summary of all years from 1986 including the most currently available data. Some records may contain, within the company name, the phrase "See & Use..." followed by a series of letters and numbers. This occurs when one company is amalgamated with or taken over by another registered company. The number listed as "See & Use", refers to the new ownership and the other identification number refers to the original ownership. This phrase serves as a link between the 2 companies until operations have been fully transferred.

Government Publication Date: 1986-Feb 28, 2022

Greenhouse Gas Emissions from Large Facilities:

Federal

GHG

List of greenhouse gas emissions from large facilities made available by Environment Canada. Greenhouse gas emissions in kilotonnes of carbon dioxide equivalents (kt CO2 eq).

Government Publication Date: 2013-Dec 2019

TSSA Historic Incidents:

Provincial HINC

List of historic incidences of spills and leaks of diesel, fuel oil, gasoline, natural gas, propane, and hydrogen recorded by the TSSA in their previous incident tracking system. The TSSA's Fuels Safety Program administers the Technical Standards & Safety Act 2000, providing fuel-related safety services associated with the safe transportation, storage, handling and use of fuels such as gasoline, diesel, propane, natural gas and hydrogen. Under this Act, the TSSA regulates fuel suppliers, storage facilities, transport trucks, pipelines, contractors and equipment or appliances that use fuels. Records are not verified for accuracy or completeness. This is not a comprehensive or complete inventory of historical fuel spills and leaks in the province. This listing is a copy of the data captured at one moment in time and is hence limited by the record date provided here.

Government Publication Date: 2006-June 2009*

Indian & Northern Affairs Fuel Tanks:

Federal

IAFT

The Department of Indian & Northern Affairs Canada (INAC) maintains an inventory of aboveground & underground fuel storage tanks located on both federal and crown land. Our inventory provides information on the reserve name, location, facility type, site/facility name, tank type, material & ID number, tank contents & capacity, and date of tank installation.

Government Publication Date: 1950-Aug 2003*

Fuel Oil Spills and Leaks:

Provincial

INC

Listing of spills and leaks of diesel, fuel oil, gasoline, natural gas, propane, and hydrogen reported to the Spills Action Centre (SAC). This is not a comprehensive or complete inventory of fuel-related leaks, spills, and incidents in the province; this listing in a copy of incidents reported to the SAC, obtained under Access to Public Information. Includes incidents from fuel-related hazards such as spills, fires, and explosions. Records are not verified for accuracy or completeness.

Government Publication Date: Feb 28, 2022

Landfill Inventory Management Ontario:

Provincial

LIMO

The Landfill Inventory Management Ontario (LIMO) database is updated every year, as the Ministry of the Environment, Conservation and Parks compiles new and updated information. Includes small and large landfills currently operating as well as those which are closed and historic. Operators of larger landfills provide landfill information for the previous operating year to the ministry for LIMO including: estimated amount of total waste received, landfill capacity, estimated total remaining landfill capacity, fill rates, engineering designs, reporting and monitoring details, size of location, service area, approved waste types, leachate of site treatment, contaminant attenuation zone and more. The small landfills include information such as site owner, site location and certificate of approval # and status.

Government Publication Date: Feb 28, 2019

Canadian Mine Locations:

Private

MINE

Order No: 21101500438

This information is collected from the Canadian & American Mines Handbook. The Mines database is a national database that provides over 290 listings on mines (listed as public companies) dealing primarily with precious metals and hard rocks. Listed are mines that are currently in operation, closed, suspended, or are still being developed (advanced projects). Their locations are provided as geographic coordinates (x, y and/or longitude, latitude). As of 2002, data pertaining to Canadian smelters and refineries has been appended to this database.

Government Publication Date: 1998-2009*

Mineral Occurrences:

Provincial MNR

In the early 70's, the Ministry of Northern Development and Mines created an inventory of approximately 19,000 mineral occurrences in Ontario, in regard to metallic and industrial minerals, as well as some information on building stones and aggregate deposits. Please note that the "Horizontal Positional Accuracy" is approximately +/- 200 m. Many reference elements for each record were derived from field sketches using pace or chain/tape measurements against claim posts or topographic features in the area. The primary limiting factor for the level of positional accuracy is the scale of the source material. The testing of horizontal accuracy of the source materials was accomplished by comparing the plan metric (X and Y) coordinates of that point with the coordinates of the same point as defined from a source of higher accuracy.

Government Publication Date: 1846-Feb 2022

National Analysis of Trends in Emergencies System (NATES):

Federal

NATE

In 1974 Environment Canada established the National Analysis of Trends in Emergencies System (NATES) database, for the voluntary reporting of significant spill incidents. The data was to be used to assist in directing the work of the emergencies program. NATES ran from 1974 to 1994. Extensive information is available within this database including company names, place where the spill occurred, date of spill, cause, reason and source of spill, damage incurred, and amount, concentration, and volume of materials released.

Government Publication Date: 1974-1994*

Non-Compliance Reports:

Provincial

NCPL

The Ministry of the Environment provides information about non-compliant discharges of contaminants to air and water that exceed legal allowable limits, from regulated industrial and municipal facilities. A reported non-compliance failure may be in regard to a Control Order, Certificate of Approval, Sectoral Regulation or specific regulation/act.

Government Publication Date: Dec 31, 2020

National Defense & Canadian Forces Fuel Tanks:

Federal

NDFT

The Department of National Defense and the Canadian Forces maintains an inventory of all aboveground & underground fuel storage tanks located on DND lands. Our inventory provides information on the base name, location, tank type & capacity, tank contents, tank class, date of tank installation, date tank last used, and status of tank as of May 2001. This database will no longer be updated due to the new National Security protocols which have prohibited any release of this database.

Government Publication Date: Up to May 2001*

National Defense & Canadian Forces Spills:

Federal

NDSP

The Department of National Defense and the Canadian Forces maintains an inventory of spills to land and water. All spill sites have been classified under the "Transportation of Dangerous Goods Act - 1992". Our inventory provides information on the facility name, location, spill ID #, spill date, type of spill, as well as the quantity of substance spilled & recovered.

Government Publication Date: Mar 1999-Apr 2018

National Defence & Canadian Forces Waste Disposal Sites:

Federal

NDWD

The Department of National Defence and the Canadian Forces maintains an inventory of waste disposal sites located on DND lands. Where available, our inventory provides information on the base name, location, type of waste received, area of site, depth of site, year site opened/closed and status.

Government Publication Date: 2001-Apr 2007*

National Energy Board Pipeline Incidents:

Federal

NEBI

Locations of pipeline incidents from 2008 to present, made available by the Canada Energy Regulator (CER) - previously the National Energy Board (NEB). Includes incidents reported under the Onshore Pipeline Regulations and the Processing Plant Regulations related to pipelines under federal jurisdiction, does not include incident data related to pipelines under provincial or territorial jurisdiction.

Government Publication Date: 2008-Jun 30, 2021

National Energy Board Wells:

Federal

NEBP

Order No: 21101500438

The NEBW database contains information on onshore & offshore oil and gas wells that are outside provincial jurisdiction(s) and are thereby regulated by the National Energy Board. Data is provided regarding the operator, well name, well ID No./UWI, status, classification, well depth, spud and release

Government Publication Date: 1920-Feb 2003*

National Environmental Emergencies System (NEES):

In 2000, the Emergencies program implemented NEES, a reporting system for spills of hazardous substances. For the most part, this system only captured data from the Atlantic Provinces, some from Quebec and Ontario and a portion from British Columbia. Data for Alberta, Saskatchewan, Manitoba and the Territories was not captured. However, NEES is also a repository for previous Environment Canada spill datasets. NEES is composed of the historic datasets or Trends historic datasets or Trends historic datasets, which dates from approximately 1974 to present. NEES Trends is a compilation of historic databases, which were merged and includes data from NATES (National Analysis of Trends in Emergencies System), ARTS (Atlantic Regional Trends System), and NEES. In 2001, the Emergencies Program determined that variations in reporting regimes and requirements between federal and provincial agencies made national spill reporting and trend analysis difficult to achieve. As a consequence, the department has focused efforts on capturing data on spills of substances which fall under its legislative authority only (CEPA and FA). As such, the NEES database will be decommissioned in December

Government Publication Date: 1974-2003*

National PCB Inventory: Federal **NPCB**

Environment Canada's National PCB inventory includes information on in-use PCB containing equipment in Canada including federal, provincial and private facilities. Federal out-of-service PCB containing equipment and PCB waste owned by the federal government or by federally regulated industries such as airlines, railway companies, broadcasting companies, telephone and telecommunications companies, pipeline companies, etc. are also listed. Although it is not Environment Canada's mandate to collect data on non-federal PCB waste, the National PCB inventory includes some information on provincial and private PCB waste and storage sites. Some addresses provided may be Head Office addresses and are not necessarily the location of where the waste is being used or stored.

Government Publication Date: 1988-2008*

National Pollutant Release Inventory:

Federal **NPRI**

Federal

Environment Canada has defined the National Pollutant Release Inventory ("NPRI") as a federal government initiative designed to collect comprehensive national data regarding releases to air, water, or land, and waste transfers for recycling for more than 300 listed substances.

Government Publication Date: 1993-May 2017

Private Oil and Gas Wells: **OGWF**

The Nickle's Energy Group (publisher of the Daily Oil Bulletin) collects information on drilling activity including operator and well statistics. The well information database includes name, location, class, status and depth. The main Nickle's database is updated on a daily basis, however, this database is updated on a monthly basis. More information is available at www.nickles.com.

Government Publication Date: 1988-Feb 28, 2022

Ontario Oil and Gas Wells: Provincial OOGW

In 1998, the MNR handed over to the Ontario Oil, Gas and Salt Resources Corporation, the responsibility of maintaining a database of oil and gas wells drilled in Ontario. The OGSR Library has over 20,000+ wells in their database. Information available for all wells in the ERIS database include well owner/operator, location, permit issue date, and well cap date, license No., status, depth and the primary target (rock unit) of the well being drilled. All geology/stratigraphy table information, plus all water table information is also provide for each well record.

Government Publication Date: 1800-Jan 2021

Inventory of PCB Storage Sites:

Provincial

OPCB

The Ontario Ministry of Environment, Waste Management Branch, maintains an inventory of PCB storage sites within the province. Ontario Regulation 11/82 (Waste Management - PCB) and Regulation 347 (Generator Waste Management) under the Ontario EPA requires the registration of inactive PCB storage equipment and/or disposal sites of PCB waste with the Ontario Ministry of Environment. This database contains information on: 1) waste quantities; 2) major and minor sites storing liquid or solid waste; and 3) a waste storage inventory.

Government Publication Date: 1987-Oct 2004; 2012-Dec 2013

Orders: Provincial ORD

This is a subset taken from Ontario's Environmental Registry (EBR) database. It will include all Orders on the registry such as (EPA s. 17) - Order for remedial work, (EPA s. 18) - Order for preventative measures, (EPA s. 43) - Order for removal of waste and restoration of site, (EPA s. 44) - Order for conformity with Act for waste disposal sites, (EPA s. 136) - Order for performance of environmental measures.

Government Publication Date: 1994 - Apr 30, 2022

Canadian Pulp and Paper: Private PAP

This information is part of the Pulp and Paper Canada Directory. The Directory provides a comprehensive listing of the locations of pulp and paper mills and the products that they produce.

Government Publication Date: 1999, 2002, 2004, 2005, 2009-2014

Parks Canada Fuel Storage Tanks:

Federal

PCFT

Order No: 21101500438

Canadian Heritage maintains an inventory of known fuel storage tanks operated by Parks Canada, in both National Parks and at National Historic Sites. The database details information on site name, location, tank install/removal date, capacity, fuel type, facility type, tank design and owner/operator.

Government Publication Date: 1920-Jan 2005

Pesticide Register:

Provincial PES

The Ontario Ministry of the Environment and Climate Change maintains a database of licensed operators and vendors of registered pesticides.

Government Publication Date: Oct 2011- Apr 30, 2022

Provincial PINC Provincial PINC

List of pipeline incidents (strikes, leaks, spills). This is not a comprehensive or complete inventory of pipeline incidents in the province; this listing in an historical copy of records previously obtained under Access to Public Information. Records are not verified for accuracy or completeness.

Government Publication Date: Feb 28, 2021

Private and Retail Fuel Storage Tanks:

Provincial

PRT

The Fuels Safety Branch of the Ontario Ministry of Consumer and Commercial Relations maintained a database of all registered private fuel storage tanks and licensed retail fuel outlets. This database includes an inventory of locations that have gasoline, oil, waste oil, natural gas and/or propane storage tanks on their property. The MCCR no longer collects this information. This information is now collected by the Technical Standards and Safety Authority (TSSA).

Government Publication Date: 1989-1996*

Permit to Take Water:

Provincial PTTW

This is a subset taken from Ontario's Environmental Registry (EBR) database. It will include all PTTW's on the registry such as OWRA s. 34 - Permit to take water.

Government Publication Date: 1994 - Apr 30, 2022

Ontario Regulation 347 Waste Receivers Summary:

Provincial REC

Part V of the Ontario Environmental Protection Act ("EPA") regulates the disposal of regulated waste through an operating waste management system or a waste disposal site operated or used pursuant to the terms and conditions of a Certificate of Approval or a Provisional Certificate of Approval. Regulation 347 of the Ontario EPA defines a waste receiving site as any site or facility to which waste is transferred by a waste carrier. A receiver of regulated waste is required to register the waste receiving facility. This database represents registered receivers of regulated wastes, identified by registration number, company name and address, and includes receivers of waste such as: landfills, incinerators, transfer stations, PCB storage sites, sludge farms and water pollution control plants. This information is a summary of all years from 1986 including the most currently available data.

Government Publication Date: 1986-1990, 1992-2019

Record of Site Condition:

Provincial RSC

The Record of Site Condition (RSC) is part of the Ministry of the Environment's Brownfields Environmental Site Registry. Protection from environmental cleanup orders for property owners is contingent upon documentation known as a record of site condition (RSC) being filed in the Environmental Site Registry. In order to file an RSC, the property must have been properly assessed and shown to meet the soil, sediment and groundwater standards appropriate for the use (such as residential) proposed to take place on the property. The Record of Site Condition Regulation (O. Reg. 153/04) details requirements related to site assessment and clean up.

RSCs filed after July 1, 2011 will also be included as part of the new (O.Reg. 511/09).

Government Publication Date: 1997-Sept 2001, Oct 2004-Apr 2022

Retail Fuel Storage Tanks:

Private RST

This database includes an inventory of retail fuel outlet locations (including marinas) that have on their property gasoline, oil, waste oil, natural gas and / or propane storage tanks.

Government Publication Date: 1999-Sep 30, 2021

Scott's Manufacturing Directory:

Private

SCT

Order No: 21101500438

Scott's Directories is a data bank containing information on over 200,000 manufacturers across Canada. Even though Scott's listings are voluntary, it is the most comprehensive database of Canadian manufacturers available. Information concerning a company's address, plant size, and main products are included in this database.

Government Publication Date: 1992-Mar 2011*

Ontario Spills:

Provincial SPL

List of spills and incidents made available the Ministry of the Environment, Conservation and Parks. This database identifies information such as location (approximate), type and quantity of contaminant, date of spill, environmental impact, cause, nature of impact, etc. Information from 1988-2002 was part of the ORIS (Occurrence Reporting Information System). The SAC (Spills Action Centre) handles all spills reported in Ontario. Regulations for spills in Ontario are part of the MOE's Environmental Protection Act, Part X. The Ministry of the Environment, Conservation and Parks cites the coronavirus pandemic as an explanation for delays in releasing data pursuant to requests.

Government Publication Date: 1988-Sep 2020; Dec 2020-Mar 2021

Wastewater Discharger Registration Database:

Information under this heading is combination of the following 2 programs. The Municipal/Industrial Strategy for Abatement (MISA) division of the Ontario Ministry of Environment maintained a database of all direct dischargers of toxic pollutants within nine sectors including: Electric Power Generation; Mining; Petroleum Refining; Organic Chemicals; Inorganic Chemicals; Pulp & Paper; Metal Casting; Iron & Steel; and Quarries. All sampling information is now collected and stored within the Sample Result Data Store (SRDS).

Government Publication Date: 1990-Dec 31, 2019

Anderson's Storage Tanks:

Private TANK

The information provided in this database was collected by examining various historical documents, which identified the location of former storage tanks, containing substances such as fuel, water, gas, oil, and other various types of miscellaneous products. Information is available in regard to business operating at tank site, tank location, permit year, permit & installation type, no. of tanks installed & configuration and tank capacity. Data contained within this database pertains only to the city of Toronto and is not warranted to be complete, exhaustive or authoritative. The information was collected for research purposes only.

Government Publication Date: 1915-1953*

Transport Canada Fuel Storage Tanks:

Federal TCFT

Provincial

List of fuel storage tanks currently or previously owned or operated by Transport Canada. This inventory also includes tanks on The Pickering Lands, which refers to 7,530 hectares (18,600 acres) of land in Pickering, Markham, and Uxbridge owned by the Government of Canada since 1972; properties on this land has been leased by the government since 1975, and falls under the Site Management Policy of Transport Canada, but is administered by Public Works and Government Services Canada. This inventory provides information on the site name, location, tank age, capacity and fuel type.

Government Publication Date: 1970 - Dec 2020

Variances for Abandonment of Underground Storage Tanks:

Provincial VAR

Listing of variances granted for storage tank abandonment. This is not a comprehensive or complete inventory of tank abandonment variances in the province; this listing is a copy of tank abandonment variance records previously obtained under Access to Public Information. In Ontario, registered underground storage tanks must be removed within two years of disuse; if removal of a tank is not feasible, an application may be sought for a variance

Records are not verified for accuracy or completeness.

Government Publication Date: Feb 28, 2022

from this code requirement.

Waste Disposal Sites - MOE CA Inventory:

Provincial WDS

The Ontario Ministry of Environment, Waste Management Branch, maintains an inventory of known open (active or inactive) and closed disposal sites in the Province of Ontario. Active sites maintain a Certificate of Approval, are approved to receive and are receiving waste. Inactive sites maintain Certificate(s) of Approval but are not receiving waste. Closed sites are not receiving waste. The data contained within this database was compiled from the MOE's Certificate of Approval database. Locations of these sites may be cross-referenced to the Anderson database described under ERIS's Private Source Database section, by the CA number. All new Environmental Compliance Approvals handed out after Oct 31, 2011 for Waste Disposal Sites will still be found in this database.

Government Publication Date: Oct 2011- Apr 30, 2022

Waste Disposal Sites - MOE 1991 Historical Approval Inventory:

Provincial WDSH

In June 1991, the Ontario Ministry of Environment, Waste Management Branch, published the "June 1991 Waste Disposal Site Inventory", of all known active and closed waste disposal sites as of October 30st, 1990. For each "active" site as of October 31st 1990, information is provided on site location, site/CA number, waste type, site status and site classification. For each "closed" site as of October 31st 1990, information is provided on site location, site/CA number, closure date and site classification. Locations of these sites may be cross-referenced to the Anderson database described under ERIS's Private Source Database section, by the CA number.

Government Publication Date: Up to Oct 1990*

Water Well Information System:

Provincial

WWIS

Order No: 21101500438

This database describes locations and characteristics of water wells found within Ontario in accordance with Regulation 903. It includes such information as coordinates, construction date, well depth, primary and secondary use, pump rate, static water level, well status, etc. Also included are detailed stratigraphy information, approximate depth to bedrock and the approximate depth to the water table.

Government Publication Date: Sep 30, 2021

Definitions

<u>Database Descriptions:</u> This section provides a detailed explanation for each database including: source, information available, time coverage, and acronyms used. They are listed in alphabetic order.

<u>Detail Report</u>: This is the section of the report which provides the most detail for each individual record. Records are summarized by location, starting with the project property followed by records in closest proximity.

<u>Distance:</u> The distance value is the distance between plotted points, not necessarily the distance between the sites' boundaries. All values are an approximation.

<u>Direction</u>: The direction value is the compass direction of the site in respect to the project property and/or center point of the report.

Elevation: The elevation value is taken from the location at which the records for the site address have been plotted. All values are an approximation. Source: Google Elevation API.

Executive Summary: This portion of the report is divided into 3 sections:

'Report Summary'- Displays a chart indicating how many records fall on the project property and, within the report search radii.

'Site Report Summary'-Project Property'- This section lists all the records which fall on the project property. For more details, see the 'Detail Report' section.

'Site Report Summary-Surrounding Properties'- This section summarizes all records on adjacent properties, listing them in order of proximity from the project property. For more details, see the 'Detail Report' section.

<u>Map Key:</u> The map key number is assigned according to closest proximity from the project property. Map Key numbers always start at #1. The project property will always have a map key of '1' if records are available. If there is a number in brackets beside the main number, this will indicate the number of records on that specific property. If there is no number in brackets, there is only one record for that property.

The symbol and colour used indicates 'elevation': the red inverted triangle will dictate 'ERIS Sites with Lower Elevation', the yellow triangle will dictate 'ERIS Sites with Higher Elevation' and the orange square will dictate 'ERIS Sites with Same Elevation.'

<u>Unplottables:</u> These are records that could not be mapped due to various reasons, including limited geographic information. These records may or may not be in your study area, and are included as reference.